







## Study of

## "Demographic, Social and Economic Conditions Of Marshlands in South of Iraq"

# In Conformity with morandum of Understanding UNOPS Project No. # 51119

# Between University of Thi-Qar & UNEP

20 September 2007 Iraq

### **Final Report**

Demographic Socio-Economic Study of the Iraqi marshlands- Southern Governorates (Basrah, Thi-Qar, and Missan)

# بسم الله الرحمن الرحيم

لمناسبة انتهاء اعمال مشروع "دعم الادارة البيئية للأهوار العراقية" والمنفذ من قبل برنامج الامم المتحدة للبيئة بالتعاون مع وزارات البيئة والموارد المائية والبلديات والاشغال العامة ومجالس المحافظات في البصرة وميسان وذي قار والمجتمعات المحلية في المحافظات.

يسرنى ان اضع بين أيدي القارىء الكريم هذا التقرير للافادة منه

واشكر وزارة البيئة لتحملها تكاليف طباعة هذا التقارير

د. علي اللامي مستشار وزارة البيئة المنسق الوطني للمشروع آذار 2011



#### **Acknowledgment**

Marshes Research Center in Thi-Qar University Offers all thanks and gratitude to all who participated in the implementation of this study (individuals & institutions) particularly:

- 1. UNEP-DTIE-IETC for providing this great opportunity. It is their trust in the center and the University that has led them to contract us. Their supervision and assistance during the work Were also indispensable.
- 2. Consultant of the study in Ministry of Municipalities and Public Works.
- 3. UNEP National Coordinator in Iraq.
- 4. Basrah Governorate.
- 5. Missan Governorate.
- 6. Basrah Governorate.
- 7. Basrah City Council.
- 8. Missan City Council.
- 9. Thi- Qar City Council.
- 10. The city councils in the administrative units in which the study has been implemented: Al-Chibayish, Al-Fihood, Al-Hammar, Al-Meimuna, Al-Salam, Al-Majer, Al-Adeel, Al-Kheir, Qalat Salih, Al-Uzeir, Al-Qurna, Al-Thagear, Al-Medeana, Al-Haweer, Talha, Al-Deer and Al-Hartha.
- **11.** Local authorities in the administrative units of the study.
- 12. Marshes Restoration Center in Ministry of Water sources.
- **13**. All the kind persons who participated to facilitate the field survey such as social faces, Sheiks (social heads of villages' society), guides, guards and all whom we contact.

#### **The Study Team**

President of Thi-Qar University Dr. Ali Ismail General Supervision:

Manager of Marshes Research Dr. Talib E. Hussein Projects Manager :

Center / Thi-Qar University.

Socio-anthropological Researcher / Mohammed H. Ibrahim Executive Manager :

Marshes Research Center / Thi-Qar

University

Ministry of Municipalities and Public Dr. Ali Nouri Consultant :

Works

Head of team. Mohammed H. Ibrahim Field Survey Team

Head of Soil &Water Dept. Keisar Ibraham Hammad

Head of Enviroment & pollution Dept. Mueid Shaker Ali Researcher asst. Hakim Jawad Educationalist supervisor Raheem Ejeimi Researcher asst Sadik Jaffer

**Data Collection & Classification Team**: Mohammed H. Ibrahim

Hakim Jawad Ali Kamil Mohammad

Ismail

Correspondence & Report Writing: Mohammed H. Ibrahim

Dr. Talib E. Hussein

**Demographic & Socio-economic Data Analysis**: Mohammed H. Ibraheim

**Translation** : Ali A. Al-Rudha Dept. of English / College of

Education / Thi-Qar University

GIS Mapping : Tariq Jawad College of Engineering / University of

Baghdad

Internet : Wigdan Rasheed Marshes Research Center staff member

**Type-Writing** : Ali A. Al-Rudha

Hakim Jawad Ali Kamil

The coordination of the MOU and advice on the survey activities were provided by UNEP International Environmental Technology Center (IETC).

Dr. Chizuru Aoki, Iraqi Marshlands Project Coordinator

Dr. Sivapragasam Kugaprasatham, Project Officer

Dr. Ali Al-Lami, National Coordinator of Iraqi Marshalnds Project

# List of Contents

|   | Contents  |         |  |  |  |  |  |
|---|---|---------|--|--|--|--|--|
| Demographic, Social and Economic Conditions of Marshlands in South of |   |         |  |  |  |  |  |
|   | Iraq  |         |  |  |  |  |  |
| 1   | Introduction  | 5       |  |  |  |  |  |
| 2   | Objectives  | 5       |  |  |  |  |  |
| 3   | Areas of study  | 5       |  |  |  |  |  |
| 4   | Methodology   | 6-7     |  |  |  |  |  |
| 5   | Detailed schedules  | 8       |  |  |  |  |  |
| 6   | Preparatory works   | 9       |  |  |  |  |  |
| 7   | Important notes   | 10      |  |  |  |  |  |
| 8   | Terminology   | 11      |  |  |  |  |  |
| 9   | Obstacles   | 12      |  |  |  |  |  |
| 10  | Resultes & Discussion   | 13-61   |  |  |  |  |  |
| 11  | Data analysis   | 62-70   |  |  |  |  |  |
| 12  | Suggestion & Recommendation                                       | 71-72   |  |  |  |  |  |
|   | Annexes   |         |  |  |  |  |  |
| Annex (1)   | Tables & Figures of Thi-Qar, Missan & Basrah.                     | 73-222  |  |  |  |  |  |
| Annex (2)   | . Pictures of the surveyed marshland villages maps                | 223-225 |  |  |  |  |  |
| Annex (3)   | Basic Demographic and Socio-Economic Survey in the                | 226-231 |  |  |  |  |  |
|   | Marshlands Survey form Some.                                      | 220-231 |  |  |  |  |  |
| Annex (4)   | Copies of "task facilitation" for survey groups (in Arabic).      | 232-233 |  |  |  |  |  |
| Annex (5)   | Some photoes for data collection & Documentation in marshes area. | 234-240 |  |  |  |  |  |

#### 1. Introduction

Marshland social environment in the southern Iraq has always been described as a closed environment away from the anthropological and social studies for decades of time. This has led to a real tragedy in this environment and to increasing sufferings of all the generations from poverty, disease, illiteracy and accordingly social backwardness.

After 2003 political change the fact remains as it had always been in spite of the (random and very humble ) so-called achievements under the cover of "restoring " and "refreshing" the marshlands .This project would hopefully be a step in the right way . It will provide detailed accurate and scientific results for the area away from the doubts found with the various concepts and data collected for the same area during the past four years.

#### 2. Objectives

The objectives of the study can be summarized as follows:

- 2.1 To conduct field surveys within designated areas inside the Marshlands on demographic and Socio-economic data.
- 2.2 To perform analysis of data collected from field surveys and present data in user friendly manner in order to upload onto the Marshlands Information Network to share data.
- 2.3 To utilize survey as pilot studies to establish a system to preserve, document, and comprehensively modernize a full database that will enable and facilitate the process of socio-economic development in the Marshlands region.
- 2.4 To draw map for the surveyed marshes using GIS Software Mapping depending on the demographic groupings as related to the geographical locations from marshes and compared to the current flooding map of ministry of water resources.
- 2.5 To specify the shortcomings in the infrastructures and the public facilities which are in use now within the area, the needs?

#### 3. Areas of Study

Marshlands in three Iraqi southern governorates (Basrah, Thi-Qar and Missan) are Covered in this study including the districts and the sub-districts officially and geographically followed to these governorates. These can be indicated as:

- 3.1 Thi-Qar Governorate including:
  - **A**. Al-Fihood **B**.
  - Al-Hammar C.
  - Al-Chibayish
- 3.2 Basrah Governorate including:
  - A. Al-Medeana
  - B. Al-Haweer
  - C. Al-Qurna
  - D. Talha
  - E. Al-Thagear
  - F. Al-Deer
  - G. AL-Hartha (Germate Ali)
- 3.3Missan Governorate including
  - A. Oal'at Al- Salih
  - B. Al-Uzair
  - C. Al-Majar
  - **D**. Al-Adeel
  - E. Al-Khair
  - F .Al-Meimuna
  - **G**. Al-Salam

#### 4. Methodology:-

This can be indicated through:

- 4.1 Performing all the steps of the study in a smooth logical way.
- 4.2 Distributing the works and the activities of the study to the groups of the team who have been trained to such activities. These groups are:
  - **A.** Field survey group.
  - **B.** Data collection and classification group.
  - **C.** Analysis group.
- 4.3 Limiting the villages of the marshes covered in the study according to comprehensive and logical justifications such as:
  - **A.** the official administrative distribution (governorate, district, sub-district)
  - **B.** distance from the marshes (Deep, Boarder, Outskirts)
- 4.4 Sample Size Determination:

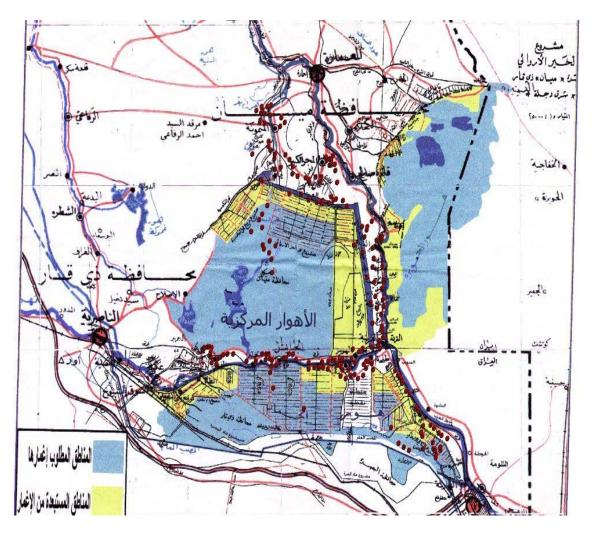
For this purpose the following steps are followed:

- **A.** In coordination with the local administrative governments in the districts and subdistricts a primary specification for the necessary information about the marshland villages that should be covered with the survey is conducted.
- **B**. Visit and locate each village by GPS (Global Positioning System)
- **C.** Fill in the information for each village in the form of questionnaire for each village. This form has been prepared and revised to include 48 main items. Its final form has also been approved by MMPW.
- **D**. Access each village to make direct field observations.
- **E**. A meeting is held in each village with some of the inhabitants (not less than 20 persons). The questions in the questionnaire form are asked using the local dialect required to obtain maximum understandability on the part of the inhabitants. The answers are then documented on the form.
- **F**. In the field of anthropological, social, demographical and economical studies and when adopting questionnaire forms as a scientific research method it usually happens that interviews take place. The inhabitants select 3-5 persons as representatives for the village. They are mostly the noblemen, tribal sheikhs, mayors and chiefs of the administrative units in every area. Their names are mentioned in the end of the questionnaire form.
- **G**. Interview and direct observation are always performed in an accurate and sound method.
- **H.** To check and confirm the data gathered, the team returns to meet again the local governments, city councils and all official and public offices concerned.

#### 4.5 Procedure of producing Maps:

- **A**. The field team used GPS to get marshland villages locations, geographical coordinates used in the maps because of its simplicity and reliability. Each village has two numbers represent the intersection between longitude and latitude.
- **B**. The field team had making cooperation with the governorates directories in three provinces (Missan, Basrah and Al-Nassryia) to limit the important marshland villages.
- C. The scanned maps were prepared by using programs such as ERDAS and Arc GIS before using there in Arcview GIS program, the maps represent the present condition of marshland in Iraq.
- **D** .High accurate maps are used to get good results.
- **E**. The villages' information is tabulated as word and Excel files because of this program allow updating the information of marshland villages.

- **F.** By using Arc View program all villages are scattered on the map with there information, every village take circular point shape with distinguish colour and by clicking on one of these points the information will appear immediately.
- **G.** From above many maps are produced such as maps of marshland villages in Al-Nassryia, Missan and Basrah provinces, these maps are expected to be helpful in the developing of infrastructure of marshlands.



#### 5. <u>Detailed Schedules</u>

Table (2) Schedule of socio-economic survey:

| Governorate | District        | Sub – district            | Date                           |
|-------------|-----------------|---------------------------|--------------------------------|
|             | Al – Chibayish  | Al – Fihood               | 9 – 11 June                    |
| Thi-Qar     | AI – Cimbayisii | Al – Hammar               | 12 – 14 June                   |
|             |                 | Al – Chibayish            | 15 – 19 June                   |
|             | Al – Medeana    | Al –haweer                | 21 – 32 June                   |
|             |                 | Al – Medeana              | 24 – 26 June                   |
|             |                 | Al – Thagear              | 27 – 29 June                   |
| Basrah      | Al Owns         | Talha                     | 30 June – 2 July               |
| Dastan      | Al – Qurna      | Al – Qurna                | 3 – 5 July                     |
|             |                 | Al – Deer                 | 6 – 8 July                     |
|             | Basrah          | Al – Hartha (Germate Ali) | 9 – 16 July                    |
|             |                 |                           |                                |
|             | Al – Meimuna    | Al – Salam                | 17 – 19 July                   |
|             | Ai – Meiliulia  | Al – Meimuna              | 20 – 22 July                   |
|             |                 | Al - Majar                | 23 – 25 July                   |
| Missan      | Al – Majar      | Al – Adeel                | 26 – 28 July                   |
|             |                 | Al – Kheir                | 29 July – 1 <sup>st</sup> Aug. |
|             | Qal'at Al-      | Al- Uzeir                 | 2 – 9 Aug.                     |
|             | Salih           |                           |                                |

This table clearly shows the timings of the work. We also indicate there two notes as follows:

- 1- Data input and reports are done during the same periods.
- 2- Statistics, analysis for the final report started after finish survey & data collection processes.

#### 6. Preparatory Works:

Before starting the work a lot of preparations had been made such as:

- 6.1 Studying the draft of the project and preparing in detail to limit the project nature, targets, mechanism for implementation, and the budget required.
- 6.2 Following the recommendations of the meeting held in the Ministry of Municipalities and Public Works (MMPW) on 15.3.2007 including the work plan, task distribution, and the final adjustments of the form.
- 6.3 preparing the questionnaire form for the study after the adjustments discussed thoroughly with MMPW Approved survey form is annexed to this report (Annex 3)
- 6.4 A meeting was held for the head and members of the team in charge of this study to distribute tasks according to experiences and qualifications. Training was also made to show how to fill in the form and to deal with the different ways of data classification.
- 6.5 cooperating with the local authorities and the local leaders in the marshlands areas covered by the study through :
  - i. Preparing official written letters from the university to the local authorities and the official departments concerned in the three governorates (Thi-Qar, Basrah & Maisan). Copies of these letters are attached.
  - ii. Meeting the local leaders and the social faces in the areas covered with the survey to gain their full cooperation.

#### 7. Important Notes

It is necessary to refer to the following important notes in order to obtain an objective and clear idea for the results which hence will be read clearly and transparently:

7.1 This study includes the areas which are exactly specified by UNEP as referred to in the MOU (see page 13, Annex 2); these areas form two geographical axes: the first in Thi-Qar governorate starts from Al-Chibayish and ends in Al-Haweer sub-district, in Basrah Governorate starts in the intersection of Al-Eez River with the Euphrates; this axis is vertical with the second one which starts from the two rivers (Al-Meshab & Al-Salal) in Al-Hartha in Basrah Governorate; it goes along the right bank of Shat Al-Arab and the right side of the high way of Baghdad-Basrah heading to the west and the western north taking always the right side of Tigress. After the intersection in Al-Haweer sub-district the second axis continues close to Al—Eez River but ends in Al-Meimuna.

This geographical fact leads us to another very important fact that should be taken into consideration in relation to the results of the study. This fact shows that the study does not cover the marshes that are situated in the following

Geographical locations:

- **A.** The right bank of Euphrates starting in Al-Fathelia sub-district ending in Al-Tar sub-district passing through Karmat beni Seid and Al-Ekaika sub-districts in Thi-Qar Goverorate.
- **B.** The east of Al-Eslah sub-district in Thi-Qar Governorate.
- **C.** The east of Tigress in Missan Governorate including Al-Kahla, Beni-Hashim (Al-Rafiie), Al-Musharah, Kalat-Salih in addition to the east side of Al-Uzeir sub-district.
- **D.** The east of Tigress in Basrah Governorate particularly surrounding Al-Suwaib River in Al-Theger sub-district.
- 7.2 This does not mean in any way that the above-mentioned areas are true marshes (or marshes in the real sense) before drying, but they resemble the other areas taken in the study. It is possible to differentiate the areas fully covered with water from those neglected in this study as follows:
  - **A.** The area between the two dams that were constructed in 1993 in Suq Al-Shieuq district: the first starts in Suq Al-Shieuq Railway Station and ends in Al-Sheweria area. The second is to the east of the first in an axis 25 30 km and Starts in Al-Kamisia area along the west of the river (Al-Musab Al-Am) ending In Magid Bridge. This area is branches into the well-known areas of Al-Kamisia and Al-Kurmashia.
  - **B.** Parts of Al-Tar and Al-Ukaika sub-districts in Suq Al-Shieuq district. Also Abu-Zaraq marsh in Al-Eslah sub-district and all the other areas in Thi-Qar Governorate.
  - C. Small parts from the shallow waters or marshes in Al-Kahla, Beni-Hashim, El-Musharah and Qalat Salih. The most important area in these areas is Um Nea'age Lake. All these areas are situated in the west bank of Tigress in Missan Governorate.
- **D.** In Basrah Governorate we can refer to some shallow waters around al-Suwaib River in Al-Theger sub-district in Al-Qurna district.
- 7.3 In the light of 1 and 2 above we can feel a great negligence to a large area in Thi-Qar Governorate in which no area is covered but only Al-Chibayish. This also clarifies the difference in numbers and data between the three governorates as in Missan three districts are covered including (81) villages distributed in (6) administrative units, whereas in Basrah Governorate three districts are covered including (80) villages distributed in (7) administrative units.

#### 8. Terminology

- **8.1 Deep Villages**: Those villages surrounded by marshes from all sides. The marsh water covers the lands surrounding them permanently.
- **8.2 Borders villages**: Villages that are situated close to the marshes surrounded from one side or more by marsh water to form a shore with the marsh itself.
- **8.3** Outskirts: villages that are situated out of the administrative borders of the units (district centrals and sub-districts). These are classified as marshland villages but they do are not close to the marshes. The maximum distance between such villages and a marsh is 3-25 km.
- **8.4 Displaced people**: the population who were forced to change their residences in the marshes because of the brute previous regime policies as the drying of marshes in 19993 and the military operations in the area or prosecution.
- **8.5 Returnees**: the population who were forced to change their residence after 1993 but came back again later up to 2006.
- **8.6 1993**: is the year in which approximately all the marshes were dried after the Iraqi government had achieved all the projects started in the mid of 1992 aiming at a complete drying of the marshes in the south to force the population leave them .Consequently; entire villages were forced to leave away and depart particularly in the deep villages.
- **8.7 Al-Wafideen**: the population who reside now in the villages which have been surveyed in this study but they are not the original inhabitants of these villages .they come to be guests to other villages other than their own after they returned to the marshes. Their original villages are impossible to reside in and life in these villages is also impossible.
- **8.8 Al-Sireefa**: a housing unit built of reeds of a wide 2.5-3 m and a length 3.5-5 m and a hight of 3.5 m to be 2 in the sides. It does not contain windows. This unit of living is still very common in the marsh areas due to the low cost of their building materials and feasibility of building.
- **8.9 Al-Kugh**: A housing unit which is similar to Al-Sireefa to a large extent but its sides are built of clay and covered with reeds. The dimensions are the same of Al-Sireefa. It contains small windows in the sides.
- **8.10 Al-Mutheef**: is the place were guests are usually received and housed. In the marshland villages' people pay special consideration to Al-Mutheef as a symbol of pride to the family and the tribe. It is usually built of reeds taking an arc form with an area of 60-120 sm .But most of the people in the borders and outskirts villages use bricks and concrete as building materials of Al-Mutheef in the present time.
- **8.11 Al-Eiz River**: is a river which came to existence in the mid of last decade of 20<sup>th</sup> century to achieve the aim of drying the marshes situated in the right side of Tigress in both governorates Missan and Basrah. This river starts from Al-Salam sub-district then Al-Meimuna district in Missan, then goes east in the areas of Al-majer, Al-Kheir, Al-Adeel, then it changes its direction south to go straight crossing the areas within Al-Uzeir sub-district in Qalat Salih district in Missan, and the two sub-districts of Al-Thagear and Al-Haweer in Basrah.

#### 9. Obstacles

The study faced a lot of difficulties and obstacles that can be summarized as follows:

- 9.1 The field survey has been implemented in an exceptional and complicated logistic circumstances due to the difficult security situation, problems of transportation, and long distances between the villages, in addition to the high temperature.
- 9.2 Data collection and classification and the following processes of statistics, interpretation and analysis were conducted in a very difficult circumstances such as no electricity, high temperature which is usually (45) to (56) C; therefore small generators were used during all the days of the study staring in  $25^{th}$  May to the last day with no weekends. The difficult security situation often forces us to stay home and stop field work.
- 9.3 Mapping and specifying GPS villages' locations processes are all done in Baghdad. The matter that is also full of logistic problems.

## 10. Resultes & Discussion:-

## **10-4. <u>Resultes</u>**

### 10-4. a -<u>Tables</u>

| Table No. | Content   |
|-----------|---|
| 4 -1      | No. of the surveyed marshland villages in the three Governorates.   |
| 4 -2      | No. of the surveyed marshland villages in districts in the three Governorates.  |
| 4 -3      | No. of the surveyed marshland villages according to the administrative units in district centrals and sub- districts  |
| 4 -4      | Distribution of the surveyed marshland villages by their location in the three governorates.  |
| 4 -5      | Category of marshland villages in the three governorates.   |
| 4 -6      | No. and percentage of the surveyed marshland villages according to their existence before the drying year (1993).   |
| 4 -7      | No. and percentage of the main landmarks in the surveyed marshland villages of the three governorates   |
| 4 -8      | Rephrase impacts on the villages in the three governorates.   |
| 4 -9      | Some important facts concerning marshland population.   |
| 4 -10     | No. and percentage of marshland population to the total population of the surveyed administrative units in the three governorates   |
| 4 -11     | No. and percentage of marshland population to the total population of each unit in the surveyed administrative units in the three governorates.   |
| 4 -12     | No. and percentage of reed houses and No. of families with their average in each house in the surveyed marshland villages in the three governorates   |
| 4 -13     | Percentage of marshland population according to their livelihood activities in surveyed villages in the three governorates.   |
| 4 -14     | Annual Agriculture production in (Ton/year) in the surveyed marshland villages of the three governorates.   |
| 4 -15     | Total number of livestock reared in the surveyed marshland villages in the three governorates   |
| 4 -16     | No. of the surveyed marshland villages according to the use of drinking water source and the percentage of each source from total No. of sources in the three governorates                    |
| 4 -17     | No. of the surveyed marshland villages according to the use of agricultural & washing water source and the percentage of each source to the total number of sources in the three governorates |
| 4 -18     | No. of the surveyed marshland villages according to the use of sanitation method and the percentage of each method from the total methods in the three governorates                           |
| 4 -19     | Different facts about primary schools in the surveyed marshland villages in the three governorates  |
| 4 -20     | No. of the surveyed marshland villages in the three governorates  |

| according to the main primary schools problems facing their population & Percentage of each problem to the total No. of problems   |       |
|--|-------|
| Important facts about the primary schools in the surveyed marshland villages in the three governorates.  | 4 -21 |
| No. of primary schools in the surveyed marshland villages in the three governorates according to their current status and the kind of the materials used in their buildings. | 4 -22 |
| No. & Percentage the surveyed marshland villages according to the availability of electricity sources in the three Governorates.   | 4-23  |
| No. & Percentage of the surveyed marshland villages according to the availability of health centers.   | 4 -24 |
| Important facts about the health centers and hospitals in the surveyed marshland area in the three governorates  | 4 -25 |
| No. &Percentage of the surveyed marshland villages according to health centers' problems (from inhabitants' point of view)   | 4 -26 |

Table (4-1) No. of the surveyed marshland villages in the three Governorates.

| Governorte      | Thi-Qar | Missan | Basrah |
|-----------------|---------|--------|--------|
| No. of villages | 38      | 81     | 80     |

Table (4-2) No. of the surveyed marshland villages in districts in the three Governorates.

| Governorate        | Thi- Qar  | Missan  |          |             |          | Basrah  |        |
|--------------------|-----------|---------|----------|-------------|----------|---------|--------|
| Name of            | Chibayish | Meimuna | AL Majar | Qalat salih | AL Qurna | Medeana | Basrah |
| district           |           |         |          |             |          |         |        |
| No. of<br>villages | 38        | 37      | 32       | 12          | 34       | 31      | 15     |

Table (4 - 3) No. of the surveyed marshland villages according to the administrative units in district centrals and sub- districts

| Gov.                   | Th          | i- Qaı    | r         | Missan     |          |          |          |         |          | Basra    | ıh        |            |           |       |         |           |
|------------------------|-------------|-----------|-----------|------------|----------|----------|----------|---------|----------|----------|-----------|------------|-----------|-------|---------|-----------|
| Adminstrative<br>unite | ALChibayish | AL Fihood | AL Hammar | AL Meimuna | AL Salam | AL Majer | AL Adeel | ALKheir | AL Uzeir | AL Qurna | AL Theger | AL Medeana | AL Haweer | Talha | AL Deer | AL Hartha |
| No. of<br>villages     | 20          | 16        | 2         | 21         | 16       | 6        | 14       | 12      | 12       | 5        | 15        | 14         | 11        | 6     | 14      | 15        |

Table (4 - 4) Distribution of the surveyed marshland villages by their location in the three governorates.

|                |         | Locations |         |          |       |  |  |
|----------------|---------|-----------|---------|----------|-------|--|--|
| Governorte     |         | Deep      | Borders | Outskirt | Total |  |  |
| No. of         | Thi-Qar | 4         | 31      | 3        | 38    |  |  |
| villages       | Missan  | 0         | 38      | 43       | 81    |  |  |
| J              | Basrah  | 3         | 39      | 38       | 80    |  |  |
| To             | otal    | 7         | 108     | 84       | 199   |  |  |
| Percentage (%) |         | 3.51      | 54.27   | 42.21    |       |  |  |

Table (4 - 5) Category of marshland villages in the three governorates

| Governorate    |         | Floods occurace |          |           |       |       |  |  |  |
|----------------|---------|-----------------|----------|-----------|-------|-------|--|--|--|
|                |         | Permanetly      | Seasonal | Sometimes | Never | Total |  |  |  |
|                | Thi-Qar | 5               | 12       | 16        | 5     | 38    |  |  |  |
| No. of         | Missan  | 0               | 9        | 68        | 4     | 81    |  |  |  |
| villages       | Basrah  | 0               | 12       | 47        | 21    | 80    |  |  |  |
| To             | Total   |                 | 33       | 131       | 30    | 199   |  |  |  |
| Percentage (%) |         | 2.51            | 16.58    | 65.82     | 15.07 | -     |  |  |  |

Table (4 - 6) No. and percentage of the surveyed marshland villages according to their existence before the drying year (1993).

|                |         | Sta   | Total |      |
|----------------|---------|-------|-------|------|
| Govern         | norate  | Exist | Not   | 1000 |
| No. of         | Thi-Qar | 30    | 8     | 38   |
| villages       | Missan  | 80    | 1     | 81   |
|                | Basrah  | 75    | 5     | 80   |
| To             | tal     | 185   | 14    | 199  |
| Percentage (%) |         | 92.96 | 7.03  |      |

Table (4 - 7) No. and percentage of the main landmarks in the surveyed marshland villages of the three governorates.

| Governorate    |         | Religious | Historical | Mutheef | Others | Total |
|----------------|---------|-----------|------------|---------|--------|-------|
| Marshland      | Thi-Qar | 14        | 0          | 13      | 12     | 39    |
| villages       | Missan  | 21        | 14         | 41      | 11     | 87    |
|                | Basrah  | 22        | 19         | 39      | 13     | 93    |
| Total          |         | 57        | 33         | 93      | 36     | 219   |
| Percentage (%) |         | 26.02     | 15.06      | 42.46   | 16.43  |       |

Table (4 - 8) Rephrase impacts on the villages in the three governorates.

|                |         |             | Total of effects |              |        |     |
|----------------|---------|-------------|------------------|--------------|--------|-----|
| Govern         | norate  | Destruction | Bombing          | Displacement | Buring |     |
| Marshland      | Thi-Qar | 19          | 3                | 37           | 3      | 62  |
| villages       | Missan  | 24          | 16               | 64           | 4      | 108 |
|                | Basrah  | 30          | 4                | 62           | 1      | 97  |
| Tot            | Total   |             | 23               | 163          | 8      | 267 |
| Percentage (%) |         | 27.34       | 8.61             | 61.04        | 2.99   |     |

Table (4 -9) some important facts concerning marshland population.

|           |             | Population |                         |  |  |  |  |  |
|-----------|-------------|------------|-------------------------|--|--|--|--|--|
| Govern    | Governorate |            | Returnees up<br>to 2006 | People left after<br>marsh dessication<br>(1993) | New Residents<br>(Not original<br>inhabitants) |  |  |  |
| Marshland | Thi-Qar     | 53853      | 15773                   | 31287  | 6812   |  |  |  |
| villages  | Missan      | 119415     | 58320                   | 121520   | 2348   |  |  |  |
|           | Basrah      | 173023     | 37540                   | 36890  | 5605   |  |  |  |
| Total     |             | 346291     | 111633                  | 189697   | 14765  |  |  |  |

Table (4 -10) No. and percentage of marshland population to the total population of the surveyed administrative units in the three governorates.

|               |         |                           | Population                      |                |  |  |  |
|---------------|---------|---------------------------|---------------------------------|----------------|--|--|--|
| Governo       | orate   | Current total  Population | Population in surveyed villages | Percentage (%) |  |  |  |
| Surveyed      | Thi-Qar | 86191                     | 53853                           | 62.48          |  |  |  |
| adminstrative | Missan  | 291842                    | 119415                          | 40.91          |  |  |  |
| units         | Basrah  | 715653                    | 173023                          | 24.17          |  |  |  |
| Total         |         | 1093686                   | 346291                          | 31.66          |  |  |  |

Table (4 -11) No. and percentage of marshland population to the total population of each unit in the surveyed administrative units in the three governorates.

| Governorate | Surveyed            | Popula           | tion                                | Percentage |
|-------------|---------------------|------------------|-------------------------------------|------------|
| 30,0220     | Adminstrative units | Total population | Population in the surveyed villages | (%)        |
|             | Al – Chibayish      | 36625            | 24613                               | 67.20      |
| Thi- Qar    | Al -Fihood          | 41537            | 22240                               | 53.54      |
|             | Al-Hammar           | 8029             | 7000                                | 87.18      |
|             | AL Meimuna          | 58730            | 23450                               | 39.92      |
|             | AL Salam AL         | 38167            | 15200                               | 39.82      |
| 7.61        | Majer AL            | 87430            | 5695                                | 6.51       |
| Missan      | Adeel               | 36840            | 11590                               | 31.46      |
|             | ALKheir AL          | 47425            | 46470                               | 97.98      |
|             | Uzeir               | 35250            | 16690                               | 47.34      |
|             | AL Qurna            | 110100           | 13450                               | 12.21      |
|             | AL Theger           | 40220            | 32790                               | 81.52      |
|             | AL Medeana          | 126400           | 35425                               | 28.02      |
| Basrah      | AL Haweer           | 81500            | 25950                               | 32.23      |
|             | Talha               | 42220            | 19300                               | 45.71      |
|             | AL Deer             | 80200            | 33030                               | 41.18      |
|             | AL Hartha           | 235013           | 13078                               | 5.56       |
|             | Total               |                  | 346291                              |            |
| Gen         | eral Total          | 14399            |                                     |            |

Table (4 - 12) Average population in the surveyed villages according to the deep, border & outskirt.

| Governorate | District       | Sub-District    | Deep | Border | Outskirt |
|-------------|----------------|-----------------|------|--------|----------|
|             |                | Fihood          | 0    | 22240  | 0        |
| Thi qar     | Chibaiyish     | hammar          | 0    | 7000   | 0        |
|             |                | Chibaiyish      | 3340 | 19691  | 1582     |
|             | Meimuna        | Meimuna         | 0    | 5110   | 10090    |
|             |                | ALSalam         | 0    | 15175  | 8275     |
| Missan      | AL Majer       | AL Majer        | 0    | 0      | 5695     |
|             |                | AL Adeel        | 0    | 46470  | 0        |
|             | •              | ALKheir         | 0    | 2000   | 9910     |
|             | Qalat salah    | AL Uzeir        | 0    | 11190  | 5500     |
|             | AL Qurna       | AL Qurna        |      | 13450  | 0        |
|             |                | ALTheger        | 0    | 18390  | 14400    |
|             |                | ALDeer          | 0    | 840    | 12380    |
|             |                | ALDeer/AL Shafi | 0    | 8060   | 11750    |
| Basrah      | Medeana        | Medeana         | 0    | 3950   | 31475    |
|             |                | ALHaweer        | 0    | 23200  | 2750     |
|             |                | Talha           | 0    | 0      | 19300    |
|             | Basrah         | ALHarth         | 2315 | 8878   | 1885     |
|             | Total          |                 | 5655 | 205644 | 134992   |
| Total       | maeshland popu | ulation         |      | 346291 |          |

Table (4-13) No. and percentage of reed houses and No. of families with their average in each house in the surveyed marshland villages in the three governorates

|             |         |                         | ouses                 | Percentage of                | Families               |                                      |  |
|-------------|---------|-------------------------|-----------------------|------------------------------|------------------------|--------------------------------------|--|
| Governorate |         | Total No. of<br>Houses. | No. of Reed<br>Houses | reed houses to total houses. | Total No. of Families. | Average of<br>Families per<br>House. |  |
| Marshland   | Thi-Qar | 6722                    | 3248                  | 48.31                        | 13168                  | 1.95                                 |  |
| villages    | Missan  | 14815                   | 6782                  | 45.77                        | 25647                  | 1.73                                 |  |
| J           | Basrah  | 16723                   | 8682                  | 51.91                        | 33784                  | 2.02                                 |  |
| Total       |         | 38260                   | 18712                 | 51.60                        | 72599                  | 1.89                                 |  |

Table (4 -14) Percentage of marshland population according to their livelihood activities in surveyed villages in the three governorate.

|             |                    | Activities |         |            |        |          |        |  |  |
|-------------|--------------------|------------|---------|------------|--------|----------|--------|--|--|
| Governo     | Governorate        |            | Fishing | Livestocke | Crafts | Commerce | Others |  |  |
| Perc. Of    | Thi-Qar            | 5          | 35      | 18.44      | 7.10   | 4.36     | 2.34   |  |  |
| Marshland   | Missan             | 90         | 20      | 94         | 0.28   | 0.23     | 5.97   |  |  |
| popu.       | Basrah             | 57.37      | 31.68   | 84.46      | 18.5   | 3.75     | 6.07   |  |  |
| Rang        | Range              |            | 28.89   | 65.63      | 8.62   | 2.78     | 4.79   |  |  |
| Standard do | Standard deviation |            | 6.43    | 19.67      | 7.51   | 1.82     | 1.73   |  |  |

Table (4 -15) Annual Agriculture production in (Ton/year) & the cropped area in the surveyed marshland villages of the three governorate.

|            |             | Туре                                |       |                    |                |                          |                |                    |                |                    |                |
|------------|-------------|-------------------------------------|-------|--------------------|----------------|--------------------------|----------------|--------------------|----------------|--------------------|----------------|
| Gov        | ernorate    | Rice Croped area (Don.) Prod. (Ton) |       | Dates              |                | Sereal Crops             |                | Leaves product     |                | Pear (Nabk)        |                |
|            |             |                                     |       | Croped area (Don.) | Prod.<br>(Ton) | Croped<br>area<br>(Don.) | Prod.<br>(Ton) | Croped area (Don.) | Prod.<br>(Ton) | Croped area (Don.) | Prod.<br>(Ton) |
| ction      | Thi-<br>Qar | 70                                  | 35    | 510                | 375.5          | 1170                     | 585            | 115                | 95             |                    | 0              |
| production | Missan      | 55200                               | 44046 | 531                | 1496           | 96020                    | 54229.5        | 90                 | 45             |                    | 0              |
| id         | Basrah      | 850                                 | 425   | 4405               | 1722.5         | 47485                    | 2739.5         | 6375               | 7201           | 790                | 1545           |
| '          | Total       | 56120                               | 44506 | 5446               | 3594           | 144675                   | 57554          | 6580               | 7341           | 790                | 1545           |

Table (4 -16) Total number of livestock reared in the surveyed marshland villages in the three governorates.

| Governorate |           | General Total |        |        |
|-------------|-----------|---------------|--------|--------|
| Governorate | Buffaloes | Cows          | Sheeps |        |
| Thi-Qar     | 20441     | 13433         | 12439  | 46313  |
| Missan      | 80267     | 112665        | 112560 | 305492 |
| Basrah      | 115875    | 91665         | 47540  | 255080 |
| Total       | 216583    | 217763        | 172539 | 606885 |

Table (4 -17) No. & percentage of the surveyed marshland villages according to the use of multiple drinking water source.

|                |         | Multiple Sources |       |        |         |                              |    |       |  |
|----------------|---------|------------------|-------|--------|---------|------------------------------|----|-------|--|
|                |         |                  |       | River/ | RO      |                              |    |       |  |
| Governorate    |         | Piplines Tanke   |       | Marsh  | Station | Special Cost car (dinnar/1L) |    | Wells |  |
| No. of         | Thi-Qar | 7                | 33    | 5      | 4       | 2                            | 10 |       |  |
| Marshland      | Missan  | 14               | 0     | 61     |         | 7                            | 25 | 2     |  |
| villages       | Basrah  | 5                | 12    | 5      |         | 62                           | 20 |       |  |
| Total          |         | 26               | 45    | 71     | 4       | 71                           |    | 2     |  |
| Percentage (%) |         | 13.06            | 22.61 | 35.67  | 2.01    | 35.67                        |    | 1.00  |  |

Table (4 -18) No. & percentage of the surveyed marshland villages according to the use of multiple agricultural & washing water source.

| C        | overnorate   | Multiple Sources |             |  |  |  |
|----------|--------------|------------------|-------------|--|--|--|
| 4        | over nor ate | Piplines net     | River/Marsh |  |  |  |
|          | Thi-Qar      | 14               | 34          |  |  |  |
| No. of   | Missan       | 13               | 77          |  |  |  |
| villages | Basrah       | 44               | 78          |  |  |  |
|          | Total        | 71               | 189         |  |  |  |
| Per      | centage (%)  | 35.67            | 94.97       |  |  |  |

Table (4 -19) No. & percentage of the surveyed marshland villages according to the use of multiple sanitation methods

| Governora      | ate     | Multiple Methods |              |          |                          |  |  |
|----------------|---------|------------------|--------------|----------|--------------------------|--|--|
|                |         | septicTanks      | Pit laterins | sewerage | Direct outside the house |  |  |
| No. of         | Thi-Qar | 1                | 11           | 15       | 12                       |  |  |
| villages       | Missan  | 1                | 40           | 14       | 65                       |  |  |
|                | Basrah  | 8                | 27           | 17       | 44                       |  |  |
| To             | otal    | 10               | 10 78        |          | 121                      |  |  |
| Percentage (%) |         | 5.02             | 39.19        | 23.11    | 60.80                    |  |  |

Table (4 -20) Different facts about primary schools in the surveyed marshland villages in the three governorates.

| Gover<br>norte | No. of villages | No. of<br>villages<br>with<br>school | Total no. of schools | Total no. of the classrooms | Total no. of Pupiles | Total no. of teachers | No.of village with<br>no primary<br>school | Percentage of<br>villages with<br>no schools |
|----------------|-----------------|--------------------------------------|----------------------|-----------------------------|----------------------|-----------------------|--|--|
| Thi-Qar        | 38              | 20                                   | 24                   | 152                         | 4,180                | 285                   | 18   | 47.36  |
| Missan         | 81              | 48                                   | 48                   | 269                         | 6,266                | 348                   | 33   | 40.74  |
| Basrah         | 80              | 52                                   | 66                   | 528                         | 18,655               | 759                   | 28   | 35   |
| Total          | 199             | 120                                  | 138                  | 949                         | 29,101               | 1,392                 | 79   | 39.69  |

Table (4-21) No.& percentage of the surveyed marshland villages in the three governorates according to the main primary schools problems facing their population & Percentage of each problem to the total No. of problems.

| Governorate                |                            | Problems    |                       |                           |                                   |                                |                             |                 |  |
|----------------------------|----------------------------|-------------|-----------------------|---------------------------|-----------------------------------|--------------------------------|-----------------------------|-----------------|--|
|                            |                            | Very<br>far | Insuffecient<br>space | Insuffecient<br>furniture | Insuffecient administrative staff | Insuffecient<br>teaching staff | Problms<br>with<br>building | Lack of service |  |
| es                         | Thi-Qar                    | 11          | 25                    | 25                        | 10                                | 14                             | 16                          | 13              |  |
| villages                   | Missan                     | 30          | 27                    | 46                        | 8                                 | 43                             | 41                          | 26              |  |
| No. of                     | Basrah                     | 17          | 44                    | 53                        | 1                                 | 42                             | 28                          | 26              |  |
| Ž                          | Total                      | 58          | 96                    | 124                       | 19                                | 99                             | 85                          | 65              |  |
| Percentage of problems (%) |                            | 10.62       | 17.50                 | 22.71                     | 3.47                              | 18.13                          | 15.56                       | 11.90           |  |
|                            | Percentage of villages (%) |             | 48.24                 | 62.31                     | 9.54                              | 49.74                          | 42.71                       | 32.66           |  |

Table (4 -22) Important facts about the primary schools in the surveyed marshland villages in the three governorates.

|                                       |         | Governorate |        | G. I. I |                       |  |
|---------------------------------------|---------|-------------|--------|---------|-----------------------|--|
| Fact                                  | Thi-Qar | Missan      | Basrah | Range   | Standard<br>deviation |  |
| school availability villages          | 0.63    | 0.59        | 0.82   | 0.68    | 0.10                  |  |
| Average number of classes in school   | 6.33    | 5.60        | 8.00   | 6.64    | 3.77                  |  |
| Average number of students per school | 174.16  | 130.54      | 282.65 | 196     | 63.96                 |  |
| Average number of teachers per school | 11.87   | 7.25        | 11.5   | 10.20   | 3.62                  |  |
| Average number of students per class  | 27.51   | 23.31       | 35.33  | 28.71   | 4.98                  |  |
| Average number of student per teacher | 14.66   | 18          | 24.57  | 19      | 4.11                  |  |

Table (4-23) No. of primary schools in the surveyed marshland villages in the three governorates according to their current status and the kind of the materials used in their buildings.

| Governorate          |         | K      | Kind of materials |      |        | Current State of school |            |      |
|----------------------|---------|--------|-------------------|------|--------|-------------------------|------------|------|
|                      |         | Bricks | Clay              | reed | Carvan | Good                    | Acceptable | Poor |
| No. of Prim.         | Thi-Qar | 20     | 2                 | 2    |        | 15                      | 3          | 6    |
| Schools in marshland | Missan  | 42     | 3                 | 3    |        | 16                      | 8          | 24   |
| villages             | Basrah  | 58     | 2                 | 5    | 1      | 16                      | 37         | 13   |
| Total                |         | 120    | 7                 | 10   | 1      | 47                      | 48         | 43   |

Table (4 -24) No. & Percentage the surveyed marshland villages according to the availability of electricity sources in the three Governorates.

|                | Governorate | Total No. of villages | Villages with<br>National Grid | Villages without<br>National Grid | Common use of Private generator |
|----------------|-------------|-----------------------|--------------------------------|-----------------------------------|---------------------------------|
| No. of         | Thi-Qar     | 38                    | 31                             | 7                                 | 37                              |
| villages       | Missan      | 81                    | 73                             | 6                                 | 60                              |
| S              | Basrah      | 80                    | 72                             | 8                                 | 74                              |
| Total 199      |             | 199                   | 176                            | 21                                | 171                             |
| Percentage (%) |             |                       | 88.44                          | 10.55                             | 85.92                           |

Table (4 - 25) No. & Percentage of the surveyed marshland villages according to the availability of health centers.

| Governorte     | No. of   | Health centers |             |  |  |
|----------------|----------|----------------|-------------|--|--|
|                | villages | Available      | Unavailable |  |  |
| Thi-Qar        | 38       | 2              | 36          |  |  |
| Missan         | 81       | 5              | 76          |  |  |
| Basrah         | 80       | 11             | 69          |  |  |
| Total          | 199      | 18             | 181         |  |  |
| Percentage (%) |          | 9.04           | 90.95       |  |  |

Table (4-26) Important facts about the health centers and hospitals in the surveyed marshland area (urban & marshland) in the three governorates.

|   | Governorate |         |         |
|---|-------------|---------|---------|
| Facts   | Thi-Qar     | Missan  | Basrah  |
| No. of health centers   | 5           | 10      | 20      |
| No. of hospitals  | 1           | 2       | 2       |
| No. of doctors  | 9           | 24      | 84      |
| No. of administrative units with health center&hospitales                                   | 3           | 6       | 7       |
| No. of villages using health centers  | 38          | 81      | 80      |
| No. of marshland population using these hospitals and health centers.                       | 53,853      | 119,415 | 173,023 |
| No. of the urban population in same administrative units with hospitals and health centers. | 32,338      | 172,427 | 542,630 |
| Person / per one doctor in the adminstrative unite within villages                          | 9,576       | 12,160  | 8,519   |

Table (4-27) Distance between the surveyed villages and the nearest health centers.

| Governorate    | Menimum 1-5<br>KM | Medien 6-10 KM | Mixemum above 10<br>KM | Total |
|----------------|-------------------|----------------|------------------------|-------|
| Thi Qar        | 24                | 10             | 2                      | 36    |
| Missan         | 38                | 25             | 13                     | 76    |
| Basrah         | 40                | 20             | 9                      | 69    |
| Total          | 102               | 55             | 24                     | 181   |
| Percentage (%) | 51.25             | 27.63          | 12.66                  | 90.94 |

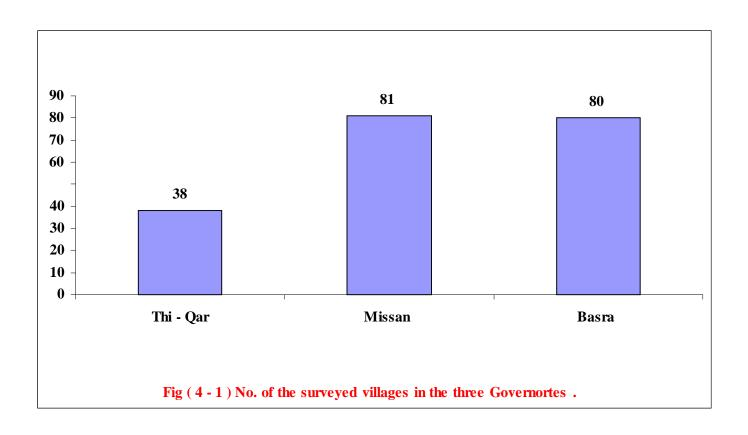
Table (4 -28) No. & Percentage of the surveyed marshland villages according to health centers' problems (from inhabitants' point of view).

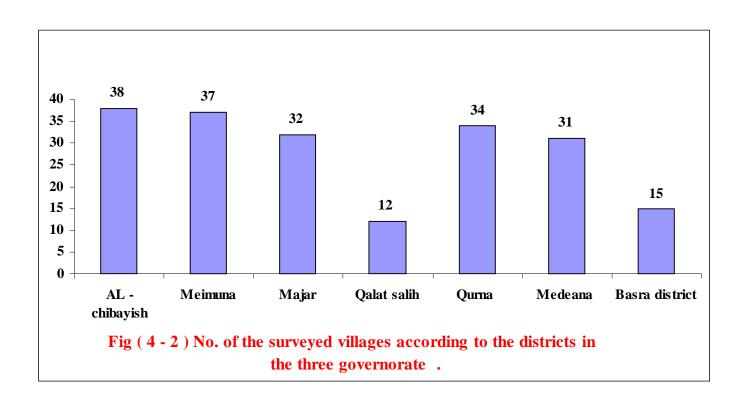
|          |                        |          |                       |                                    | Problems                 |                     |                          |         |
|----------|------------------------|----------|-----------------------|------------------------------------|--------------------------|---------------------|--------------------------|---------|
| Go       | overnorate             | Far away | Not<br>always<br>open | Unavailability of<br>medical staff | Inadequate<br>medication | Lack of specialists | Problems in the Building | Crowded |
| səs      | Thi-Qar                | 31       | 3                     | 26                                 | 38                       | 38                  |                          | 35      |
| villages | Missan                 | 71       | 36                    | 29                                 | 75                       | 81                  | 19                       | 5       |
| of       | Basrah                 | 45       | 52                    | 61                                 | 77                       | 79                  | 37                       |         |
| No.      | Total                  | 147      | 91                    | 116                                | 190                      | 198                 | 56                       | 40      |
|          | centage of<br>roblems  | 17.54    | 10.58                 | 13.84                              | 22.67                    | 23.62               | 6.68                     | 4.77    |
|          | centage of<br>villages | 73.86    | 45.72                 | 58.29                              | 95.47                    | 99.49               | 28.14                    | 20.10   |

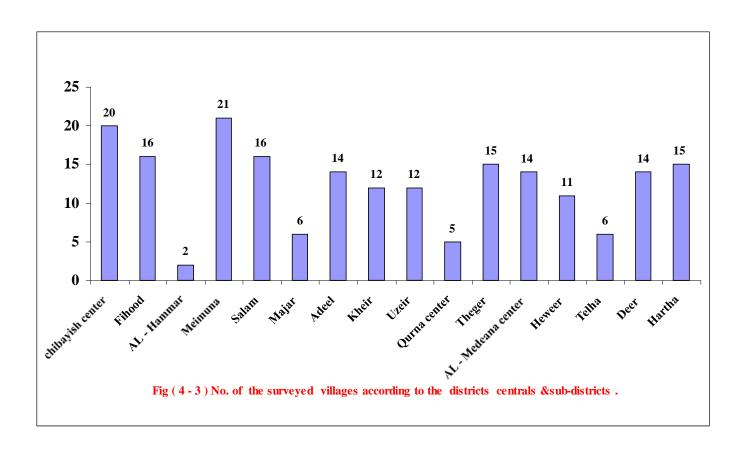
## 10-4. b - Figures

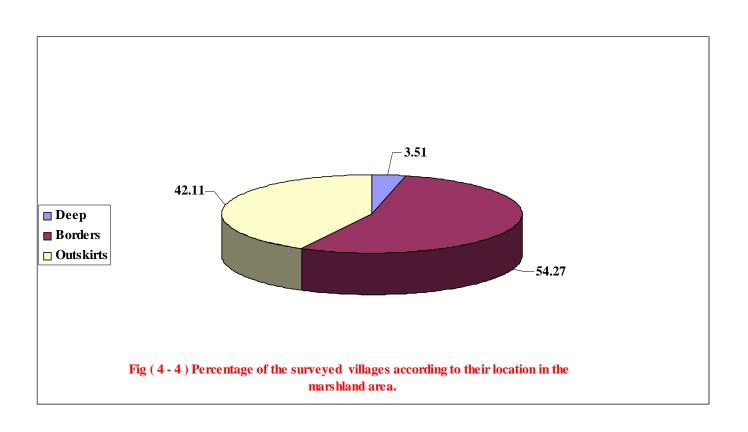
| 4-1   No. of the surveyed villages in the three governorates.     4-2   No. of the surveyed villages according to the districts in the three governorates.     4-3   No. of the surveyed villages according to the districts & sub- districts in the three governorates.     4-4   Percentage of the surveyed villages according to their location in the marshland area.     4-5   Percentage of the surveyed villages according to floods in the three governorates     4-6   Percentage of the surveyed villages according to their existence before dryin year (1993).     4-7   Percentage of the main of landmarks in the surveyed villages in the three governorates.     4-8   Percentage of the kinds of effects on marshland villages in the three governorates due to previous regime policies.     4-9   No. of Population in the three governorates marshland.     4-10   No. of Population in the three governorates marshland who left their village after 1993.     4-11   No. of Returnees up to 2006 in the surveyed villages of the three governorate     4-12   No. of AL-Wafideen (those who returned to the villages other than their original ones) in the surveyed marshland villages.     4-13   No. of Families of the surveyed marshland villages in the three governorates.     4-14   No. of Houses & Reed Houses of the surveyed villages in the three governorates.     4-15   Percentage of Marshland Population of surveyed villages in each governorate.     4-16   Percentage of Marshland Population in the surveyed villages of each governorate.     4-17   Percentage of Marshland Population in the surveyed villages of each governorate.     4-18   Percentage of Marshland Population in the surveyed villages of each governorate.     4-19   Percentage of Marshland Population in the surveyed willages of each governorate.     4-19   Percentage of Marshland villages Population in the three governorates according to their livelihood activities.     4-20   Annual agricultural production (ton /year) of the surveyed marshland village in the three |
|--|
| governorates.  4-3 No. of the surveyed villages according to the districts & sub- districts in the three governorates.  4-4 Percentage of the surveyed villages according to their location in the marshland area.  4-5 Percentage of the surveyed villages according to floods in the three governorates  4-6 Percentage of the surveyed villages according to their existence before dryin year (1993).  4-7 Percentage of the main of landmarks in the surveyed villages in the three governorates.  4-8 Percentage of the kinds of effects on marshland villages in the three governorates due to previous regime policies.  4-9 No. of Population in the three governorates marshland.  4-10 No. of Population in the three governorates marshland who left their village after 1993.  4-11 No. of Returnees up to 2006 in the surveyed villages of the three governorate original ones) in the surveyed marshland villages.  4-12 No. of AL-Wafideen (those who returned to the villages other than their original ones) in the surveyed marshland villages.  4-13 No. of Families of the surveyed marshland villages in the three governorates.  4-14 No. of Houses & Reed Houses of the surveyed villages in each governorate.  4-15 Percentage of Marshland Population of surveyed villages in each governorate.  4-16 Percentage of Marshland Population in the surveyed villages of each governorate.  4-17 Percentage of Marshland Population in the surveyed villages of each governorate who left after 1993.  4-18 Percentage of Marshland Population in the surveyed villages of each governorate.  4-19 Percentage of Marshland Population in the surveyed marshland villages of each governorates according to their livelihood activities.  4-20 Annual agricultural production (ton /year) of the surveyed marshland village in the three governorate.  4-21 No. of livestock reared in the surveyed marshland villages in the three   |
| 4-3   No. of the surveyed villages according to the districts & sub- districts in the three governorates.     4-4   Percentage of the surveyed villages according to their location in the marshland area.     4-5   Percentage of the surveyed villages according to floods in the three governorates     4-6   Percentage of the surveyed villages according to their existence before dryin year (1993).     4-7   Percentage of the main of landmarks in the surveyed villages in the three governorates.     4-8   Percentage of the kinds of effects on marshland villages in the three governorates due to previous regime policies.     4-9   No. of Population in the three governorates marshland.     4-10   No. of Population in the three governorates marshland who left their village after 1993.     4-11   No. of Returnees up to 2006 in the surveyed villages of the three governorate     4-12   No. of AL-Wafideen (those who returned to the villages other than their original ones) in the surveyed marshland villages.     4-13   No. of Families of the surveyed marshland villages in the three governorates     4-14   No. of Houses & Reed Houses of the surveyed villages in the three governorates.     4-15   Percentage of Marshland Population of surveyed villages in each governorate     4-16   Percentage of Marshland Population in the surveyed villages of each governorate who left after 1993.     4-18   Percentage of Marshland Population in the surveyed villages of each governorate who left after 1993.     4-18   Percentage of Marshland Population in the surveyed villages of each governorate according to their livelihood activities.     4-20   Annual agricultural production (ton /year) of the surveyed marshland village in the three governorate.     4-21   No. of livestock reared in the surveyed marshland villages in the three  |
| 4-4 Percentage of the surveyed villages according to their location in the marshland area. 4-5 Percentage of the surveyed villages according to floods in the three governorates 4-6 Percentage of the surveyed villages according to their existence before dryin year (1993). 4-7 Percentage of the main of landmarks in the surveyed villages in the three governorates. 4-8 Percentage of the kinds of effects on marshland villages in the three governorates due to previous regime policies. 4-9 No. of Population in the three governorates marshland. 4-10 No. of Population in the three governorates marshland who left their village after 1993. 4-11 No. of Returnees up to 2006 in the surveyed villages of the three governorate 4-12 No. of AL-Wafideen (those who returned to the villages other than their original ones) in the surveyed marshland villages. 4-13 No. of Families of the surveyed marshland villages in the three governorates No. of Houses & Reed Houses of the surveyed villages in the three governorates. 4-14 No. of Houses & Reed Houses of the surveyed villages in each governorate 4-16 Percentage of Marshland Population of surveyed villages of each governorate. 4-17 Percentage of Marshland Population in the surveyed villages of each governorate who left after 1993. 4-18 Percentage of Marshland Population in the surveyed villages of each governorate who left after 1993. 4-18 Percentage of Marshland Population in the surveyed warshland villages of each governorates according to their livelihood activities. 4-20 Annual agricultural production (ton /year) of the surveyed marshland village in the three   |
| 4-5 Percentage of the surveyed villages according to floods in the three governorates  4-6 Percentage of the surveyed villages according to their existence before dryin year (1993).  4-7 Percentage of the main of landmarks in the surveyed villages in the three governorates.  4-8 Percentage of the kinds of effects on marshland villages in the three governorates due to previous regime policies.  4-9 No. of Population in the three governorates marshland.  4-10 No. of Population in the three governorates marshland who left their village after 1993.  4-11 No. of Returnees up to 2006 in the surveyed villages of the three governorate voriginal ones) in the surveyed marshland villages.  4-13 No. of Families of the surveyed marshland villages in the three governorates No. of Houses & Reed Houses of the surveyed villages in the three governorates.  4-15 Percentage of Marshland Population of surveyed villages in each governorate devernorate.  4-16 Percentage of Returnees up to 2006 in the surveyed villages of each governorate who left after 1993.  4-18 Percentage of Marshland Population in the surveyed villages of each governorate who left after 1993.  4-19 Percentage of Marshland Population in the surveyed villages of each governorate who left after 1993.  4-19 Percentage of Marshland Population in the surveyed villages of each governorate who left after 1993.  4-20 Annual agricultural production (ton /year) of the surveyed marshland village in the three governorate.  4-21 No. of livestock reared in the surveyed marshland villages in the three  |
| 4-6 Percentage of the surveyed villages according to their existence before dryin year (1993).  4-7 Percentage of the main of landmarks in the surveyed villages in the three governorates.  4-8 Percentage of the kinds of effects on marshland villages in the three governorates due to previous regime policies.  4-9 No. of Population in the three governorates marshland.  4-10 No. of Population in the three governorates marshland who left their village after 1993.  4-11 No. of Returnees up to 2006 in the surveyed villages of the three governorate No. of AL-Wafideen (those who returned to the villages other than their original ones) in the surveyed marshland villages.  4-13 No. of Families of the surveyed marshland villages in the three governorates No. of Houses & Reed Houses of the surveyed villages in the three governorates.  4-14 Percentage of Marshland Population of surveyed villages in each governorate Percentage of Returnees up to 2006 in the surveyed villages of each governorate.  4-16 Percentage of Marshland Population in the surveyed villages of each governorate who left after 1993.  4-18 Percentage of Marshland Population in the surveyed villages of each governorate who left after 1993.  4-19 Percentage of Marshland villages Population in the three governorates according to their livelihood activities.  4-20 Annual agricultural production (ton /year) of the surveyed marshland village in the three governorate.  4-21 No. of livestock reared in the surveyed marshland villages in the three  |
| 4-7 Percentage of the main of landmarks in the surveyed villages in the three governorates.  4-8 Percentage of the kinds of effects on marshland villages in the three governorates due to previous regime policies.  4-9 No. of Population in the three governorates marshland.  4-10 No. of Population in the three governorates marshland who left their village after 1993.  4-11 No. of Returnees up to 2006 in the surveyed villages of the three governorate No. of AL-Wafideen (those who returned to the villages other than their original ones) in the surveyed marshland villages.  4-13 No. of Families of the surveyed marshland villages in the three governorates No. of Houses & Reed Houses of the surveyed villages in the three governorates.  4-14 No. of Houses & Reed Houses of the surveyed villages in each governorate No. of Houses & Reed Houses of the surveyed villages in each governorate Percentage of Marshland Population of surveyed villages of each governorate.  4-15 Percentage of Marshland Population in the surveyed villages of each governorate who left after 1993.  4-18 Percentage of Marshland Population in the surveyed villages of each governorate who left after 1993.  4-19 Percentage of Marshland villages Population in the three governorates according to their livelihood activities.  4-20 Annual agricultural production (ton /year) of the surveyed marshland village in the three governorate.  4-21 No. of livestock reared in the surveyed marshland villages in the three  |
| 4-8 Percentage of the kinds of effects on marshland villages in the three governorates due to previous regime policies.  4-9 No. of Population in the three governorates marshland.  4-10 No. of Population in the three governorates marshland who left their village after 1993.  4-11 No. of Returnees up to 2006 in the surveyed villages of the three governorate No. of AL-Wafideen (those who returned to the villages other than their original ones) in the surveyed marshland villages.  4-13 No. of Families of the surveyed marshland villages in the three governorates No. of Houses & Reed Houses of the surveyed villages in the three governorates.  4-15 Percentage of Marshland Population of surveyed villages in each governorate Percentage of Returnees up to 2006 in the surveyed villages of each governorate.  4-16 Percentage of Marshland Population in the surveyed villages of each governorate who left after 1993.  4-18 Percentage of Marshland Villages Population in the three governorates according to their livelihood activities.  4-20 Annual agricultural production (ton /year) of the surveyed marshland village in the three governorate.  4-21 No. of livestock reared in the surveyed marshland villages in the three  |
| <ul> <li>4-9 No. of Population in the three governorates marshland.</li> <li>4-10 No. of Population in the three governorates marshland who left their village after 1993.</li> <li>4-11 No. of Returnees up to 2006 in the surveyed villages of the three governorate No. of AL-Wafideen (those who returned to the villages other than their original ones) in the surveyed marshland villages.</li> <li>4-13 No. of Families of the surveyed marshland villages in the three governorates No. of Houses &amp; Reed Houses of the surveyed villages in the three governorates.</li> <li>4-14 Percentage of Marshland Population of surveyed villages in each governorate Percentage of Returnees up to 2006 in the surveyed villages of each governorate who left after 1993.</li> <li>4-18 Percentage of Marshland Population in the surveyed villages of each governorate who left after 1993.</li> <li>4-18 Percentage of Marshland villages Population in the three governorates according to their livelihood activities.</li> <li>4-20 Annual agricultural production (ton /year) of the surveyed marshland village in the three governorate.</li> <li>4-21 No. of livestock reared in the surveyed marshland villages in the three</li> </ul>   |
| 4-10 No. of Population in the three governorates marshland who left their village after 1993.  4-11 No. of Returnees up to 2006 in the surveyed villages of the three governorate No. of AL-Wafideen (those who returned to the villages other than their original ones) in the surveyed marshland villages.  4-13 No. of Families of the surveyed marshland villages in the three governorates No. of Houses & Reed Houses of the surveyed villages in the three governorates.  4-14 Percentage of Marshland Population of surveyed villages in each governorate Percentage of Returnees up to 2006 in the surveyed villages of each governorate.  4-16 Percentage of Marshland Population in the surveyed villages of each governorate who left after 1993.  4-18 Percentage of AL-Wafideen in the surveyed villages of each governorate according to their livelihood activities.  4-20 Annual agricultural production (ton /year) of the surveyed marshland village in the three governorate.  No. of livestock reared in the surveyed marshland villages in the three   |
| after 1993.  4-11 No. of Returnees up to 2006 in the surveyed villages of the three governorate 4-12 No. of AL-Wafideen (those who returned to the villages other than their original ones) in the surveyed marshland villages.  4-13 No. of Families of the surveyed marshland villages in the three governorates 4-14 No. of Houses & Reed Houses of the surveyed villages in the three governorates.  4-15 Percentage of Marshland Population of surveyed villages in each governorate overnorate.  4-16 Percentage of Returnees up to 2006 in the surveyed villages of each governorate.  4-17 Percentage of Marshland Population in the surveyed villages of each governorate who left after 1993.  4-18 Percentage of AL-Wafideen in the surveyed villages of each governorate.  4-19 Percentage of Marshland villages Population in the three governorates according to their livelihood activities.  4-20 Annual agricultural production (ton /year) of the surveyed marshland village in the three governorate.  4-21 No. of livestock reared in the surveyed marshland villages in the three   |
| 4-12 No. of AL-Wafideen (those who returned to the villages other than their original ones) in the surveyed marshland villages.  4-13 No. of Families of the surveyed marshland villages in the three governorates  4-14 No. of Houses & Reed Houses of the surveyed villages in the three governorates.  4-15 Percentage of Marshland Population of surveyed villages in each governorate of Percentage of Returnees up to 2006 in the surveyed villages of each governorate.  4-16 Percentage of Marshland Population in the surveyed villages of each governorate who left after 1993.  4-18 Percentage of AL-Wafideen in the surveyed villages of each governorate of Marshland villages Population in the three governorates according to their livelihood activities.  4-20 Annual agricultural production (ton /year) of the surveyed marshland village in the three governorate.  No. of livestock reared in the surveyed marshland villages in the three  |
| original ones) in the surveyed marshland villages.  4-13 No. of Families of the surveyed marshland villages in the three governorates  4-14 No. of Houses & Reed Houses of the surveyed villages in the three governorates.  4-15 Percentage of Marshland Population of surveyed villages in each governorate  4-16 Percentage of Returnees up to 2006 in the surveyed villages of each governorate.  4-17 Percentage of Marshland Population in the surveyed villages of each governorate who left after 1993.  4-18 Percentage of AL-Wafideen in the surveyed villages of each governorate.  4-19 Percentage of Marshland villages Population in the three governorates according to their livelihood activities.  4-20 Annual agricultural production (ton /year) of the surveyed marshland village in the three governorate.  4-21 No. of livestock reared in the surveyed marshland villages in the three   |
| <ul> <li>No. of Families of the surveyed marshland villages in the three governorates</li> <li>No. of Houses &amp; Reed Houses of the surveyed villages in the three governorates.</li> <li>Percentage of Marshland Population of surveyed villages in each governorate</li> <li>Percentage of Returnees up to 2006 in the surveyed villages of each governorate.</li> <li>Percentage of Marshland Population in the surveyed villages of each governorate who left after 1993.</li> <li>Percentage of AL-Wafideen in the surveyed villages of each governorate.</li> <li>Percentage of Marshland villages Population in the three governorates according to their livelihood activities.</li> <li>Annual agricultural production (ton /year) of the surveyed marshland village in the three governorate.</li> <li>No. of livestock reared in the surveyed marshland villages in the three</li> </ul>  |
| 4-14 No. of Houses & Reed Houses of the surveyed villages in the three governorates.  4-15 Percentage of Marshland Population of surveyed villages in each governorate.  4-16 Percentage of Returnees up to 2006 in the surveyed villages of each governorate.  4-17 Percentage of Marshland Population in the surveyed villages of each governorate who left after 1993.  4-18 Percentage of AL-Wafideen in the surveyed villages of each governorate.  4-19 Percentage of Marshland villages Population in the three governorates according to their livelihood activities.  4-20 Annual agricultural production (ton /year) of the surveyed marshland village in the three governorate.  4-21 No. of livestock reared in the surveyed marshland villages in the three   |
| <ul> <li>4-15 Percentage of Marshland Population of surveyed villages in each governoral Percentage of Returnees up to 2006 in the surveyed villages of each governorate.</li> <li>4-17 Percentage of Marshland Population in the surveyed villages of each governorate who left after 1993.</li> <li>4-18 Percentage of AL-Wafideen in the surveyed villages of each governorate.</li> <li>4-19 Percentage of Marshland villages Population in the three governorates according to their livelihood activities.</li> <li>4-20 Annual agricultural production (ton /year) of the surveyed marshland village in the three governorate.</li> <li>4-21 No. of livestock reared in the surveyed marshland villages in the three</li> </ul>   |
| <ul> <li>4-16 Percentage of Returnees up to 2006 in the surveyed villages of each governorate.</li> <li>4-17 Percentage of Marshland Population in the surveyed villages of each governorate who left after 1993.</li> <li>4-18 Percentage of AL-Wafideen in the surveyed villages of each governorate.</li> <li>4-19 Percentage of Marshland villages Population in the three governorates according to their livelihood activities.</li> <li>4-20 Annual agricultural production (ton /year) of the surveyed marshland village in the three governorate.</li> <li>4-21 No. of livestock reared in the surveyed marshland villages in the three</li> </ul>  |
| <ul> <li>4-17 Percentage of Marshland Population in the surveyed villages of each governorate who left after 1993.</li> <li>4-18 Percentage of AL-Wafideen in the surveyed villages of each governorate.</li> <li>4-19 Percentage of Marshland villages Population in the three governorates according to their livelihood activities.</li> <li>4-20 Annual agricultural production (ton /year) of the surveyed marshland village in the three governorate.</li> <li>4-21 No. of livestock reared in the surveyed marshland villages in the three</li> </ul>   |
| governorate who left after 1993.  4-18 Percentage of AL-Wafideen in the surveyed villages of each governorate.  4-19 Percentage of Marshland villages Population in the three governorates according to their livelihood activities.  4-20 Annual agricultural production (ton /year) of the surveyed marshland village in the three governorate.  4-21 No. of livestock reared in the surveyed marshland villages in the three  |
| <ul> <li>4-19 Percentage of Marshland villages Population in the three governorates according to their livelihood activities.</li> <li>4-20 Annual agricultural production (ton /year) of the surveyed marshland village in the three governorate.</li> <li>4-21 No. of livestock reared in the surveyed marshland villages in the three</li> </ul>  |
| according to their livelihood activities.  4-20 Annual agricultural production (ton /year) of the surveyed marshland village in the three governorate.  4-21 No. of livestock reared in the surveyed marshland villages in the three   |
| <ul> <li>4-20 Annual agricultural production (ton /year) of the surveyed marshland village in the three governorate.</li> <li>4-21 No. of livestock reared in the surveyed marshland villages in the three</li> </ul>  |
| No. of livestock reared in the surveyed marshland villages in the three  |
| governorate.   |
| 4-22 Percentage of livestock reared in the surveyed marshland villages in the three governorates.  |
| 4-23 No. of surveyed marshland villages in the three governorate according to drinking water sources.  |
| 4-24 No. of surveyed marshland villages in the three governorate according to agricultural &washing water sources.   |
| 4-25 No. of surveyed marshland villages in the three governorate according to the methods of sanitation.   |
| 4-26 Percentage of the surveyed marshland villages with primary schools in the three governorates.   |

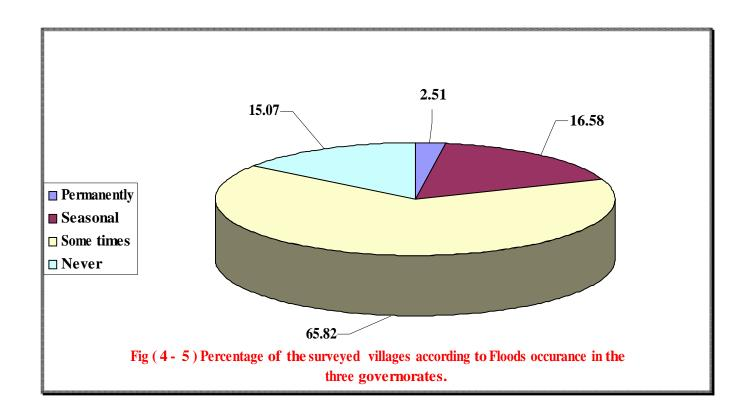
| Percentage of each governorate primary schools availability from total         | 4-27 |
|--|------|
| percentage in the three governorates.  |      |
| Percentage of each governorate primary schools unavailability from total       | 4-28 |
| percentage in the three governorates.  |      |
| Percentage of the surveyed marshland villages which facing different kind of   | 4-29 |
| problems in primary schools in the three governorates (as indicated by         |      |
| inhabitants).  |      |
| Percentage of each governorate primary schools built with bricks from total    | 4-30 |
| percentage in the three governorates.  |      |
| Percentage of each governorate primary schools built with clay from total      | 4-31 |
| percentage in the three governorates.  |      |
| Percentage of each governorate primary schools built with reeds from total     | 4-32 |
| percentage in the three governorates.  |      |
| Percentage of primary schools in the surveyed marshland villages according to  | 4-33 |
| status in the three governorates.  |      |
| Percentage of the surveyed marshland villages with national grid of            | 4-34 |
| electricity in the three governorates  |      |
| Percentage of the surveyed marshland villages using private generator in the   | 4-35 |
| three governorates.  |      |
| Percentage of the surveyed marshland villages in which is unavailable in the   | 4-36 |
| three governorates.  |      |
| Percentage of the surveyed marshland villages according to the availability of | 4-37 |
| health centers in the three governorates.                                      |      |
| Percentage of the surveyed marshland villages according to the unavailability  | 4-38 |
| of health centers in the three governorates.                                   |      |
| Percentage of the surveyed marshland villages facing different kind of         | 4-39 |
| problems in the health centers in the three governorates.                      |      |
|  |      |

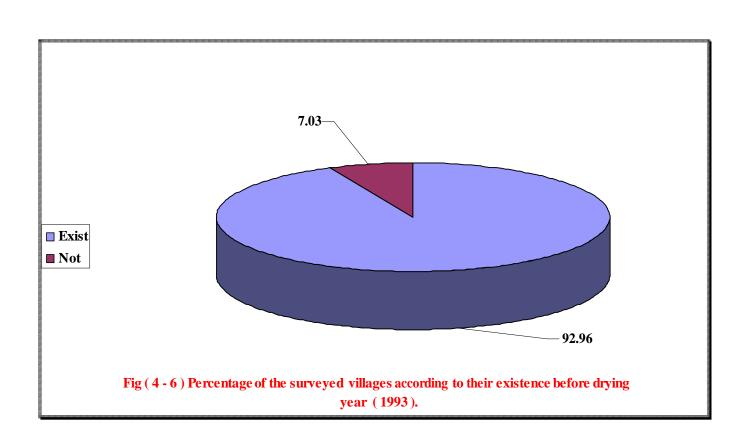


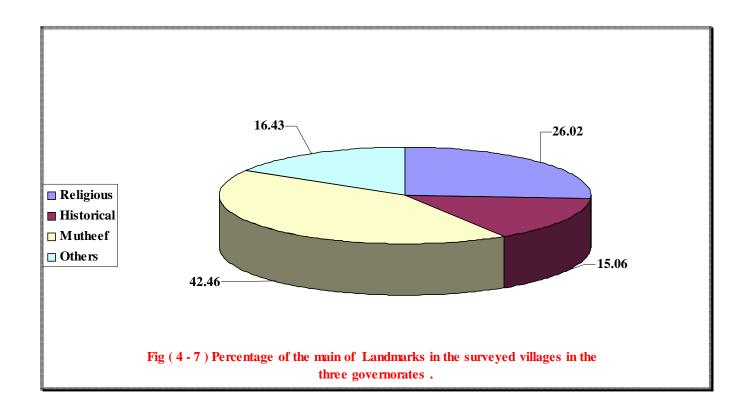


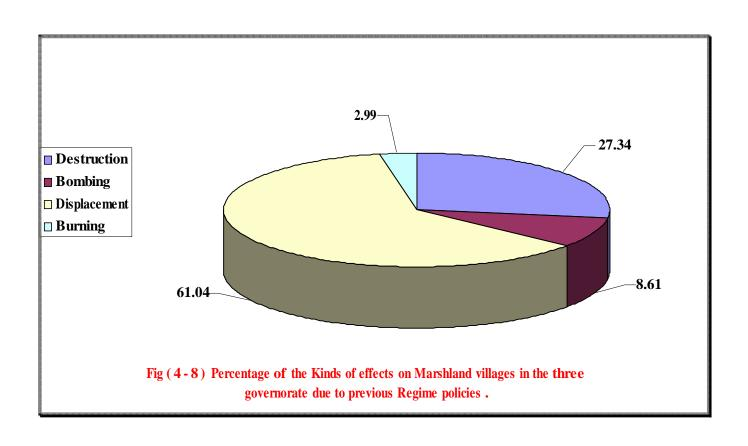


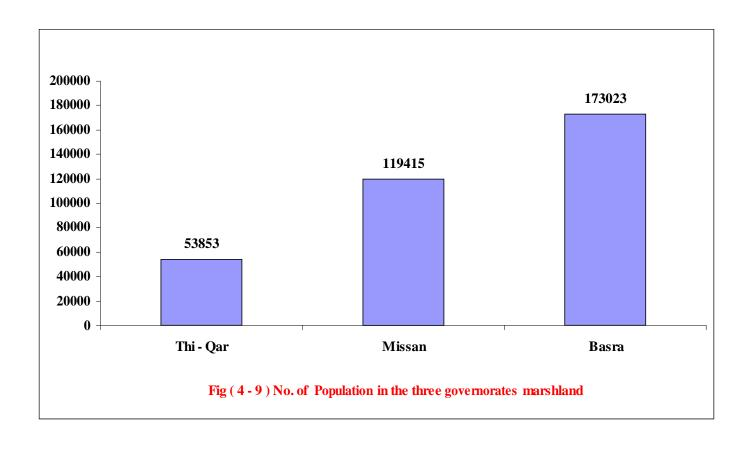


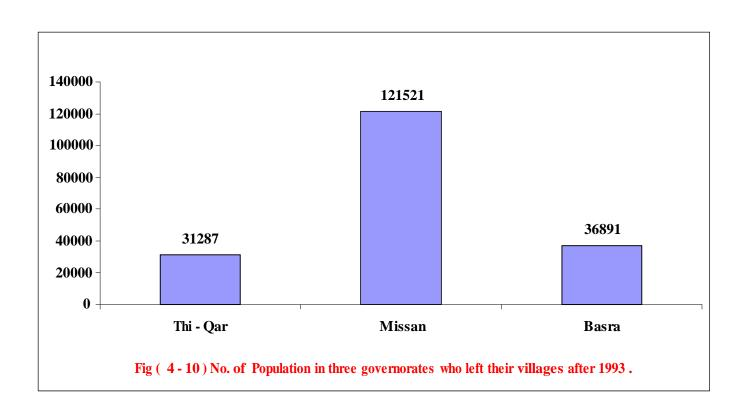


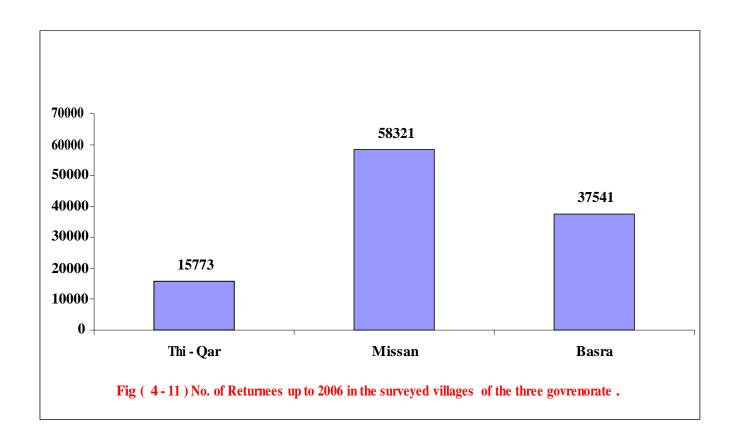


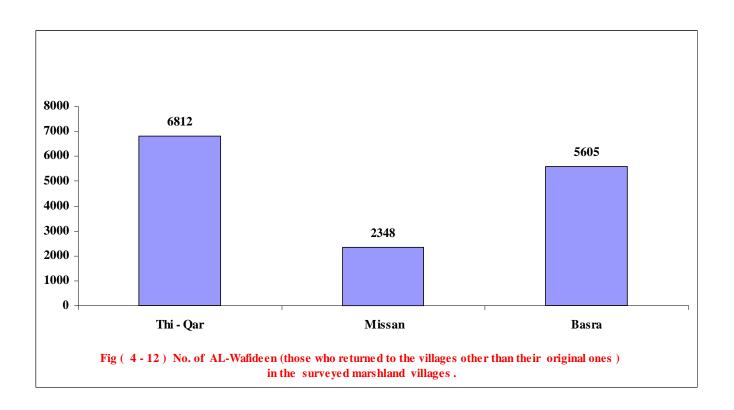


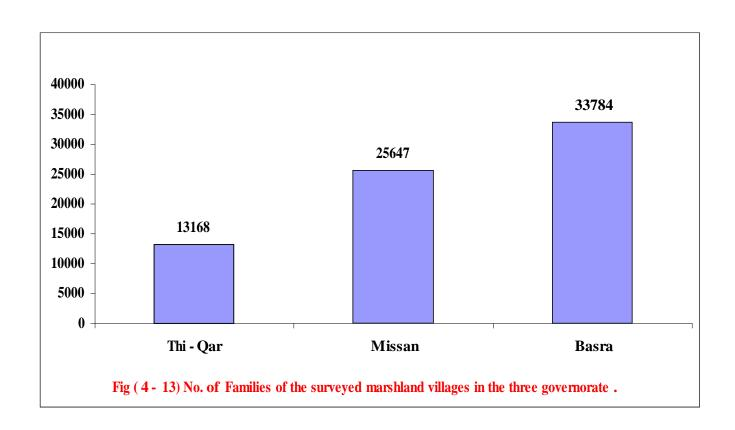


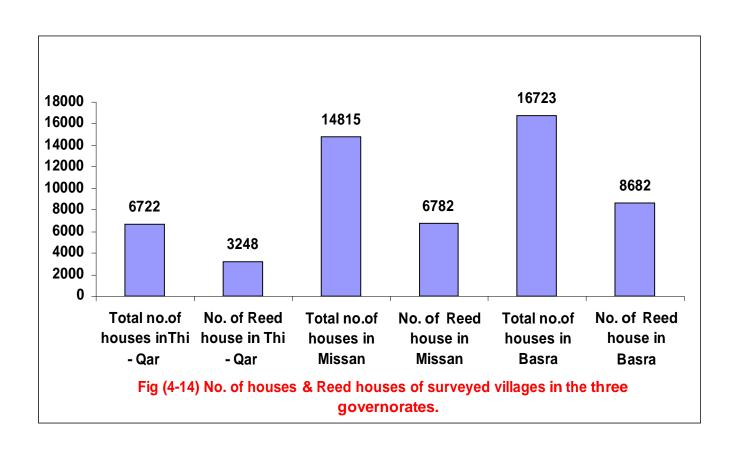


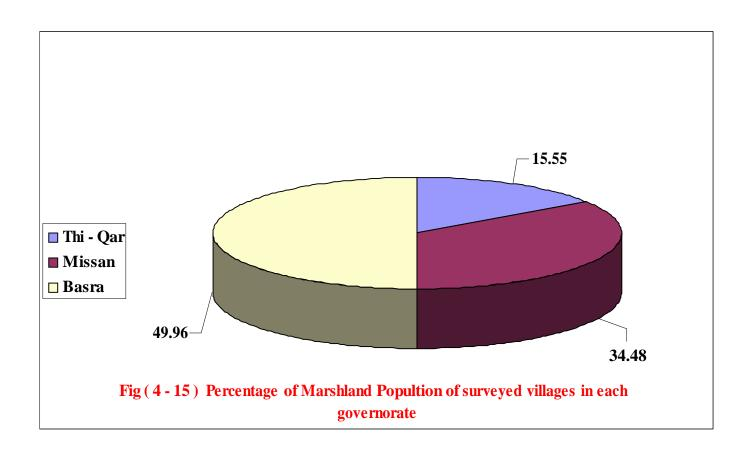


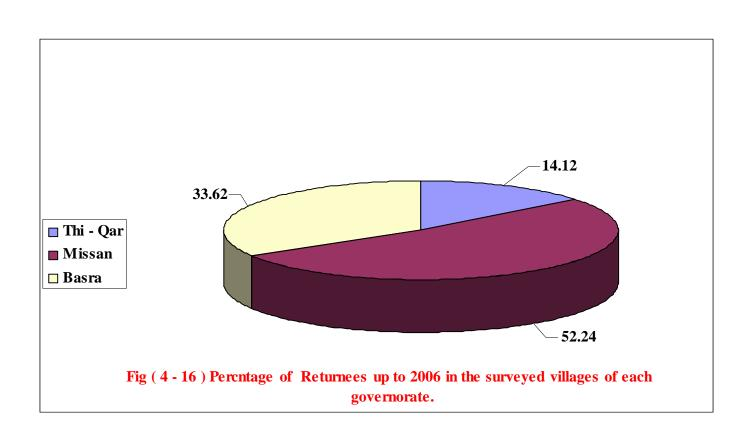


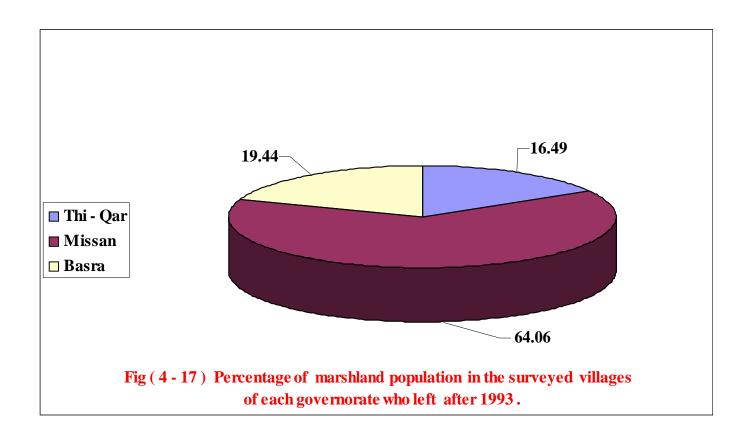


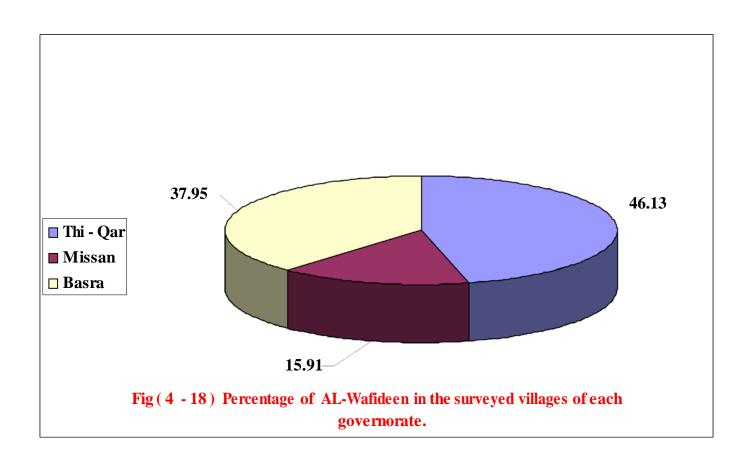


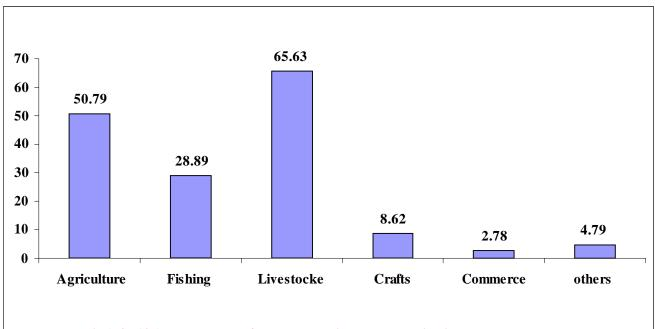




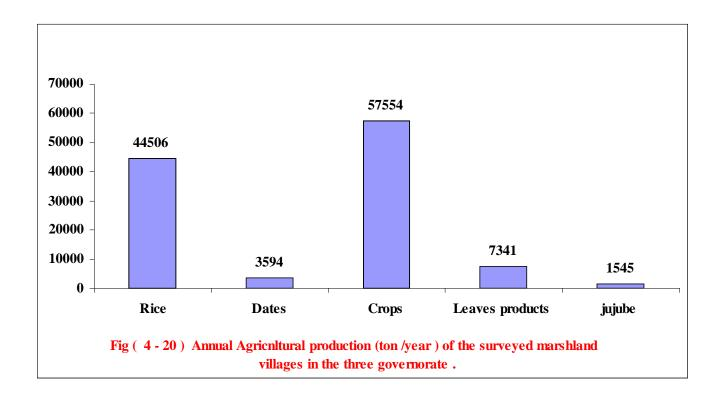


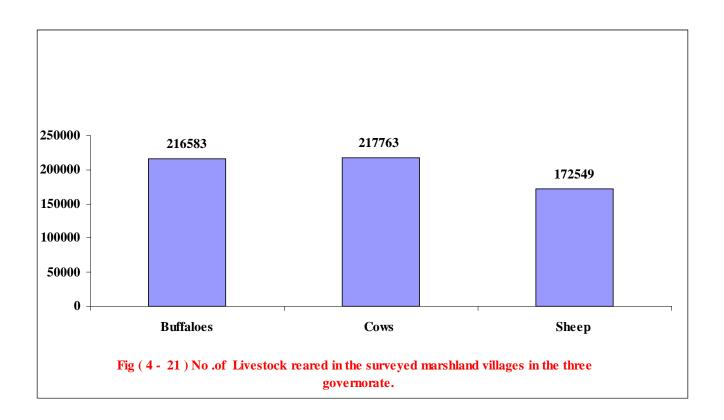


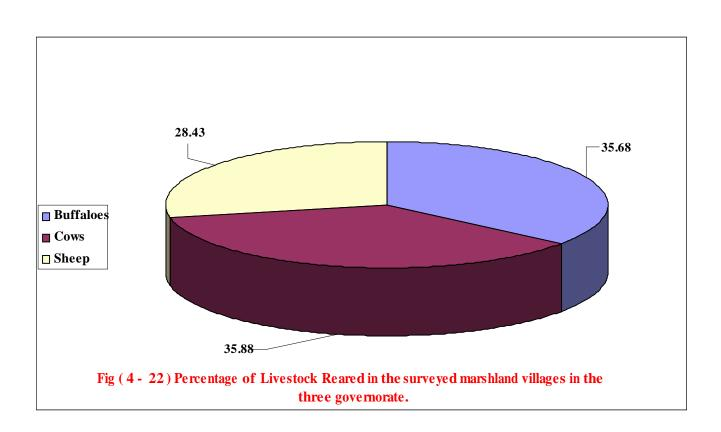


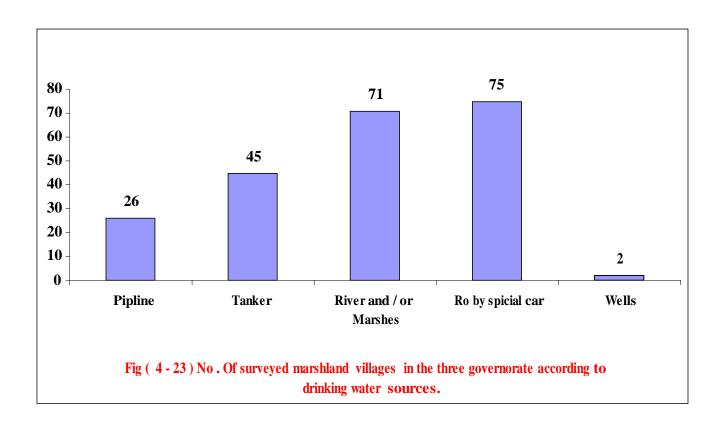


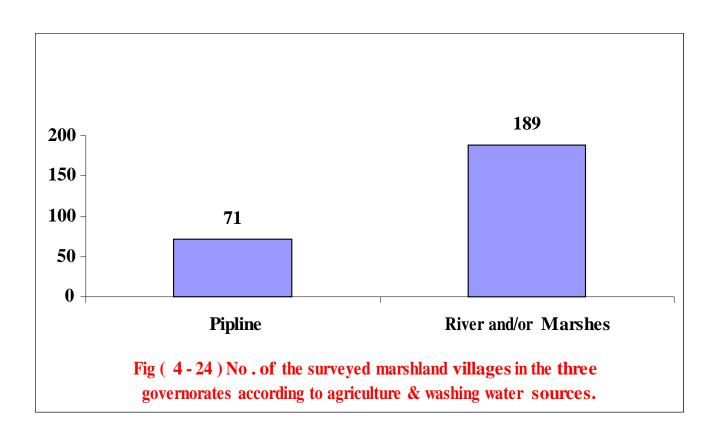
 $\begin{tabular}{ll} Fig ( \ 4 - 19 \ ) & Percentage of marshland villages population in the three governorate according to their Livelihood Activities. \end{tabular}$ 

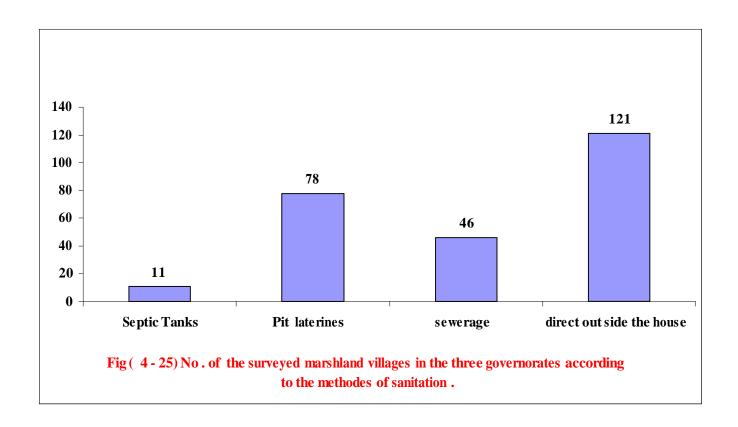


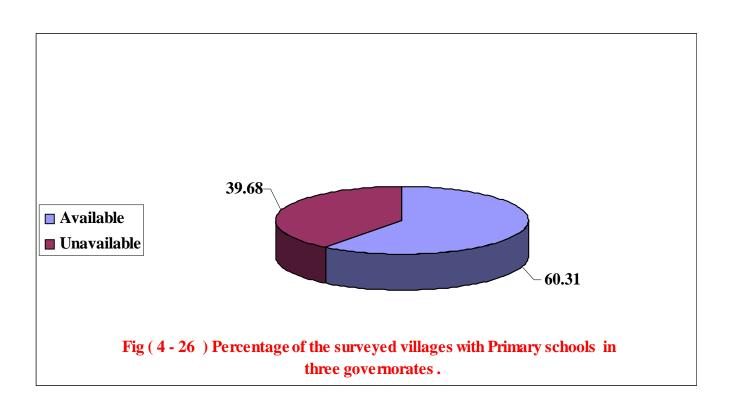


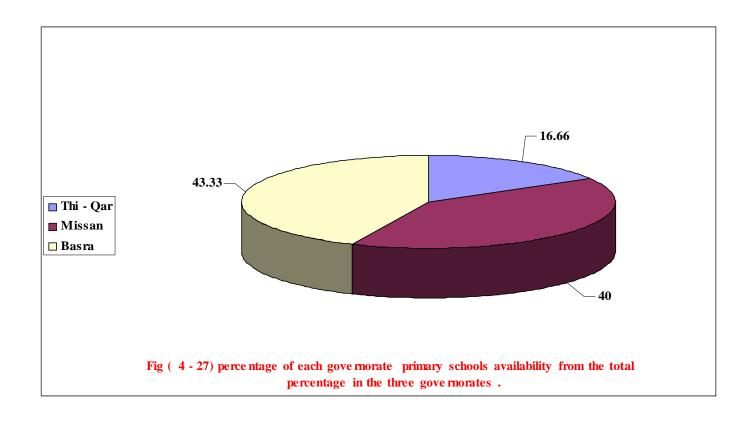


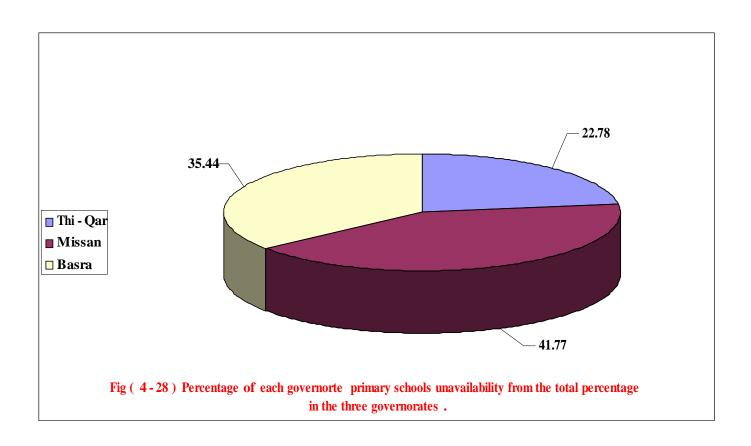


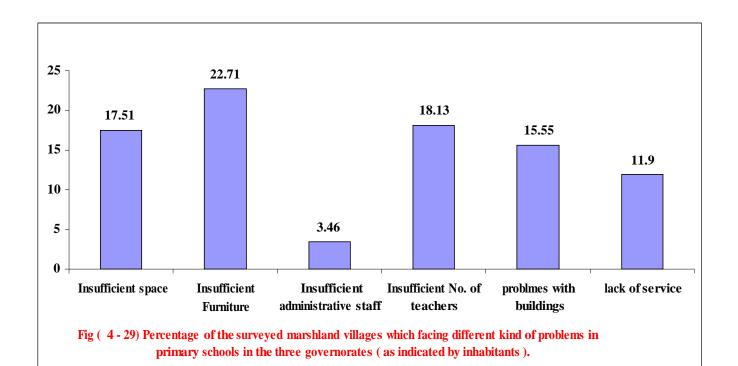


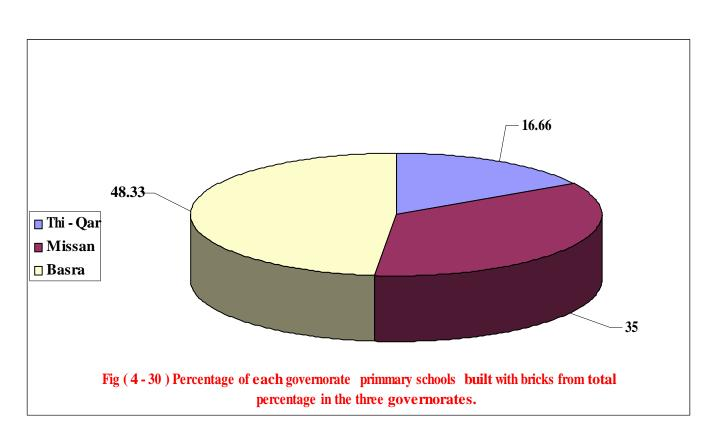


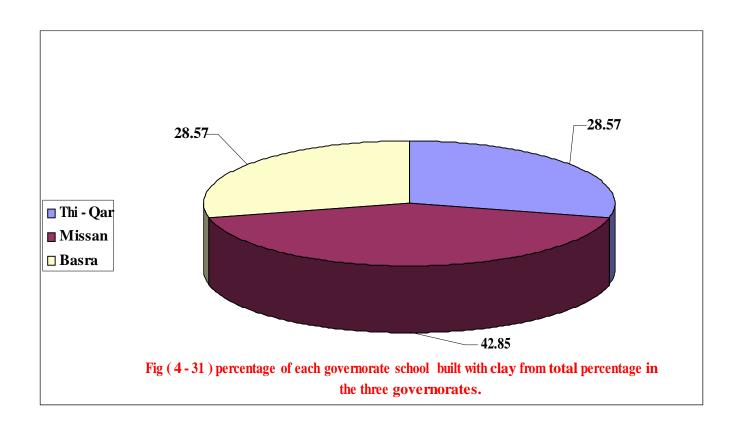


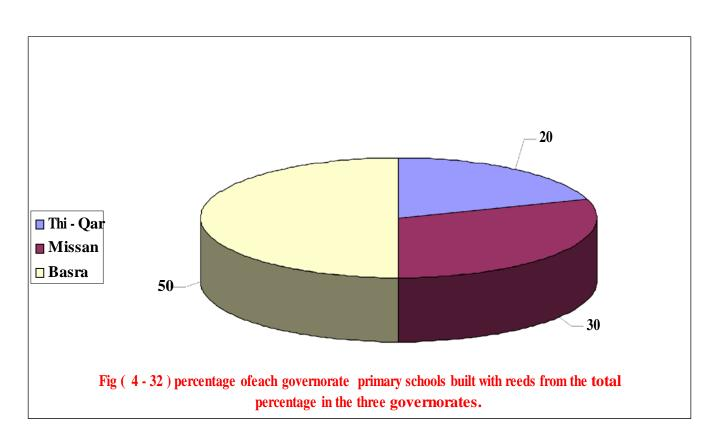


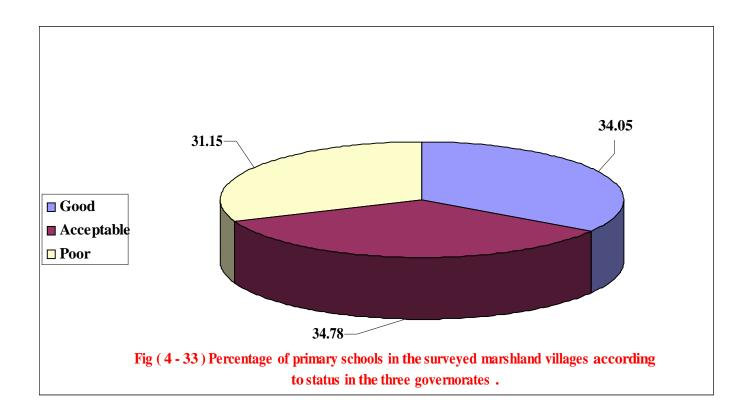


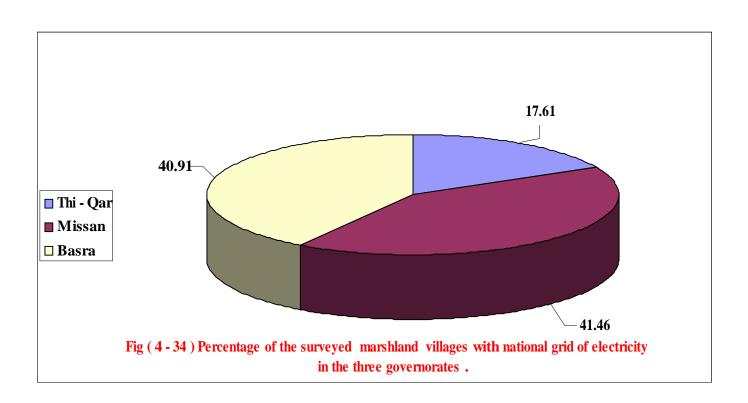


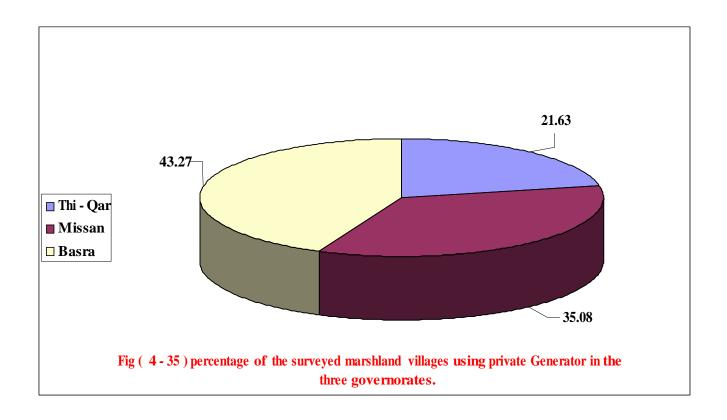


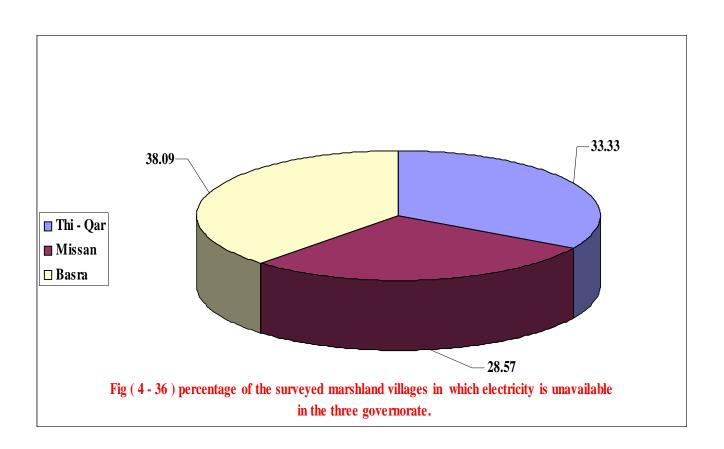


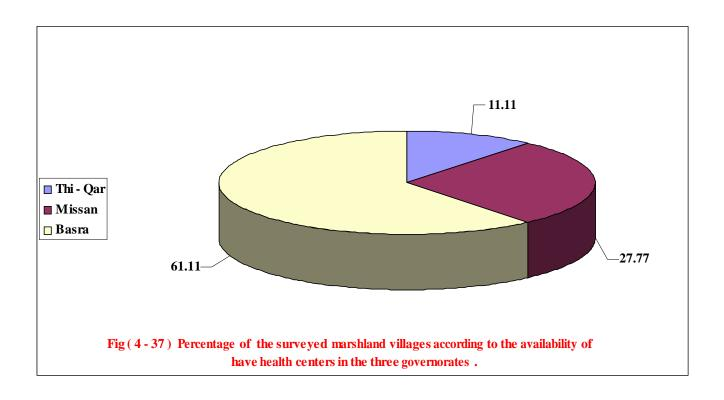


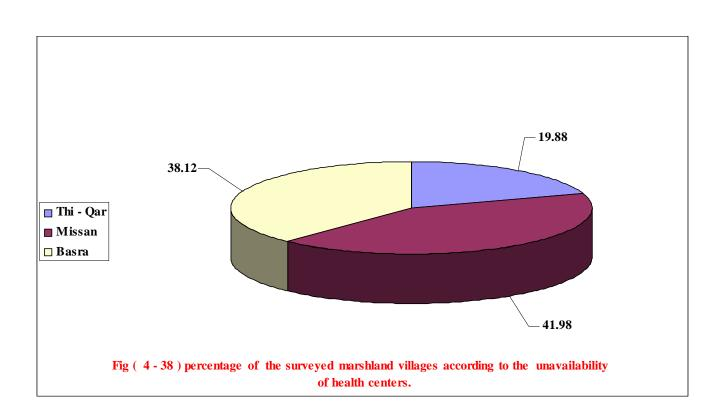


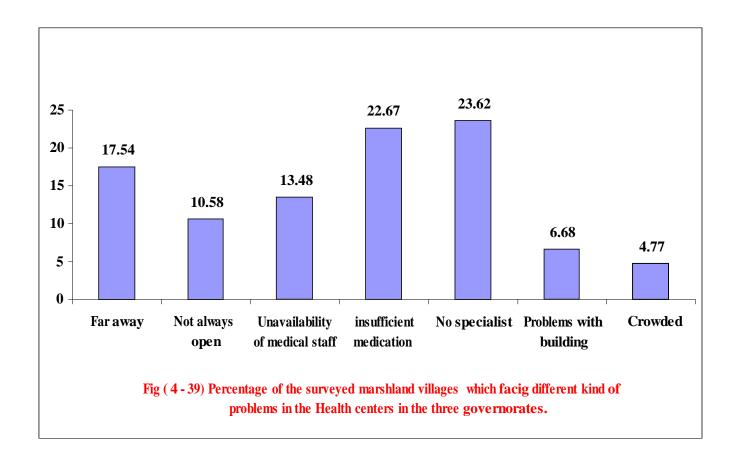












# 10.5 Discussion

## 10.5.1 Villages' Distribution According to Their Administrative Units:

## A. Governorates:

In this survey the marshland villages are distributed in three governorates in he south of Iraq in a total of (199) villages. (38) Villages of them are Situated in Thi-Qar governorate (Al-Chibayish district), (81) in Missan Governorate, and (80) in Basrah governorate. (Table 4-1)

### B. Districts:

This study covers (7) districts. In Thi-Qar governorate only Al-Chibayish District is chosen including (38) villages. In Missan governorate three Districts are chosen: Al-Meimuna including (37) villages, Al-Majer, Including (32) villages, and Qalat Salih including (12) villages. As For Basrah governorate three districts are chosen which Al-Qurna is including (34) villages, Al-medeana including (31) villages, and Al-Basra District including (15) villages. (Table 4-2)

## C. Districts Centrals and Sub-districts:

If these (199) villages are distributed according to their secondaryAdministrative units they will be: (20) in Al-Chibayish district center, (16) In Al-Fihood sub-district, (2) in Al-Hammar sub-district. All these units are located in Al-Chibayish district in Thi-Qar governorate. In Missan Governorate (21) villages are located in Al-Meimuna district center, (16) in Al-Salam sub-district, (6) in Al-Majer district central, (14) in Al-Adeel sub-district, (12) in Al-Uzeir sub-district. In Basrah governorate There are (5) villages in Al-Qurna district center, (15) in Al-Thegear sub-District, (14) in al-Medeana district center, (11) in Al-Haweer, (6) in Talha, (14) in Al-Deer sub-district, and finally (15) villages in Al-Hartha sub-District. (Table 4-3)

# 10.5.2 Villages' Locations in the Marshes:

Three locations are specified to the villages according to their geographical Location in the marshlands:

- **A. Deep**: refers to villages in the far depth of the marshes which are (7) Distributed as (4) in Thi-Qar and (3) in Basrah.
- **B. Borders**: refers to the villages on the banks of the marshes including (108) Villages distributes as (31) in Thi-Qar, (38) in Missan and (39) in Basrah.
- **C. Outskirts**: is for the villages not that close to the marshes including (84) Villages distributed as (3) in Thi-Qar, (43) in Missan and (38) Basrah. Table (4-4).

### **10.5.3 Floods Occurrence:**

- **A.** (5) Villages flood permanently. All are located in Al-Chibayish district in Thi-Qar governorate.
- **B.** (33) Villages flood seasonally: (12) in Thi-Qar, (9) in Missan and (12) in Basrah.
- C. (131) Villages only sometimes flood: (16) in Thi-Qar, (68) in Missan and (47) In Basrah.
- D. (30) Villages never flood: (5) in Thi-Qar, (4) in Missan and (21) in Basrah. Table (4-5).

## 10.5.4 Villages' existence before Drying Year 1993:

- **A.** (185) Villages of those surveyed were exsisted before 1993 distributed as (30) in Thi-Qar, (80) in Missan, and (75) in Basrah.
- **B.** (14) Villages from the total number surveyed were not exsisted in the marshes before drying distributed as (8) in Thi-Qar, one in Missan, and (5) in Basrah. Table (4-6)

#### 10.5.5 Main Landmarks:

- **A.** (57) Villages have distinguished landmarks related to religion as shrines or holly places and mosques. These distributed as (14) in Thi-Qar, (21) in Missan, and (22) in Basrah.
- **B.** The other kind of landmarks is historical; this is available in (33) villages distributed as (14) in Missan and (19) in Basrah.
- C. Al-Mutheef has been added as a distinguished landmark in the villages of the study as it gains a real moral value by the countryside inhabitants and all the traditional societies in general. This gathered the highest number of villages in a total of (93) distributed as (13) in Thi-Qar, (41) in Missan, and (39) in Basrah.
- D. Other kinds of landmarks such as schools, bridges or governmental buildings ...etc. are available in the villages under study. (12) Villages have such landmarks distributed as (12) in Thi-Qar, (11) in Missan, and (13) in Basrah .Table (4.7)



## 10.5.6 Negative Effects of Previous Regime Policies:

Four kinds of negative effects have been specified in the marshland villages due to the brute policies of the last regime which are:

- **A.** Destruction: (73) villages are effected with this kind distributed as (19) in Thi-Qar, (24) in Missan, and (30) in Basrah
- **B.** Bombing: (32) villages are effected with this kind distributed as (3) in Thi-Qar, (16) in Missan, and (4) in Basrah.
- C. Displacement: This is the most common effect which hurt most of the villages under survey in a total of (163) distributed as (37) in Thi-Qar, (64) in Missan, and (62) in Basrah.

**D.** The fourth kind of effects is "Burning "covered (3) villages in Thi-Qar, (4) in Missan, and one in Basrah. Table (4-8)



## 10.5.7 Population:

- **A.** Total Marshes Population: The total population in the villages that had been surveyed is (346291) including the three geographical classifications: deep, borders, and outskirts distributed as (53853) in Thi-Qar, (119415) in Missan, and (173023) in Basrah.
- **B.** .Displacement: A total of (189697) were displaced from the population of the marshland villages surveyed in this study only, distributed as (31287) in Thi-Qar, (121520) in Missan, and (36890) in Basrah. Table (4-9)
- C. Returnees up to 2006: The number of people who returned to the villages under survey up to 2006 is (111633) from the total number of the population who left after 1993. These returnees are (15773) in Thi-Qar, (58.320) in Missan, and (37540) in Basrah
- **D.** .Al-Wafideen: These are the people who reside in the present time in villages other than their original ones. They are (6812) in Thi-Qar, (2348) in Missan, and (5605) in Basrah. The total will be (14765). Table (4-9).
- **E.** Percentage of Marshland Population in their Administrative Units: The total number of population the sixteen administrative units under study in the three governorates is (1093686) including the marshland population (346291) which forms a percentage of (31.66 %). In Thi-Qar the population of the three administrative units is (86.191) including the marshland population which is (53853). In Missan the population of the six administrative units is (291843) including the population of the marshlands which is (119415). In Basra the population of the seven administrative units studied is (715653) including the population of the marshlands which is (173023). Table (4-10).
- **F.** Distribution of the Marshes Population in the Administrative Units: The marshes population in Al-Chibayish district is (24613) from a total of (36625) in a percentage of (67.20%), in Al-Fihood (22240) from a total of (41537) in a percentage of (53.54%), in Al-Hammar (7000) from a total of (8029) and a percentage of (87.18%), in Al-Meimuna (23450) from a total of (58730) in a percentage of (39.92%), in Al-Salam (15200) from a total of (38167) in a percentage of (39.82%), in Al-Majer (5695) from a total of (87430) in a percentage of (6.51%), in Al-Adeel (11590) from a total of (36840) in a percentage of (31.46%), in Al-Kheir (46470) from a total of (47425) in a percentage of (97.98%),

in Al-Uzeir (16690) from a total of (35250) in a percentage of (47.34%), in Al-Qurna (13450) from a total of (110100) in a percentage of (12.21%)., in Al-theger (32790) from a total of (40220) in a percentage of (81.52%), in Al-Medeana (35425) from a total of (126400) in a percentage of (28.02%), in Al-Haweer (25950) from a total of (81500) in a percentage of (32.23%), in Talha 19300) from a total of (42220) in a percentage of (45.71%), in Al-Deer (33030) from a total of (80200) in a percentage of (41.18%), Al-Hartha (13078) from a total of (235013) in a percentage of (5.95%). Table (4-11).

### 10.5.8 Families and the Housing Units:

- **A.** The total number of the housing units in marshes is (38260) including (18712) unit built of reeds. In Thi-Qar the total is (6722) units including (3248) built of reeds in a percentage of (48.31%). In Missan the total is (14815) units including (8682) built of reeds in a percentage of (45.77%). In Basrah the total is (16723) units including (8682) built of reeds in a percentage of (51.91%).
- **B.** The total number of families in the marshes is (72599) distributed as (13168) in Thi-Qar, (25647) in Missan, and (33784) in Basrah. The average is (1.89) family in each housing unit. Table (4-13).



## 10.5.9 Livelihood Activities:

There are five main living activities done by the population of the marshes: agriculture, fishing, livestock, crafts, commerce, in addition to other activities.

## A. Agriculture:

This is conducted by only (5 %) of the population in the marshes. In Missan the number is higher (90%) whereas in Basrah they are (57.37%). The average is (50.79%) with a standard deviation of (30.16). Table (4-14).

## B.Fishing:

The intention here is the activity of obtaining fishes from water as the population conduct another activity which is hunting birds. In Thi-Qar (35%) of the marshes population perform fishing, in Missan (20%), and in Basrah (31.68%). The average is (28.89%) with a standard deviation of (6.43). Table (4-14).

### C. Livestock:

The percentage of this activity in Thi-Qar is (18.44%), in Missan (94%) and in Basrah (84.46%). The average is (65.63%) with a standard deviation of (19.67).

### D .Crafts and Manual Industries:

In Thi-Qar marshes the percentage of population performing this activity is (7.10%), in Missan (0.28%), and in Basrah (8.5%). The average is (8.62%) with a standard deviation of (7.51).

### E .Commerce :

In Thi-Qar the percentage is (4.36%), in Missan (0.23%), and in Basrah (3.75%). The average is (2.78%) with a standard deviation of (1.82). As for the other activities and crafts they form (2.34%) in Thi-Qar, (5.97%) In Missan, and (6.07%) in Basrah. The average is (4.79%) with a standard Deviation of (1.73). Table (4-14).



## 10.5.10 Agriculture Products:

There are five agricultural productions in the marshes of the study which are: rice, dates, crops, leaves products and pear (Nabk).

- A. Rice: The annual rice production in the marshes of Thi-Qar is (35) ton, in Missan (44046) ton, and in Basra (425) ton. The Total is (44506) ton.
- **B.** Dates: The annual production of dates in Thi-Qar is (375.5) ton, in Missan (1495) ton, and in Basra (1722.5) ton. The total is (3594) ton.
- C. Crops: These include wheat, barley, and corn. Their annual production is (585) ton in Thi-Qar, (54299.5) in Missan, and (2739.5) in Basrah. The Total is (57554) ton
- D. Vegetables: The annual production is (95) ton in Thi-Qar, (95) ton in Missan, and (7201) ton in Basrah. The total annual production is (7341) ton.
- **E.** Pear (Nabk): It is one of agriculture productions in Basrah. The total annual Production in this governorate is (1545) ton.


F. Total Production: The total annual production of all the agricultural crops in the marshes of Thi-Qar is (1090.5) ton, in Missan (99816.5) ton, and in Basrah (114540) ton. Table (4-15).

#### **10.5.11** Livestock.

There is an important and big wealth of livestock in the marshes. It includes Buffaloes, Cows, and Sheep. The total number is (606885) including (216583) buffaloes, (217763) cows, and (172539) sheep.

- **A.** Buffaloes: Buffalo is considered one of the most important animals reared in the marshes for many reasons, the most important of which is that this Animal can condition itself to the environment of the marshes. The number in Thi-Qar is (20441), in Missan (80267), and in Basrah (115875).
- **B.** Cows: This animals has the second importance but it noticeably spread in the Marshes after parts of these marshes had changed to adopt agriculture Because it had obtained reasonable quantities of water since 2000 particularly In Missan. The total number of this animal in the marshes of Thi-Qar is (13433), in Missan (112665), and in Basrah (91665). The total is (217763).
- C. Sheep: In Thi-Qar there are (12439) sheep, in Missan (112560), and in Basrah (47540). The total number is (172539).
- **D.** Total of Animals: The total number of the three above kinds of animals in Thi-Qar is (46313), in Missan (305492), and in Basrah (255080). Table (4-16).





## 10.5.12 Water Sources:

The majority of the marshes population suffers from a serious shortage of drinking water. The two rivers Euphrates and Tigress pass through the two governorates Thi-Qar and Missan but their water is non-drinkable. This also affects Basrah which is situated on the head of a triangle of which Thi-Qar and Missan are its ribs.

- A. Pipelines: Only 26 villages use pipelines out of all the villages in the marshlands. In Thi-Qar there are (7), in Missan (14) and in Basrah (5).
- B. Tankers: There transport the drinking water to (33) villages in the marshes of Thi-Qar and (12) of Basrah, but this source roughly unavailable in Missan.
- C. The River / Marsh: A high rate of marsh population finds itself bound to use the river or the marsh as a water source although the water is undrinkable due to its high salt, turbidity and the high rate of waste in it. In Thi-Qar (5) villages use the water of a river or a marsh as drinking water, in Missan (61) villages, and in Basrah (5) villages.
- D. RO Stations: In a lot of areas in the south of Iraq RO stations have been installed but marsh populations are still without such source because these stations are installed in very far civilian areas. Still, in Thi-Qar (6) villages directly make use of such stations because they are near. (7) Villages in Missan and (62) villages in Basrah use their private cars to fetch the water from such stations. There are only two villages in Missan which are bound to use wells.
- E. Washing Water: There are two ways for washing, the first which is the use of the pipelines is followed by (14) villages in Thi-Qar, (13) in Missan, and (44) in Basrah; the second which is the use of the river or the marsh is followed by (34) villages in Thi-Qar, (77) in Missan, and (78) in Basrah.



### 10.5.13 Sanitation Methods:

In most of the villages primary methods of sanitation are used. Tanks are used only in one village in Thi-Qar, another village in Missan, and (8) in Basrah. As for those who use the open air (No WC) they are (11) villages in Thi-Qar, (40) villages in Missan, and (27) villages in Basra. The third method is the use of digs in (15) villages in Thi-Qar, (14) in Missan, and (17) in Basrah. The fourth method is the use of direct sewerage outside the house found in (12) villages in Thi-Qar, (65) in Missan, and (44) in Basrah.



## 10.5.14 Primary Schools:

Most of the village suffers from the unavailability of schools or the far situation of the school from the village. This continuously encouraged the high rate of illiteracy in population particularly between children and the young. This also has led to social backwardness in all its aspects such as health, environmental, economical, and cultural.

## A. Villages with Primary Schools:

In Thi-Qar there are (20) villages having (24) primary schools as some have More than one. In Missan there are (48) villages with one school in each. In Basrah there are (52) villages having (66) schools. The populations of the other villages are bound to walk long distances between (3-7) km to reach a nearest school. (Table 4-20).

#### **B.** Classrooms:

In the marshes of Thi-Qar there are (24) schools having (152) classes. In Missan (48) schools having (269) classes, whereas in Basrah there are (66) Schools having (528) classes. Table (4-20).

## **C.** Pupils and Teachers:

In the marshes of Thi-Qar there are (4180) pupils, in Missan (6266), and in Basrah (18655) pupils. As for teachers there are (285) in Thi-Qar Marshes, (348) in Missan, and (759) teachers in Basrah. Table (4-19). The percentage of the villages with no primary schools to those with Primary schools is (47.36%) in Thi-Qar, (40.74%) in Missan, and inBasrah. (35%). Table (4-20).



# 10.5.15 Main Problems of Marsh Population with Schools:

There are complicated problems facing the population in the marshes related to the primary schools. Seven problems are specified which are:

- A. Far situation of the school: (58) villages out of the total number of Marshland villages suffer from this problem forming a percentage of (10.62%) from the total number of the problems. These are distributed as (11) Villages in Thi-Qar, (30) in Missan, and (17) villages in Basrah.
- **B.** Inadequate Space: (69) villages suffer from this problem in a percentage of (17.50%) from the total number of the problems. These are distributed as (25) villages in Thi-Qar, (27) in Missan, and (44) villages in Basrah.
- C. Inadequate Furniture: (124) villages suffer from this problem in a Percentage of (22.71%) from the total number of problems. These are Distributed as (25) villages in Thi-Qar, (46) in Missan, and (53) villages in Basrah.

- **D.** Inadequate Administrative Staff: This is the least effective problem as not More than (19) villages suffer from it. These are distributed (10) villages In Thi-Qar, (8) in Missan, and only one village in Basrah. The percentage of this problem is (3.47%).
- **E.** Inadequate Number of Teachers: (99) villages suffer from this problem in a percentage of (18.13%) distributed as (14) villages in Thi-Qar, (43) in Missan and (42) villages in Basrah.
- **F.** Problems with School Buildings: (85) villages suffer from this problem in a percentage of (15.56%) distributed as (16) villages in Thi-Qar, (41) in Missan, and (28) in Basrah.
- **G.** Lack of Service: (65) villages suffer from this problem distributed as (13) Villages in Thi-Qar, (26) in Missan, (26) villages in Basrah. This problem Forms a percentage of (11.90%).



## 10.5.16 Important Facts about Primary Schools:

A group of important facts have been specified and deduced in the subject of the primary schools in the marshlands. These can be summarized as follows:

- **A.** Rate of schools in villages: in Thi-Qar the rate is (0.63) school for each village, in Missan (0.59), in Basrah (0.82) school for each village. The average is (0.68) with a standard deviation of (0.10). Table (4-22).
- **B.** Average of classes for each school: in Thi-Qar this average is (6.33), in Missan (5.60), and in Basrah (8). The average of all the three is (6.64) with A standard deviation (3.77). Table (4-22).
- C. Average of pupils for each school: in Thi-Qar this a average is (174.16) pupils in each school, in Missan (130.54), and in Basrah (282.05). The average is (196) pupils in each school with a standard deviation of (63.96). Table (4-22).
- **D.** Average of teachers for each school: the average of the number of teachers in each school in the marshes is (10.20) distributed as (11.87) in Thi-Qar, (7.25) in Missan, and (11.5) in Basrah with a standard deviation of (3.62). Table (4-22).
- **E.** Average of pupils for each class: the general average is (28.7) distributed as (27.51) in Thi-Qar, (23.31) in Missan, and (35.33) in Basrah with a Standard deviation of (4.48). Table (4-22).
- **F.** Average of teachers for pupils: the general average is one teacher for each (19) Pupils. This average is distributed as (14.66) in Thi-Qar, (18) in Missan, and (24.57) in Basrah with a standard deviation of (4.11). Table (4-22).



10.5.17 Schools Present State and Their Construction Materials :

Four kinds of materials that are used in the buildings of the primary schools have been specified: bricks, clay, reeds, and caravans. As for the schools present states three cases are specified which are good, acceptable, and poor.

- **A.** There are (24) primary schools in the marshes of Thi-Qar, (20) schools of them are built of bricks, (2) with clay, and (2) of reeds .In Missan (42) schools are built of bricks, (3) of clay, and (3) of reeds. In Basrah (58) schools are of bricks, (2) of clay, (5) of reeds, and only one is a caravan. Table (4-23).
- B. (15) Schools of the marshes in Thi-Qar are in a good state, (3) acceptable, and (6) poor. In Missan (16) are in a good state, (8) acceptable, (24) poor. In Basrah (16) schools are in a good state, (37) acceptable, (31) poor. Table (4-23).



## **10.5.18** Electricity:

One of the serious problems that the marshes population suffers from is the lack of electricity. The stations are too old and the wiring is too bad. Therefore, there is either no electricity at all or very long time of cutting electricity supply.

- **A.** In Thi-Qar marshes there are (7) villages which are not connected with the Electric net out of the total (38) villages .In Missan (6) villages only out of (81) are not connected to the electric net. In Basrah (8) villages out of (80) are not connected to the electric net.
- **B.** Most of marshes population are bound to keep small generators with (3) KV to get at least (5) Amp. In Thi-Qar these generators are common in (37) villages, in Missan (60), and (74) villages in Basrah.



## 10.5.19 Health:

- A. Health Centers: Out of (38) villages in Thi-Qar only (2) villages have health centers. In Missan (5) villages out of (81), in Basrah (11) out of (80) villages. The percentage of the villages that have health centers do not exceed (9.04%) whereas the percentage of the villages with no health centers is (90.95%). The total number of the villages having health centers is (18) whereas (181) villages do not have . Table (4-25).
- B. Hospitals: The marshland population makes use of the services of hospitals available in the districts' centrals. In Thi-Qar there is Al-Chibayish hospital that can be used by the population of the villages administratively following this district and Al-fihood and Al-Hammar sub-districts. In Missan there is Al-Majer hospital used by the villages administratively following the district central and the two sub-districts: Al-Adeel and Al-Kheir; also, Al-Meimuna hospital used by the villages following this district in addition to Al-Salam sub-district; as for Al-Uzeir sub-district its population use the public hospital in Qalat Salih. Table (4-26).
- C. Sharing other beneficiaries: The population of the marshes do not only lack an adequate number of health centers but also they share the centers in the urban areas in (3) centers

- in Thi-Qar, (5) in Missan, and (9) in Basrah. They also share collectively with the centers in the district centrals. Table (4-26).
- D. Total Number of Hospitals and Health Centers: In Thi-Qar marshes (5) health centers and one hospital used by (38) villages with a population of (53.853) in addition to the population from urban areas which are administratively in the same units .such as Al-Chibayish, Al-Fihood, and Al-Hammar which include (32.388) urban population. In Missan the population of the (81) villages of a total (119.415) share the health services in (10) centers and and two hospitals in the urban areas of Al-Majer, Al-meimuna, Al-Salam, Al-Kheir, Al-Adeel, and Al-Uzeir with a total population of (172.427). In Basrah the population of the (80) villages of a total (173.023) share health services in (20) centers and two hospitals with the urban areas of Al-Qurna, Al-Medeana, Al-Theger, Al-Haweer, Talha, Al-Deer, and Al-Hartha; the total population of these districts and sub-districts is (542.630). Table (4-26).
- E. Rate of Doctors for Population: As mentioned above marsh population shares the other urban districts and sub-districts in other administrative units included in this study. Generally there is a serious shortage in the number of doctors & especially specialists. In Thi-Qar the rate is one doctor for each (9576) person. In Missan (one doctor for (12160) person, and in Basrah one doctor for each (8519) person in an average of one doctor for (10085) person in all the sixteen administrative units included in the study in the three governorates (Thi-Qar, Missan, Basrah). Table (4-26).
- F. Serious problems with Health Centers and Hospitals:
  - 1- Too Far Health Center: (31) villages in Thi-Qar, (71) villages in Missan, and (75) villages in Basrah expressed their suffering from this problem. The total is (147) villages out of the (199) villages in the marshes; the percentage is (37%) whereas this problem forms a percentage of (17.54%) from all the problems specified. Table (4-28).
  - 2- The Center Is Not Always Open: The villages suffering from this problem is (91) distributed as (3) in Thi-Qar, (36) in Missan, and (52) in Basrah. These villages form (45.72%) from the total number of villages. These problem forms (10.58%) from all the problems.
  - 3- Inadequacy of the Medical Staff: this is a big problem expressed by (58.29%) of the villages. The total number of villages suffering from this problem is (116) distributed as (26) in Thi-Qar, (29) villages in Missan, and (61) in Basrah. These problem forms (13.84%) from all the problems specified. Table (4-28).
  - **4-** Lack of Medication: (190) villages suffer from this problem forming a percentage of (95.47%) distributed as (38) villages in Thi-Qar, (75) in Missan, (77) in Basrah. These problem forms (22.67%) from all the problems. Table (4-28).
  - 5- No Specialists: This is the biggest of all the problems with a percentage of (99.49%) from all the villages, the total number of the villages suffering from this problem is (198) villages distributed as (38) in Thi-Qar, (81) in Missan, and (79) in Basrah. This problem forms (23.62%) from all the problems specified .Table (4-28)
  - 6- Problems with the Buildings of Health Centers: (19) villages suffer from this problem in Missan and (37) villages in Basrah with a percentage of (28.14%). This problem forms a percentage of (6.68%) from all the problems. Table (4-28).

Crowed: the centers are always over-crowded. The highest rate of this problem is in thi-Qar in (35) villages whereas (5) villages in Missan suffer from this problem but this is not available in Basrah. These problem forms (4.77%) from all the problems pecified Table (4-28).

## 11. Data Analysis:

## 11.1 Geographical Distribution of Surveyed Villages:

The locations of surveyed villages are classified according to administrative units, namely governorate, district and sub-district. The villages are also classified according to their location in the marshlands, namely "deep", "border" and 'outskirts" as defined in this study. Characteristics of these villages differ very much, with implications in providing basic services to these villages. When interpreting and utilizing the results of this study, following limitations shall be taken into account:

- A. This study covered the villages in the central and middle marshes and did not cover all the villages in the "old marshlands" (refer Figure Location Map of Surveyed Villages).
- B. Most of the surveyed villages (192 out of 199) are classified as either "border" or "outskirts" villages and were in existence for a long time. Their relation and reliance on the marshland ecosystem differs when compared to "deep" villages that were once populated by "Al-Midan" or "Marshland Arabs". The lifestyle in "deep" villages depends greatly on the marshland environment and is generally identified as traditional life in the marshlands.
- C. The fact that there are only a few (7 out of 199) "deep" villages where the inhabitants have returned and thus are surveyed indicates that there is still a large number of "deep" villages that disappeared after 1993 to which inhabitants have not yet returned. Reasons for inhabitants not returning to their "deep" villages could be as follows:
  - i. A large number of people who were displaced after 1993 have been living in neighboring countries, and in urban centers and towns within Iraq for more than a decade. During this period, they may have adjusted to their new environment and may have formed their own lifestyle that is somewhere between the "traditional life in marshlands" and the urban lifestyle.
  - ii. The majority of those displaced who have returned after 2003 are those who have been forced to leave marshlands in search of green areas in the middle or western part of Iraq. However, violence prevailed in the areas where they have moved, and the displaced persons have decided to return to the marshlands to the "border" or "outskirts" villages instead of "deep" villages to continue farming.
- D. Considering (C) above, there are many "deep" villages to which original inhabitants have not returned to reestablish the village, and therefore are not identified and investigated in this study. There are many such villages in existence prior to 1993 and still the original inhabitants have not returned. Therefore, results on "percentage of returnees up to 2006" and "displaced after 1993" should be treated with caution as these values are based on the number of villages that were in existence as of June 2006 where inhabitants have returned. The reasons for the inhabitants not returning to their original villages can be summarized as follows:

As mentioned in (C) above, many of these displaced have formed their own social, economic, cultural system of life in their new habitats, i.e. in neighboring countries or urban centers or districts of the three governorates in Iraq. With the changes that were taking place in the socio-cultural environment in Iraq and particularly in the south of Iraq during the 1990s, these villagers may have gradually adjusted to their new environments. Such changes also have caused some problems to emerge in all aspects of social structure (cultural, economic, ecological, kinship etc.) for the host societies as well as to those displaced from the marshland. Manifestations of such problems and lack of harmony between the two societies are very clear at present, even after more than one decade.

E. The concept of "Restoration of Marshlands" has been mainly referred to or identified with the re-flooding of dried areas of the original marshlands. Targeted efforts to encourage the

original inhabitants to return have been inadequate. Basic facilities such as education, health, water, sanitation etc. are still lacking in the marshland villages. The analysis of the current situation is as follows:

- To date, most of the efforts on restoration of marshlands are by the Ministry of Water Resources, Ministry of Environment and Ministry of Municipalities and Public Works, local authorities and supported by United Nations agencies as well as bilateral aid agencies and NGOs. Most of the support has concentrated on the water management and environmental aspects.
- ii. There has been an absence of involvement of ministries related to socio-cultural aspects in the marshland restoration process. Such involvement needs to be mobilized.
- iii. There is an enormous need to support all aspects of marshland restoration while the actual assistance received so far to implement on-the-ground measures is *very small*. Inadequate availability of basic services such as education, health, water, sanitation etc. in the marshland villages impede the return of displaced inhabitants who have adopted and are used to the lifestyle in the urban centers.
- iv. To create an enabling environment for the return of original inhabitants, a long-time span is necessary. Consensus needs to be built among stakeholders on the marshland restoration process, resources needs to be mobilized nationally, locally and internationally and delivery of basic services that are seriously lacking need to be improved. These efforts need to be carried out with full participation of social and cultural experts and with incorporation of social aspects, including socio-economic and cultural issues that are specific for the marsh inhabitants. Lessons during the last four years need to be utilized for realistic planning.

## 11.2 Landmarks in the surveyed villages

A lot of the distinguished mark lands in the villages and that are referred to in this study to the traditional culture of the local inhabitants. For instance, the religious marks, which form 26%, refer to the psychological reassurance they provide. These religious marks take a form of small buildings surrounding a place where a body of a dead well-known and respectable person was washed. With the course of time this place come to be a spiritual site with great numbers of visitors particularly women (the most illiterate and mind-prosecuted class in marsh societies). They ask these souls in these places to gain something like healing a patient, fulfilling a need, marrying a lover ....etc.

As for the historical mark lands they refer to the richness of these areas in respect of ancient sites that had been resided by ancient civilizations population (Sumerians, Acadians, Islamic, Abassic). Al-Mutheef has particular importance and the highest rate of 43%; it has a cultural importance for marsh population and the surrounding areas referring to the origin of these Arab societies as Al-Mutheef is part of their (Arabic) folklore particularly of the "Bedouin" whose hard environment had forced them to host their guests resorting to them when they lose all ways ahead.

## 11.3 Effects of the previous Regime policies on these villages:

No doubt dictatorship policies in Iraq have hurt all the sectors of the Iraqi society and its demographic, economic, cultural, and social structure. It is worth mentioning that the three south governorates of Iraq are the parts that are the most negatively effected and the worst; the marshes and the surrounding areas in these governorates had the greatest damage and destruction. Through this study it is noticeable that 27.34 % of these villages were prone to intentional destruction by working on the land, house destruction, and stopping all life requirements. Destruction of houses by bombs

forms 8.61%. Displacement is 61% which means the inhabitants were force to leave their houses and villages to reside in some other places. Burning the house is 3%. The effects are interrelated and can be found together in most cases, that's why most of the villages had suffered from more than one effect.

### 11.4 Demography:

Though the tables concerning population 4-9, 4-10, 4-11 & 4-12 a group of points can be limited:

- **A.** In this study the total of population of all the villages studied according to all the three classifications (deep, borders, outskirts) in the three governorates is 346.291 According to the primary statistics based on the data collection through the forms. This study has neglected other important points in relation to population such as age classes, rate of males and females, futility rate ...etc....These may hopefully be studied later in some other future studies.
- **B.** The villages surveyed are 191. Part of the population in these villages reside in districts and sub-districts but another part lives in urban areas in which the get reasonable municipality services. It is difficult to separate these parts that share the same administrative unit and have social and economic relations and also share some governmental services like hospitals, health centers, schools, electricity ...etc.
- **C.** There are great differences between the rates of marshes population to the urban population in the three governorates: in Thi-Qar 63%, in Missan 41%, and in Basrah 24%. This is because:
  - 1. The areas east of Tigress in Basrah and Missan had been effected by the Iraqi-Iranian war (1980-1988), as a result, the population of these areas came to get used to and to confirm with the new life after their displacement from their original residences in these areas for a period of 25 years.
  - 2. Some of the villages in Thi-Qar and Basrah marshes had left the marshlands in the seventies of the last century due to the floods in his area. These floods had also been a result of the dams surrounded the oil wells which did not allow the marsh waters to flow naturally as it had the case been before. The last of these floods was in the spring of 1988.
  - 3. According to A & B above, the topographic changes in east tigress marshes in Missan and Basrah had preceded the changes in the other marshes (the middle marshes) which are situated between the right of Tigress and the left of Euphrates or Al-Hammar marshes, the southern part of which starts in the areas west Suq Al-Sheuyk in Thi-Qar governorate on the right side of Euphrates to the areas west of Al-Hartha in Basrah.
  - **4.** The military actions in east Euphrates marshes particularly between 1982 1984 had forced the population of the areas there to displace to new areas like :
    - **A.** The marshes in the right side of Tigress.
    - **B.** The large cities (Basrah, Missan, Baghdad outskirts)
    - C. Areas on both sides of Baghdad Basrah road.
  - **5.** The population of the villages referred to in 4 above had not suffered a lot from the changes undertaken in the marshes during 1991 to 1993 because most of these villages had settled in the dry areas far from the marshes tens of kilometers.
  - **6.** According to what has been mentioned so far , it can be easily deduced that Thi-Qar marshes had suffered more than the others in Missan and Basrah due to the following reasons :
    - **A.** The government had achieved some small water projects in east Tigress old marshes. These areas had also been dried before the others as mentioned above.
    - **B.** The government achieved Al-Ez River project which took the waters of all the rivers and small rivers branched from the east side of Tigress where it passes Al-Betra , Al-Meimuna , and Al-Salam areas then heading eastern south passing Al-Majar , Al-

Adeel, and Al-Keir and when it reaches to the lands near Al-Ez River (east Tigress) it changes its direction to the south in almost straight way passing Al-Thagear sub-district then to the west from Al-Qurna and to the east of Al-Haweer. This river participated a lot in drying the middle marshes since all the rivers and sub-rivers poured in it and the dams on both its sides prevent its water to go out. This river participated since the mid of the ninetieth in the settlement of the area surrounding it which gradually changed from marshes life style to countryside style.

### 11.5 Families and Housing Units:

The rate of the houses built of reeds and clay to the total houses in the villages under study clearly refers to the hard life circumstances of the inhabitants. This rate is related to all the returnees: after 1993 and particularly those returned after 2003. It also refers to the fact that these areas undergo no civil or economic change at the time when the developing programs which pictured the marshes as "paradise" are still going on paper only as improvement, restoring, construction ....etc programs.

It is a very rear case where we find only one family resides in a house, but two families or more use to live in one house that are usually of close kinship. The average of the numbers of a family is 4.08 in Thi-Qar, 4.05 in Missan, and 5.12 in Basrah. The general average for the three governorates is 4.61 members in each family which is acceptable according to the world standards. This also refers to the decomposing of the complex family and the extended family in the marshes though these two kinds are still available in the Iraqi countryside. This decomposing is also due to the hard and complex life circumstances the inhabitants lived and are living in now. The average number of family members in one house in Thi-Qar is 8; in Missan are 8 too, and in Basrah 10-34. The general average is 8.8. Family member in a house; this rate is unacceptable in a house built of reeds or clay with no more than 100 sqm yard.

## 11.6 Livelihood Activities:

This particular term is used instead of the "Economic Activities" because the activities practiced by marsh inhabitants are small living actions and not big economic processes. Main five activities are specified: Agriculture, Fishing, Livestock, Crafts Weal Industry, Commerce in addition to some other small activities.

Going over table 4-14 gives the reader an impression that there might be a mistake as the total rates in Thi-Qar is less than 100% whereas it is more than 100% in Basrah and Missan. This table is true and indicates some important facts:

- 1. Scarcity of living ways in Thi-Qar marsh villages, which led to the fact that the total rates of inhabitants practicing all the living activities is less than 73%. This explains the very worse economic condition, higher unemployment and rate of poverty in Thi-Qar marshes than Basrah and Missan marshes.
- 2. More living ways are available in Basrah and Missan villages to the extent that the same inhabitants might practice more than one activity at the same time, the case that helped to availability of more capital to be employed in growing more lands or in buying cars, equipments, and tools. As for water scarcity and in the marshes it is closely related to some issues:
- **A.** land projects that had been achieved by the Iraqi government in east Tigress marshes then in the right side of Tigress in Basrah and Missan, and Al-Ez River as mentines before.
- **B.** The difference in the quality of Tigress water in Missan areas down to Al-Qurna in Basrah from the areas in which Euphrates passes because of sweat nature of the first and the salty nature of the second because of its long route from Turkey through Syria and due to the dams and lakes built on it from the point in which it enters the Iraqi borders and also to the number of factories constructed on its banks for instance, before it reaches the countryside and the

marshes in Thi-Qar it passes through Al-Samawa salty area (150 KM west of Nassiriya ) and Electricity power station of Nassiriya also .

C. The previous Iraqi government regarded Thi-Qar marshes as war areas because they included the armed opposition groups which remained to the late nineties of the last century.

We specified the largest part of this analysis of livelihood activities to agriculture because we think that it is the most effective part in making the social and the cultural change. Agriculture makes population stick to their land and then stop immigrating. This will contribute in improving life styles, living, and education. Going over table (4-15) will make us feel of a great gap in the annual production quantities of rice, wheat, barley, dates and vegetables between Missan and Basrah on one hand and Thi-qar on the other. This is also attributed to the same reasons mentioned above.

### 11.7 Livestock:

This is related in quality and quantity with many factors like society education, spread of green areas and availability of water qualities. first a change has been specified in the agricultural activities of the marsh population as they grew some sorts that had not been grown before (before drying), we can also here specify another change when they bred other kinds of animals different from those common to them before drying which is almost solely "Buffalos"; there are now cows which had mainly been bred in countryside and sheep which had been mainly common in (semi-desert) areas which are situated in between the desert and the southern Euphrates banks.

These facts clearly refer to a transition and a real gradual change in the life nature of marsh population from "ma'adan" life style as being only Buffalos breeders to country life. This can be observed in Missan marshes (right side of Tigress) compared to Missan marshes (east of Tigress) which have not been part of this study. We already found that numbers of both cows and sheep are more than Buffalos in Missan marshes, the case which is quite strange for those who knew well the nature of marsh life in the past.

There is a proverb in the south of Iraq which is "A camel with ma'adan". This signifies the impossibility of breeding desert animals (sheep and camels) in the marsh environment but now we find these animals bred in this environment in great numbers. I believe that a change in the life of marsh population has taken place from "Midan" life style to "country" style; this is quite useful in changing most of their life manifestations towards more settlement which may lead to more innovation and more fruitful work.

## 11.8 Drinking Water Resources:

Water problem had started in Iraq to be complicated since almost three decades especially in the southern governorates of Iraq (Basrah, ThiQar, Missan) and in particular in their marshes where the water nature also changed .Thi-Qar and Al-Muthana population could not drink Euphrates water since the seventies when they they allotted part of their time to search for sweat water to drink .As a result tankers spread selling drinking water or people themselves bring water for drinking.

Many country and marsh life manifestations have disappeared in areas down of Euphrates in Suq Al-Sheyuq and its districts to the east down to the urban areas in Basrah like growing the best kind of rice "Al-A'anbar", dates "Al-Shuwaithi" also kinds of birds (Khutheiri and Al-Kawther "even fish "Al-Shabut, Al-Gatan, Al-Bini" These had stared disappearing since approximately two decades before drying; this fact shows us how these areas were under a programmed destruction of the previous regime devices for long periods of time crowned by the drying process which is against human rights, nature, history, geography and all that is related to life.

Going over the tables of drinking water (4-17) will show us the following:

1. There are 26 villages out of the total number of the villages surveyed which make use of the pipelines to get drinking water. This resource forms only 11.87% from the other resources.

- **2.** There are 45 villages which make use of the tankers to transport and sell drinking water to inhabitant areas. This forms 20.54%.
- **3.** 71 villages are bound to drink from the near rivers or marshes despite its turbidity, and bad smell, taste and colour. This forms 32.42%.
- **4.** there are 75 marsh villages in the three governorates make use of RO stations but only few of these villages have these station and can directly use RO .. The majority of the populations of these villages go far distances to the stations in other villages or in the districts and subdistricts centrals. This source forms 34.24%.
- 5. Two villages only use wells to get drinking water. Bothe is in Missan.

From the above conclusions some facts can be shown:

- **A.** Most of the villages do not depend on one resource.
- **B.** All the resources are scare.
- **C.** It is difficult to get at the resources.
- **D.** There is an increasing need to drinking water especially during summer.
- **E.** People are not sure of the continuity of the available resources.

Washing water is not that different from drinking water but people use any available water for washing. There are 71 villages using pipelines water for washing, which means that pipelines water is not always used in some villages for drinking, therefore, 26 villages only use this source for both drinking and washing whereas the other villages use it for washing only. There are 189 villages out of all the surveyed villages depending on river or marsh water for washing or in bathes or in agriculture. This source forms 72.69% from the other resources.

### 11.9 Sanitation Methods:

The table 4-19 shows the following results:

- **1.** There are only 10 villages using the septic tanks method. This method forms 3.92% from all the resources.
- 2. Only 78 villages use pits which are the method that forms 30.58%.
- **3.** Only 46 villages use sewerage method which forms 18.03%.
- **4.** Most of the villages use the direct drainage outside houses. The total number of these villages is 121 forming a rate of 50%.

These results lead us to a group of conclusions which are:

- **A.** In each of the villages not all the people use the same method of sanitation or even similar methods but they depend on any simple way possible or available.
- **B.** Though there are different resources but still the most common ones are very primitive, environment-polluting, and unhealthy .Some reasons can be specified to the use of the primitive methods:
  - **1-** The population themselves build random village s away from the city and districts centrals.
  - **2-** There is no national governmental planning to improve the old sanitation methods or even to build new ones in Iraq generally and the south in particular during the last 25 years.
  - **3-** The public traditional culture and the social backwardness lessen from the importance of this issue.
  - **4-** Low economic level and the frequent displacements and unsettlement are also additional reasons.

### 11.10 Primary Education:

This matter has been emphasized in the study due to different factors, the most important of which is that the primary education is regarded the base on which the not only the advanced stages

of education rely but also all respects of life. From the tables concerning the primary education we can deduce:

- 1. The total of the primary schools in the villages surveyed is 138 schools distributed in 120 villages whereas other 79 villages are without schools, the case that forms 39.69% from the total.
- 2. In these schools the total number of pupils from both genders learning is 24101.
- **3.** Most of the buildings of these schools are simple and small. They are usually taking the form of a group of small rooms as classes and management rooms. The rate is 6.64 classes per school.
- **4.** The total number of teachers in these schools is 1392 teachers. Their rate is 10.20 teachers per school.
- **5.** The rate of pupils is 196 pupils per school and 28.71 pupils per class.
- **6.** the rate of teachers for pupils is one teacher for each 21 pupils which seems to be reasonable but other deductions might change our minds towards this issue as:
  - **A.** Within the above total number of teachers there are teachers who are in Charge of administration usually a manager and two assistance. This means that the real number of teachers who really teach the pupils is the above total (10.20) minus 3 teachers in each school. The real rate is going to be (1) teacher for (29.75) Pupils. The standard of Ministry of Education in Iraq is a teacher for 25 30 pupils, and the international standard is a teacher for 15 18 pupils.
  - **B.** A lot of the teachers in these schools are living in the neighboring areas and districts. This will encourage them having all their lessons in one or two days in the week due to the long distance between the schools and their houses. In the rainy days it is a usual case to find these teaches absent.
  - C. Some other number of female teachers takes a year leave for labor. This Phenomenon is unusually frequent. Consequently, the rate of the number of teachers to pupils will remain vague. The inhabitants of the surveyed villages expressed a lot of problems facing their sons and daughters in the primary schools:
    - **1.** 58 villages are suffering fro the long distance to the nearest primary school. This problem forms 10.62% from all the problems.
    - **2.** 96 villages are suffering from the insufficiency of space in the schools. They form 17.50 %.
    - **3.** 124 villages are suffering from the insufficiency of school furniture; this constitutes 22.71%.
    - **4.** 19 villages confirmed the lack and inadequacy of schools management staff. This forms 3.47%.
    - **5.** 99 villages referred to the insufficiency of the teaching staff. This forms 18.13%.
    - **6.** 85 villages mentioned some problems in the buildings of the schools. This forms 15.56%.
    - 7. Lack of services form 11.90% from all the problems.

These problems give a vague picture to the primary education in the marshes due to some reasons:

- **A.** Negligence of the previous governments of Iraq to the issue of education in the marshlands then comes the process of drying, then displacement and also the economical blockade to contribute to the failure of education not only in this area but in the southern of Iraq in general.
- **B.** Random distribution of schools and adaptation of unscientific methods for the educational and learning programs with no regard to a sound understanding of population distribution, population density, and geographic and topographic facts of the area.
- **C.** Following the traditional methods in teaching based on memorization. These on tributes in hindering the probable creative abilities of children. This are explicit

- not only in the marshland but in all Iraq as a real complex phenomenon all over Iraq and the Arab land.
- **D.** Lack of teaching abilities with the teachers in the area due to the insufficiency of the training programs they had got and the unavailability of new programs. It is known that the teaching institutes admit the pupils with very lowest success marks in secondary schools.
- **E.** The population traditional cultures that make people believe that education is not that important aspect of life or has very little importance in life; therefore girls are prevented from learning in schools.

According to what has been mentioned above we can refer to a some facts related to education in the marshes which is the high rate of illiteracy especially among girls, and children leaving schools. The facts that draw a really tragic picture of education in the marshlands. We must also mention that the total number of primary school pupils referred to in the study might not be true of those in age (6-12), there is a huge number of children whose families did not register them in schools or of those left schools after studying for one or two years.

Most of the primary schools buildings are in a very bad condition though 120 of them are built of bricks, 7 of clay, 10 of reeds and one is a caravan. There are only 47 schools which have been classified in a good condition as related to building and general shape but they do not have any playing yards, gardens, drawing rooms, theaters or music galleries as these activities are totally unknown. The area of the best of these schools does not exceed 600 sqm; others have areas like 180 sqm.

There are 48 schools which have been classified as acceptable as it works in the minimum; other 43 schools are in an extremely bad status. The good and acceptable status given to some schools does not follow certain standards but they are only better than the worst. Most of these schools are unacceptable with no ventilation, no education requirements, no lightening, and no good quality of seats, tables and boards. There are no explanatory charts, labs, or any other out-classes activities. The schools are also beside roads or in the middle of public marks therefore pupils take their materials amid of the outside noise and the inside high voice of the children parroting what the teachers say.

## 11.11 Electricity:

Iraq has the public grid which is the national net of electricity covering most of the Iraqi regions in countryside and towns, but the coverage is not equal in all areas. The countryside is suffering from the lack of electricity to which it was connected in the middle of the seventies of the last century. No doubt, the electricity has its own impact to change during the last thirty years but it kept insufficient for the requirements of life due to the lack of maintenance versus more demand and increase of population. The great change in providing the electric facility is the systemization "programmed Cutting" providing three hours and cutting the following three hours. This was applied during the nineties. The total time for providing electricity would be less than 12 hours a day. Actually in most areas the marshland population got even less than 6 hours of electricity. It should be mentioned here that marshes in Thi-Qar is better getting this facility from Basrah and Missan; they might got two additional hours.

## 11.12 Health Centers and Hospitals:

There are 18 villages from the total marsh villages under study (forming 9%) which has health centers, whereas 91% lack this facility. The 18 health centers are distributed as 2 in Thi-Qar marshlands, 5 in Missan, and 11 in Basrah. But these do not meet the needs of population due to the spread of a lot of diseases as the environment is polluted. As a result, people are bound to go to other health centers available in other areas: 3 in Thi-Qar, 5 in Missan and 9 in Basrah. The total number

of the health centers used by the marshland population alone or shared with the near urban areas would be 35 distributed as 5 in Thi-Qar, 10 in Missan and 20 in Basrah.

As for hospitals there are only 5 in the marsh area covered by the study available in the five district centrals: Al-Chibayish, Al-Meimuna, Al-Salam, Al-Medeina, and Al-Qurna). These are not well-qualified to meet the increasing needs of people who suffer from different types of diseases especially the chronic diseases. There is insufficiency of the medical equipments and furniture in addition to a serious lack of the medical staff. People then are also bound to go to the hospitals in the governorates' hospitals (Basrah, Missan and Thi-Qar). This would be additional load on these hospitals.

The table concerning health centers and hospitals refer to the lack of doctors and the other the medical staff in these institutions. The total number of doctors in Thi\_Qar marshland areas is only 9 doctors in an average of a doctor for each 9.576 inhabitant. In Missan 24 doctors in an average of a doctor for each 12.160 inhabitant. In Basrah 84 doctors as a doctor for each 8.519 inhabitant the facts reached at in through this study in respect of health facilities in marshland areas covered by the study are very serious specially when compared with the standards of Ministry of Health in Iraq. The official common number for a group of doctors in different specializations in addition to General Practitioners (GPs) and the required medical staff per ten thousand person, where as in marshland areas in one health center per 14365 person in Thi-Qar governorate, per 24320 person in Missan, and per 32529 person in Basrah. The centers in marshland areas greatly lack specialists and GPs and even the intermediate medical staff. This issue becomes more dangerous if compared with the status of these facilities in some civilized countries such as Italy where a specialist is only for 182 citizens and in Swissland for 312. But in the marshland areas each doctor is for 9576 citizens in Thi-Qar, for 12160 in Missan, and for 8519 in Basrah.

The health centers and hospitals in the studied marsh area suffer from different problems which can be:

- 1. Far distance: when the center is too far from the village. 147 villages expressed this problem forming 73.86% from the total number of villages. But the percentage of this problem is 17.54% from the total number of problems. The horizontal wide spread of the old villages and the random distribution of the newly-constructed villages contribute in this problem as people can not reach health centers especially if the roads used are unpaved or even difficult to walk or drive.
- 2. Limited Duty Hours: There are 91 villages suffering from this problem in a percentage of 45.72% from the total villages but these problem forms 10.58% from the total number of problems in the marshlands. This phenomenon of few hours time of duty in the centers can be attributed to:
  - **A.** Frequent lack or unavailability of medication.
  - **B.** Lack of the medical staff because of absence or leaves or unwillingness to work in far centers away from the urban areas. It should be mentioned also that the local health authorities usually fail to distribute the medical staff in a proper way.
  - **C.** Lack of managerial inspection: This causes governmental officials shorten their duty hours to 4 hours a day up to 12 o'clock in the morning with no night service.
- 3. Lack of the medical sub-staff as most of the health centers include few of specialized sub-staff with no doctor. Doctors are available in hospitals in district centrals. Hospitals are far (more than 100 km) away from the inhabitants. It is difficult for the inhabitants to get such health facilities particularly in winter nights along the dust roads.
- **4.** Medical Equipments: Most of the health centers suffer from serious lack of medical equipments and medication. They only provide simple medication for simple symptoms of flu or headache ...etc. This medication is also given to the patient in a random way to the extent that they are given some times according to the desire of the patient himself. The staff responsible for delivering this medication does not hesitate to provide medication to the patient in this way because both haven't the required minimum medical education. No history of the cases is taken or documented. But in hospitals the facility is a bit better as there might be few

- numbers of doctors and more staff in pharmacies and labs. One has to appreciate the efforts of the medical staff for offering services in such exceptional environment especially during the blockade. They are still working hard trying their best to serve in the field overcoming some serious diseases like Children Paralysis and the like.
- 5. Lack of specialists: this is one of the problems that have been significantly stressed by the inhabitants we met. People are bound to see these specialists in their private clinics in the governorates' centrals especially during Fridays. Due to the load that burdens these specialists because of the great numbers of patients they make sometimes big mistakes in their diagnosis or treatments. For example, a doctor may see 250 patients in no more than 12 hours in an average of less than 3 minutes for a patient.

#### 12. Suggestions and Recommendations

It is necessary in the end of the study to refer to some important suggestions and recommendations which might be useful for future research:

#### 12.1 Researches and Studies :

- **A.** More research and partial studies are quite essential especially for Thi-Qar marshes and some of east Tigress marshes in Missan and Basrah.
- **B.** More field studies in the following aspects are also necessary:
  - 1. Demographic, sociological structure, age classes, gender, futility rate, aging.
  - **2.** Sociological (social structure, S. change, S. development, progress, S. Mobility, Education, Culture, s. problems) ...etc.
  - **3.** Economical: individual income rate, family income, unemployment, poverty, traditional industrial methods in production, investment, and consumption .... etc.

#### 12.2 Restoring marsh water:

Processes of restoring marsh waters should follow accuracy, objectivity, and scientific planning as most of them have been performed randomly. Only the country beside the marshes is covers with water, the case that led to opposite results.

#### 12.3 <u>Cultural Development:</u>

- 1- New schools are better built in addition to improving the old ones following international standards as related to the required space, location, quietness, gardens, playing yards, labs, size of classes, libraries, theatres, ventilation, cleanness...etc.
- 2- Allotting amounts of money to the pupils in these areas. These can be regarded as sort of support to the families to help educating their sons.
- 3- More financial motivations are to be allotted to the teachers in marshland areas.
- 4- Intensive courses are to be provided to better qualify the teachers in marshland areas.

5- Workshops and courses are to be provided to the public to spread the right cultural concepts. Importance of science, knowledge, education, women rights.

#### 12.4 Health and Environment:

- **A.** Water: As we have seen throughout the study there are so many problems in the matter of drinking water in all the three southern governorates. One of these is the geographical location of these governorates as they are situated far down of the path of the two rivers: Tigress and Euphrates. The three governments: Syrian, Turkish and Iraqi have built a lot of dams along the flow of these rivers in addition to constructing electricity station powers on the banks; the result of this case to find non-drinkable water in the three southern governorates. Thus, we wish to:
  - 1. Practicing more pressure on the Iraqi government and Kurdistan government to revise water policy they are following to ensure the flow of drinkable water reaching the three governorates in general and the marshlands in particular.
  - 2. Constructing more RO stations to be distributed in a just way taking into consideration population density and their actual need. It is also necessary to prepare technical specialized staff to maintain these stations.
  - **3.** Educating people to the importance of the ideal use of water whether for drinking or agriculture and irrigation.
- **B.** Electricity: Though electricity is a general problem in Iraq but it is more complicated in the marshland area. This is because of the lack of the general infrastructure in Iraq. Then we recommend of the following:
  - **1.** To construct new electrical nets (national grid) for tens of kilometers in all the marshland areas in the three governorates.
  - 2. To maintain the available nets in an efficient way.
- **C. Health Services**: The study showed a serious deterioration in the issue of health services provided to the marshland people. In comparison with other facilities provided, the most dangerous and serious is the health sector. It is now recommended that:
  - 1. New hospitals and health centers be built and distributed in a just way for the Marshland areas.
  - **2.** The current centers and hospitals be maintained and updated then enriches with qualified medical staff.
  - **3.** The general health education of the public is to be raised through courses or workshops and Media.
  - **4**. New veterinary centers are opened in conformity with the increasing number of animals in the marshland areas.
  - **5.** A new branch of the central Health Department in each of the three Governorates better be opened which might be under the title "Marshes Health" similar to the available Countryside Health Branch. It is clear that there are so many differences between the countryside environment and the marshes' in addition to the differences in the social culture.

# Annex (1) Tables & Figures of Thi-Qar, Missan & Basrah.

## 1 – Thi-Qar governorate.

### 1. A –Tables

| Table No. | Content  |
|-----------|--|
| 1-1       | Names of Marshland Villages in Thi-Qar Governorate According to the dministrativeDistribution (district, sub-district).  |
| 1-2       | Villages' Locations (deep, border, outskirt) from marshes in Thi-Qar governorate and their Situation with Floods.  |
| 1-3       | Villages' Existence Before Drying (1993) in Thi-Qar marshland and their Present Main Landmarks.  |
| 1-4       | Kind of Effects on Thi-Qar Marshland Villages Due to the Policies of the Previous Regime.  |
| 1-5       | Population including: - Total No. of houses, Houses Units of Reeds (a Cage or Surifa) and total No. of Families in these Houses in Thi-Qar marshland villages.       |
| 1-6       | Population in Al-Chibayish District in Thi-Qar Governorate Left their Villages after1993, returned up to 2006, newly resided (not original inhabitants) in Villages. |
| 1-7       | Percentage of Livelihood activities for people in Thi-Qar marshland villages   |
| 1-8       | Annual Agricultural Production (ton) of Al-Chibayish Marshland Villages in Thi-Qar Governorate.  |
| 1-9       | No. of Livestock Reared in Marshes & Marsh Outskirts in Thi-Qar villages   |
| 1-10      | Drinking Water Sources in Thi-Qar marhland villages.   |
| 1-11      | Water Sources for Washing And Agriculture in Marshes of Thi-Qar Governorate.   |
| 1-12      | Drinking Water Quantity and Quality in Marshes of Thi-Qar Governorate  |
| 1-13      | Methods of Sanitation used in the Marshes of Thi-Qar Governorate   |
| 1-14      | No. of Primary Schools and No. of Pupils & Teachers in Marshland Villages in Thi-Qar Governorate.  |
| 1-15      | Materials Used for School's Buildings and the Status of the schools now in Thi-Qar marshland.  |
| 1-16      | Drawbacks of Primary Schools in Marshland Villages in Thi-Qar Governorate.   |
| 1-17      | Electricity Sources in Marshland Villages in Thi-Qar Governorate and its Frequency of Availabilty  |
| 1-18      | Availability of Health Centers in villages & Distance to the Nearest Health Center (KM) in Thi-Qar governorate.  |
| 1-19      | Health Centers Status (Curing and Medical Staff) in Thi-Qar governorate.   |
| 1-20      | Health Centers (Building Materials and Condition) in Thi-Qar governorate – 2007 (survey).  |
| 1-21      | Main Problems with the Health Centers in Marshland Villages in Thi-Qar Governorate.  |

Table No. (1 – 1) Names of Marshland Villages in Thi-Qar Governorate According to the Administrative Distribution (district, sub-district) & reading of GPS.

| Form | Govern  | Aummstrau    | ve Distribution | Villag | strict, sub-district) & reading | ig of GFS.<br>Gl | PS        |
|------|---------|--------------|-----------------|--------|---------------------------------|------------------|-----------|
| No.  | orate   |              |                 | No.    | Name English                    | North            | East      |
|      |         | District     | Sub District    |        | Ü                               |                  |           |
| 1    | Thi Qar | Al Chibayish | Al Fihood       |        | ALBoderag                       | 31.003000        | 46.677900 |
| 2    | Thi Qar | Al Chibayish | Al Fihood       |        | AL-Mezarea                      | 31.005100        | 46.680200 |
| 3    | Thi Qar | Al Chibayish | Al Fihood       |        | AL-Sefafaa                      | 31.008200        | 46.685200 |
| 4    | Thi Qar | Al Chibayish | Al Fihood       |        | ALMechry                        | 31.012200        | 46.698600 |
| 5    | Thi Qar | Al Chibayish | Al Fihood       |        | Abueiallaa                      | 31.012100        | 46.706800 |
| 6    | Thi Qar | Al Chibayish | Al Fihood       |        | ALDehamsha                      | 31.008400        | 46.716500 |
| 7    | Thi Qar | Al Chibayish | Al Fihood       | 3      | AL-Leawseah                     | 30.984700        | 46.706700 |
| 8    | Thi Qar | Al Chibayish | Al Fihood       | 3      | ALBanak ALGerby                 | 30.980700        | 46.713000 |
| 9    | Thi Qar | Al Chibayish | Al Fihood       | 3      | Bank AL-shargi                  | 30.993800        | 46.712400 |
| 10   | Thi Qar | Al Chibayish | Al Fihood       | 12     | AL-Kaweah                       | 30.961800        | 46.716300 |
| 11   | Thi Qar | Al Chibayish | Al Fihood       | 13     | Ebrat AL-Fohud                  | 30.957000        | 46.736200 |
| 12   | Thi Qar | Al Chibayish | Al Fihood       |        | AL-Debat                        | 30.973900        | 46.743400 |
| 13   | Thi Qar | Al Chibayish | Al Fihood       |        | AL-Buayesh                      | 30.979700        | 46.752100 |
| 14   | Thi Qar | Al Chibayish | Al Fihood       |        | Meshlbeah                       | 30.987000        | 46.765800 |
| 15   | Thi Qar | Al Chibayish | Al Fihood       | 9      | Emayrah                         | 30.988900        | 46.781600 |
| 16   | Thi Qar | Al Chibayish | Al Fihood       |        | AL-Rewethea                     | 30.989500        | 46.805800 |
| 17   | Thi Qar | Al Chibayish | Al Hammar       | 2      | AL-Boshameh                     | 30.968300        | 46.860800 |
| 18   | Thi Qar | Al Chibayish | Al Hammar       | 4      | Bani Hutat                      | 30.967800        | 46.900400 |
| 19   | Thi Qar | Al Chibayish | center          | 26     | AL-Semeadeh                     | 30.988300        | 46.928100 |
| 20   | Thi Qar | Al Chibayish | center          |        | AL-Huichem                      | 30.973200        | 46.942700 |
| 21   | Thi Qar | Al Chibayish | center          |        | AL-Bongeaeem                    | 30.990000        | 46.943100 |
| 22   | Thi Qar | Al Chibayish | center          |        | ALMouaged/AL-Sheragi            | 30.989400        | 46.953800 |
| 23   | Thi Qar | Al Chibayish | center          |        | Bureacha                        | 30.975400        | 46.959100 |
| 24   | Thi Qar | Al Chibayish | center          |        | AL-Serhat                       | 30.969000        | 46.968700 |
| 25   | Thi Qar | Al Chibayish | center          |        | AL-Sajeah                       | 30.885000        | 46.973700 |
| 26   | Thi Qar | Al Chibayish | center          | 1      | AL-Garij                        | 30.954700        | 46.985000 |
| 27   | Thi Qar | Al Chibayish | center          |        | AL-Baher/Alseenica              | 30.953600        | 46.966600 |
| 28   | Thi Qar | Al Chibayish | center          | 9      | AL-Baher/Aymenelforat           | 30.934900        | 46.960100 |
| 29   | Thi Qar | Al Chibayish | center          |        | AL-Busarah                      | 30.975800        | 47.012700 |
| 30   | Thi Qar | Al Chibayish | center          | 22     | AL-Sehagi 1                     | 30.976400        | 47.019000 |
| 31   | Thi Qar | Al Chibayish | center          | 22     | AL-Sehagi 2                     | 30.977500        | 47.026100 |
| 32   | Thi Qar | Al Chibayish | center          | 21     | Abu swobat                      | 30.989100        | 47.038700 |
| 33   | Thi Qar | Al Chibayish | center          | 19     | Abu Alnersi                     | 30.990300        | 47.055100 |
| 34   | Thi Qar | Al Chibayish | center          | 17     | Hescha                          | 30.973500        | 47.068200 |
| 35   | Thi Qar | Al Chibayish | center          | 16     | ALSebageah                      | 30.962900        | 47.120700 |
| 36   | Thi Qar | Al Chibayish | center          |        | Shuteat                         | 30.947500        | 47.144600 |
| 37   | Thi Qar | Al Chibayish | center          | 12     | AL-Kearfeaa                     | 30.943900        | 47.121000 |
| 38   | Thi Qar | Al Chibayish | center          |        | AL-Wenees                       | 30.821200        | 47.101000 |
|      |         |              |                 |        |                                 |                  |           |

Table (1-2) Villages' Locations (deep, border, outskirt) from marshes in Thi-Qar governorate and their Situation with Floods.

| Name of village    | Locat | tion from Mar | shes      | Floods Occurance |          |           |       |
|--------------------|-------|---------------|-----------|------------------|----------|-----------|-------|
| Name of vinage     | Deep  | Borders       | Outskirts | permanently      | Seasonal | Sometimes | Never |
| ALBoderag          |       | ×             |           |                  | ×        |           |       |
| AL-Mezarea         |       | ×             |           |                  | ×        |           |       |
| AL-Sefafaa         |       | ×             |           |                  | ×        |           |       |
| ALMechry           |       | ×             |           |                  |          | ×         |       |
| Abueiallaa         |       | ×             |           |                  | ×        |           |       |
| ALDehamsha         |       | ×             |           |                  |          | ×         |       |
| AL-Leawseah        |       | ×             |           |                  |          | ×         |       |
| ALBanak ALGerby    |       | ×             |           |                  | ×        |           |       |
| Bank AL-shargi     |       | ×             |           |                  |          | ×         |       |
| AL-Kaweah          |       | ×             |           |                  |          |           | ×     |
| Ebrat AL-Fohud     |       | ×             |           |                  | ×        |           |       |
| AL-Debat           |       | ×             |           |                  | ×        |           |       |
| AL-Buayesh         |       | ×             |           |                  | ×        |           |       |
| Meshlbeah          |       | ×             |           |                  | ×        |           |       |
| Emayrah            |       | ×             |           |                  |          | ×         |       |
| AL-Rewethea        |       | ×             |           |                  |          | ×         |       |
| AL-Boshameh        |       | ×             |           |                  |          |           | ×     |
| Bani Hutat         |       | ×             |           |                  |          | ×         |       |
| AL-Semeadeh        |       | ×             |           | ×                |          | ,         |       |
| AL-Huichem         |       | ×             |           |                  |          | ×         |       |
| AL-Bongeaeem       |       | ×             |           | ×                |          |           |       |
| ALMouaged/AL-      |       |               |           |                  |          |           |       |
| Sheragi            |       | ×             |           |                  | ×        |           |       |
| Bureacha           |       | ×             |           |                  |          | ×         |       |
| AL-Serhat          | ×     |               |           | ×                |          |           |       |
| AL-Sajeah          | ×     |               |           |                  | ×        |           |       |
| AL-Garij           |       | ×             |           |                  |          | ×         |       |
| AL-Baher/Alseenica |       | ×             |           |                  |          | ×         |       |
| AL-                |       |               |           |                  |          |           |       |
| Baher/Aymenelforat |       | ×             |           |                  |          | ×         |       |
| AL-Busarah         |       | ×             |           |                  | ×        |           |       |
| AL-Sehagi 1        |       | ×             |           |                  |          | ×         |       |
| AL-Sehagi 2        |       | ×             |           |                  |          | ×         |       |
| Abu swobat         | ×     |               |           | ×                |          |           |       |
| Abu Alnersi        | ×     |               |           | ×                |          |           |       |
| Hescha             |       | ×             |           |                  |          |           | ×     |
| ALSebageah         |       | ×             |           |                  |          |           | ×     |
| Shuteat            |       |               | ×         |                  |          |           | ×     |
| AL-Kearfeaa        |       |               | ×         |                  |          | ×         |       |
| AL-Wenees          |       |               | ×         |                  |          | ×         |       |
| Total              | 4     | 31            | 3         | 5                | 12       | 16        | 5     |

Table (1- 3) Villages' Existence before drying year (1993) in Thi-Qar marshland and their Present Main Landmarks.

|                       |     | Before<br>93 |           | Ma         | in Landma | arks                     |  |
|-----------------------|-----|--------------|-----------|------------|-----------|--------------------------|--|
| Name of village       | Yes | No           | Religious | Historical | Mutheef   | Others                   |  |
| ALBoderag             | ×   |              |           |            | ×         |                          |  |
| AL-Mezarea            | ×   |              |           |            |           |                          |  |
| AL-Sefafaa            | ×   |              |           |            |           |                          |  |
| ALMechry              | ×   |              | ×         |            | ×         |                          |  |
| Abueiallaa            | ×   |              |           |            | ×         |                          |  |
| ALDehamsha            | ×   |              |           |            |           | AL- Fihood Bridge        |  |
| AL-Leawseah           | ×   |              | ×         |            |           | The Thirty and Things    |  |
| ALBanak ALGerby       | ×   |              |           |            | ×         | Almagzomy primary school |  |
| Bank AL-shargi        | ×   |              |           |            | ×         |                          |  |
| AL-Kaweah             | ×   |              | ×         |            |           |                          |  |
| Ebrat AL-Fohud        | ×   |              |           |            |           | Bridge                   |  |
| AL-Debat              | ×   |              | ×         |            |           |                          |  |
| AL-Buayesh            | ×   |              | ×         |            |           |                          |  |
| Meshlbeah             | ×   |              |           |            | ×         |                          |  |
| Emayrah               | ×   |              | ×         |            |           |                          |  |
| AL-Rewethea           | ×   |              | ×         |            |           |                          |  |
| AL-Boshameh           | ×   |              | ×         |            | ×         |                          |  |
| Bani Hutat            | ×   |              | ×         |            |           |                          |  |
| AL-Semeadeh           |     | ×            |           |            |           |                          |  |
| AL-Huichem            | ×   |              | ×         |            |           |                          |  |
| AL-Bongeaeem          | ×   |              |           |            |           | Jureir school            |  |
| ALMouaged/AL-Sheragi  | ×   |              | ×         |            |           |                          |  |
| Bureacha              |     | ×            |           |            |           | Alchibayish RO station   |  |
| AL-Serhat             | ×   |              | ×         |            | ×         |                          |  |
| AL-Sajeah             | ×   |              |           |            | ×         |                          |  |
| AL-Garij              | ×   |              | ×         |            |           |                          |  |
| AL-Baher/Alseenica    |     | ×            |           |            |           | Hamrawiya bridge         |  |
| AL-Baher/Aymenelforat |     | ×            |           |            | ×         | TI D 1 1 1               |  |
| AL Calcada            |     | ×            |           |            |           | Um-Bazuna bridge         |  |
| AL School 2           | ×   |              |           |            | ×         |                          |  |
| AL-Sehagi 2           | ×   |              | ×         |            |           |                          |  |
| Abu Alparsi           | ×   |              |           |            | ×         | Abu al nirsi bridge      |  |
| Abu Alnersi<br>Hescha | ×   |              |           |            |           | Huscha bridge            |  |
| ALSebageah            |     | ×            |           |            | V         | riuscha briage           |  |
| Shuteat               | ×   | ×            |           |            | ×         | Basrah borders           |  |
| AL-Kearfeaa           | ×   | _ ^          |           |            |           | Beit AL maghdis School   |  |
| AL-Wenees             | _ ^ | ×            |           |            |           | Drainage pumbs           |  |
| Total                 | 30  | 8            | 14        |            | 13        | 12                       |  |
| 1 otal                | 30  | Ō            | 14        |            | 13        | 12                       |  |

.

Table (1 - 4) Kind of Effects on Thi-Qar mrshland Villages due to the Policies of the Previous Regime.

| N 6 111               | Kinds of Effects |          |                            |  |  |  |  |
|-----------------------|------------------|----------|----------------------------|--|--|--|--|
| Name of village       | Destruction      | Bombing  | Others                     |  |  |  |  |
| ALBoderag             |                  |          | Displacement & prosecution |  |  |  |  |
| AL-Mezarea            |                  |          | Displacement & prosecution |  |  |  |  |
| AL-Sefafaa            | ×                |          | Displacement & prosecution |  |  |  |  |
| ALMechry              |                  |          | Displacement & prosecution |  |  |  |  |
| Abueiallaa            |                  |          | Displacement & prosecution |  |  |  |  |
| ALDehamsha            | ×                |          | Displacement & prosecution |  |  |  |  |
| AL-Leawseah           |                  |          | Displacement & prosecution |  |  |  |  |
| ALBanak ALGerby       |                  |          | Displacement & prosecution |  |  |  |  |
| Bank AL-shargi        |                  |          | Displacement & prosecution |  |  |  |  |
| AL-Kaweah             |                  |          | Displacement & prosecution |  |  |  |  |
| Ebrat AL-Fohud        | ×                |          | Displacement & prosecution |  |  |  |  |
| AL-Debat              |                  |          | Displacement & prosecution |  |  |  |  |
| AL-Buayesh            | ×                | ×        | Displacement & prosecution |  |  |  |  |
| Meshlbeah             |                  |          | Displacement & prosecution |  |  |  |  |
| Emayrah               |                  |          | Displacement & prosecution |  |  |  |  |
| AL-Rewethea           |                  |          | Displacement & prosecution |  |  |  |  |
| AL-Boshameh           |                  |          | Displacement & prosecution |  |  |  |  |
| Bani Hutat            | ×                |          | Displacement & prosecution |  |  |  |  |
| AL-Semeadeh           | ×                |          | Displacement & prosecution |  |  |  |  |
| AL-Huichem            | ×                |          | Burning& Displacement      |  |  |  |  |
| AL-Bongeaeem          | ×                |          | Displacement & prosecution |  |  |  |  |
| ALMouaged/AL-Sheragi  |                  |          | Burning& Displacement      |  |  |  |  |
| Bureacha              |                  |          | Displacement & prosecution |  |  |  |  |
| AL-Serhat             |                  |          | Burning& Displacement      |  |  |  |  |
| AL-Sajeah             |                  |          | Displacement & prosecution |  |  |  |  |
| AL-Garij              | ×                |          | Displacement & prosecution |  |  |  |  |
| AL-Baher/Alseenica    |                  |          |                            |  |  |  |  |
| AL-Baher/Aymenelforat | ×                |          | Displacement               |  |  |  |  |
| AL-Busarah            | ×                |          | Displacement               |  |  |  |  |
| AL-Sehagi 1           | ×                | ×        | Displacement               |  |  |  |  |
| AL-Sehagi 2           | ×                |          | Displacement               |  |  |  |  |
| Abu swobat            | ×                |          | Displacement               |  |  |  |  |
| Abu Alnersi           | ×                |          | Displacement               |  |  |  |  |
| Hescha                |                  |          | Displacement               |  |  |  |  |
| ALSebageah            | ×                | ×        | Displacement               |  |  |  |  |
| Shuteat               | ×                | <u> </u> | Displacement               |  |  |  |  |
| AL-Kearfeaa           | ×                |          | Displacement & prosecution |  |  |  |  |
| AL-Wenees             | ×                |          | Displacement & prosecution |  |  |  |  |
| Total                 | 19               | 3        |                            |  |  |  |  |

Table (1-5) Population including: - Total No. of houses, Houses Units of Reeds (a Cage or Surifa) and total No. of Families in these Houses in Thi-Qar marshland villages..

| Name of village       | Population    |                    |                 |                         |  |  |  |  |
|-----------------------|---------------|--------------------|-----------------|-------------------------|--|--|--|--|
|                       | No. of houses | No. of Reed houses | No. of Families | <b>Total Population</b> |  |  |  |  |
| ALBoderag             | 22            | 18                 | 45              | 240                     |  |  |  |  |
| AL-Mezarea            | 33            | 35                 | 95              | 450                     |  |  |  |  |
| AL-Sefafaa            | 43            | 20                 | 90              | 370                     |  |  |  |  |
| ALMechry              | 180           | 12                 | 360             | 2175                    |  |  |  |  |
| Abueiallaa            | 150           | 27                 | 300             | 1500                    |  |  |  |  |
| ALDehamsha            | 140           | 20                 | 175             | 1145                    |  |  |  |  |
| AL-Leawseah           | 90            | 50                 | 250             | 1700                    |  |  |  |  |
| ALBanak ALGerby       | 250           | 100                | 500             | 2500                    |  |  |  |  |
| Bank AL-shargi        | 60            |                    | 75              | 400                     |  |  |  |  |
| AL-Kaweah             | 145           | 30                 | 300             | 1500                    |  |  |  |  |
| Ebrat AL-Fohud        | 150           | 250                | 170             | 500                     |  |  |  |  |
| AL-Debat              | 63            |                    | 110             | 660                     |  |  |  |  |
| AL-Buayesh            | 35            | 15                 | 105             | 350                     |  |  |  |  |
| Meshlbeah             | 150           |                    | 400             | 1500                    |  |  |  |  |
| Emayrah               | 1000          |                    | 2000            | 6000                    |  |  |  |  |
| AL-Rewethea           | 85            |                    | 260             | 1250                    |  |  |  |  |
| AL-Boshameh           | 350           |                    | 500             | 2500                    |  |  |  |  |
| Bani Hutat            | 600           |                    | 1350            | 4500                    |  |  |  |  |
| AL-Semeadeh           | 20            | 65                 | 36              | 180                     |  |  |  |  |
| AL-Huichem            | 150           | 50                 | 320             | 2500                    |  |  |  |  |
| AL-Bongeaeem          | 28            | 13                 | 45              | 250                     |  |  |  |  |
| ALMouaged/AL-Sheragi  | 42            |                    | 122             | 835                     |  |  |  |  |
| Bureacha              | 350           | 750                | 500             | 2700                    |  |  |  |  |
| AL-Serhat             | 150           | 175                | 370             | 1500                    |  |  |  |  |
| AL-Sajeah             | 300           | 270                | 350             | 1020                    |  |  |  |  |
| AL-Garij              | 615           |                    | 1930            | 4973                    |  |  |  |  |
| AL-Baher/Alseenica    | 45            | 12                 | 117             | 730                     |  |  |  |  |
| AL-Baher/Aymenelforat | 135           | 135                | 395             | 873                     |  |  |  |  |
| AL-Busarah            | 250           | 430                | 350             | 1500                    |  |  |  |  |
| AL-Sehagi 1           | 105           | 80                 | 358             | 2250                    |  |  |  |  |
| AL-Sehagi 2           | 125           | 120                | 230             | 1000                    |  |  |  |  |
| Abu swobat            | 75            | 125                | 125             | 550                     |  |  |  |  |
| Abu Alnersi           | 95            | 95                 | 60              | 270                     |  |  |  |  |
| Hescha                | 70            | 100                | 70              | 900                     |  |  |  |  |
| ALSebageah            | 55            | 55                 | 230             | 600                     |  |  |  |  |
| Shuteat               | 90            | 40                 | 195             | 557                     |  |  |  |  |
| AL-Kearfeaa           | 50            | 86                 | 75              | 525                     |  |  |  |  |
| AL-Wenees             | 126           | 70                 | 205             | 900                     |  |  |  |  |
| Total                 | 6,722         | 3,248              | 13,168          | 53,853                  |  |  |  |  |

Table (1-6)Population in Al-Chibayish District in Thi-Qar Governorate Left their Villages after 1993, returnees up to 2006, newly resided (not original inhabitants) in Villages.

| Name of village       | Population Left after<br>1993 | Population<br>Returned to<br>2006 | New Resident (not original inhabitants) |
|-----------------------|-------------------------------|-----------------------------------|---|
| ALBoderag             | 15                            | 25                                |   |
| AL-Mezarea            | 42                            | 55                                |   |
| AL-Sefafaa            | 112                           | 35                                |   |
| ALMechry              | 210                           | 50                                | 10                                      |
| Abueiallaa            | 50                            | 20                                |   |
| ALDehamsha            | 163                           | 80                                |   |
| AL-Leawseah           | 50                            | 20                                |   |
| ALBanak ALGerby       | 30                            | 20                                |   |
| Bank AL-shargi        |                               |                                   | 25                                      |
| AL-Kaweah             |                               |                                   |   |
| Ebrat AL-Fohud        | 300                           | 425                               |   |
| AL-Debat              | 95                            | 25                                |   |
| AL-Buayesh            | 500                           | 350                               | 50                                      |
| Meshlbeah             | 150                           |                                   |   |
| Emayrah               | 300                           | 100                               |   |
| AL-Rewethea           | 250                           | 90                                |   |
| AL-Boshameh           | 10000                         | 1000                              |   |
| Bani Hutat            | 5500                          | 3500                              | 600                                     |
| AL-Semeadeh           |                               |                                   | 180                                     |
| AL-Huichem            | 200                           | 370                               |   |
| AL-Bongeaeem          | 2000                          | 200                               |   |
| ALMouaged/AL-Sheragi  | 330                           |                                   | 460                                     |
| Bureacha              |                               |                                   | 2700                                    |
| AL-Serhat             | 750                           | 1300                              | 35                                      |
| AL-Sajeah             | 360                           | 800                               |   |
| AL-Garij              | 730                           | 540                               | 55                                      |
| AL-Baher/Alseenica    | 850                           | 730                               | 730                                     |
| AL-Baher/Aymenelforat | 550                           | 873                               |   |
| AL-Busarah            |                               |                                   | 1500                                    |
| AL-Sehagi 1           | 1800                          | 2400                              | 200                                     |
| AL-Sehagi 2           | 400                           | 500                               | 230                                     |
| Abu swobat            | 450                           | 365                               |   |
| Abu Alnersi           | 1500                          | 270                               |   |
| Hescha                |                               |                                   |   |
| ALSebageah            | 1200                          | 585                               |   |
| Shuteat               |                               | 520                               | 37                                      |
| AL-Kearfeaa           | 2400                          | 525                               |   |
| AL-Wenees             | 2.00                          |                                   |   |
| Total                 | 31,287                        | 15,773                            | 6,812                                   |

 $Table\ (1\ \hbox{-}\ 7)\ Percentage\ of\ Livelihood\ activities\ for\ people\ in\ Thi\hbox{-}Qar\ marshland\ villages.}$ 

.

|                    | Livelihood activities |         |            |                                |              |                     |  |  |  |  |
|--------------------|-----------------------|---------|------------|--------------------------------|--------------|---------------------|--|--|--|--|
| Name of village    | Agriculture           | Fishing | Livestocks | Crafts&Loc<br>al<br>industries | commerc<br>e | Others              |  |  |  |  |
| ALBoderag          | 50                    | 25      | 5          |                                |              | 2Employers          |  |  |  |  |
| AL-Mezarea         | 35                    | 25      | 5          |                                |              | 3 Employers         |  |  |  |  |
| AL-Sefafaa         |                       | 30      | 15         |                                |              | 10 Building workers |  |  |  |  |
| ALMechry           |                       | 20      | 15         |                                |              | 8 Employers         |  |  |  |  |
| Abueiallaa         | 25                    | 30      | 10         |                                |              | 2 Employers         |  |  |  |  |
| ALDehamsha         |                       | 35      | 10         |                                |              | 5 Employers         |  |  |  |  |
| AL-Leawseah        | 25                    | 30      | 2          |                                |              | 3 Employers         |  |  |  |  |
| ALBanak ALGerby    |                       | 30      | 10         |                                |              | 3 Employers         |  |  |  |  |
| Bank AL-shargi     |                       | 80      | 80         |                                | 2            | 4 Employers         |  |  |  |  |
| AL-Kaweah          |                       | 80      | 10         |                                |              | 5 Employers         |  |  |  |  |
| Ebrat AL-Fohud     |                       | 70      | 15         |                                |              |                     |  |  |  |  |
| AL-Debat           |                       | 50      | 10         |                                |              | 2 Employers         |  |  |  |  |
| AL-Buayesh         |                       | 60      | 7          |                                |              | 5 Employers         |  |  |  |  |
| Meshlbeah          |                       | 30      | 6          |                                |              | 7 Employers         |  |  |  |  |
| Emayrah            | 2                     | 30      | 10         |                                | 16           | 10 Employers        |  |  |  |  |
| AL-Rewethea        | 15                    | 20      | 20         |                                | 10           | 3 Employers         |  |  |  |  |
| AL-Boshameh        | 15                    | 20      | 30         |                                | - 10         | e zaprojers         |  |  |  |  |
| Bani Hutat         | 10                    | 50      | 30         | 10                             | 5            | 5 Employers         |  |  |  |  |
| AL-Semeadeh        |                       | 40      | 5          | 10                             |              | 2 Employers         |  |  |  |  |
| AL-Huichem         |                       | 40      | 10         |                                | 5            |                     |  |  |  |  |
| AL-Bongeaeem       |                       | 70      | 3          |                                |              |                     |  |  |  |  |
| ALMouaged/AL-      |                       | 70      |            |                                |              |                     |  |  |  |  |
| Sheragi            |                       | 40      | 30         | 10                             | 15           |                     |  |  |  |  |
| Bureacha           |                       | 45      | 5          | 25                             | 10           |                     |  |  |  |  |
| AL-Serhat          |                       | 30      | 30         | 15                             | 5            |                     |  |  |  |  |
| AL-Sajeah          |                       | 20      | 15         | 10                             | 80           | 15 Reeds Cutting    |  |  |  |  |
| AL-Garij           |                       | 30      | 5          |                                | 20           | 2 Employers         |  |  |  |  |
| AL-                |                       | 50      |            |                                | 20           | 2 Employers         |  |  |  |  |
| Baher/Alseenica    |                       | 15      | 70         |                                |              |                     |  |  |  |  |
| Baher/Aymenelforat | 6                     | 40      | 30         |                                |              |                     |  |  |  |  |
| AL-Busarah         |                       | 30      | 8          | 20                             |              |                     |  |  |  |  |
| AL-Sehagi 1        |                       | 40      | 15         | 40                             |              |                     |  |  |  |  |
| AL-Sehagi 2        |                       | 20      | 30         | 20                             | 8            |                     |  |  |  |  |
| Abu swobat         |                       | 20      | 10         | 70                             |              |                     |  |  |  |  |
| Abu Alnersi        |                       | 15      | 30         | 20                             | 10           |                     |  |  |  |  |
| Hescha             |                       | 15      | 60         |                                |              |                     |  |  |  |  |
| ALSebageah         |                       | 30      | 40         | 25                             |              |                     |  |  |  |  |
| Shuteat            | 5                     | 20      |            |                                |              |                     |  |  |  |  |
| AL-Kearfeaa        | 10                    | 20      | 5          |                                |              |                     |  |  |  |  |
| AL-Wenees          |                       | 35      | 10         | 15                             |              |                     |  |  |  |  |
| Total Percentage   | 5%                    | 35%     | 18.44%     | 7.10%                          | 4.36%        | 2.345%              |  |  |  |  |

Table (1-8) Annual Agricultural Production (ton) of Al-Chibayish Marshland Villages
In Thi-Qar Governorate.

|                       | Ric      | e     | Whea     | at    | Dates    |       | Leaves prod. |       |
|-----------------------|----------|-------|----------|-------|----------|-------|--------------|-------|
| Name of village       | Cropped  | Prod. | Cropped  | Prod. | Cropped  | Prod. | Cropped      | Prod. |
|                       | area     | (ton) | area     | (ton) | area     | (ton) | area         | (ton) |
|                       | (donums) | , ,   | (donums) | , ,   | (donums) |       | (donums)     |       |
| ALBoderag             |          |       |          |       | 40       | 25    | 5            | 15    |
| AL-Mezarea            |          |       |          |       | 25       | 130   | 100          | 50    |
| AL-Sefafaa            |          |       |          |       |          |       |              |       |
| ALMechry              |          |       |          |       | 150      | 75    |              |       |
| Abueiallaa            | 50       | 25    |          |       | 15       | 7.5   |              |       |
| ALDehamsha            |          |       |          |       |          |       |              |       |
| AL-Leawseah           |          |       |          |       | 20       | 10    |              |       |
| ALBanak ALGerby       |          |       |          |       |          |       |              |       |
| Bank AL-shargi        |          |       |          |       |          |       |              |       |
| AL-Kaweah             |          |       |          |       | 40       | 20    |              |       |
| Ebrat AL-Fohud        |          |       |          |       |          |       |              |       |
| AL-Debat              |          |       |          |       |          |       |              |       |
| AL-Buayesh            |          |       |          |       |          |       |              |       |
| Meshlbeah             |          |       |          |       | 5        | 15    |              |       |
| Emayrah               |          |       |          |       | 150      | 45    |              |       |
| AL-Rewethea           |          |       |          |       | 15       | 25    |              |       |
| AL-Boshameh           |          |       | 1000     | 500   | 50       | 5     |              |       |
| Bani Hutat            |          |       |          |       |          |       |              |       |
| AL-Semeadeh           |          |       |          |       |          |       |              |       |
| AL-Huichem            |          |       |          |       |          |       |              |       |
| AL-Bongeaeem          |          |       |          |       |          |       |              |       |
| ALMouaged/AL-Sheragi  |          |       |          |       |          |       |              |       |
| Bureacha              |          |       |          |       |          |       |              |       |
| AL-Serhat             |          |       |          |       |          |       |              |       |
| AL-Sajeah             |          |       |          |       |          |       |              |       |
| AL-Garij              |          |       |          |       |          |       |              |       |
| AL-Baher/Alseenica    |          |       |          |       |          |       |              |       |
| AL-Baher/Aymenelforat | 20       | 10    | 150      | 75    |          |       |              |       |
| AL-Busarah            |          |       |          |       |          |       |              |       |
| AL-Sehagi 1           |          |       |          |       |          |       |              |       |
| AL-Sehagi 2           |          |       |          |       |          |       |              |       |
| Abu swobat            |          |       |          |       |          |       |              |       |
| Abu Alnersi           |          |       |          |       |          |       |              |       |
| Hescha                |          |       |          |       |          |       |              |       |
| ALSebageah            |          |       |          |       |          |       |              |       |
| Shuteat               |          |       | 20       | 10    |          |       |              |       |
| AL-Kearfeaa           |          |       |          |       |          |       | 10           | 30    |
| AL-Wenees             |          |       |          |       |          |       |              |       |
| Total                 |          | 35    |          | 585   |          | 375.5 |              | 95    |

Table (1-9) No. of Livestock Reared in Marshes & Marsh Outskirts in Thi-Qar villages.

| Name of well and      | No. &1    | Kind of Livestock Reare | d      |
|-----------------------|-----------|-------------------------|--------|
| Name of village       | Buffaloes | Cows                    | Sheep  |
| ALBoderag             |           | 65                      |        |
| AL-Mezarea            |           | 138                     |        |
| AL-Sefafaa            | 50        | 80                      |        |
| ALMechry              |           | 300                     | 250    |
| Abueiallaa            | 300       | 250                     | 20     |
| ALDehamsha            | 90        | 270                     | 350    |
| AL-Leawseah           |           | 75                      | 20     |
| ALBanak ALGerby       |           | 350                     | 1300   |
| Bank AL-shargi        | 40        | 95                      |        |
| AL-Kaweah             |           | 285                     | 1384   |
| Ebrat AL-Fohud        | 175       | 250                     |        |
| AL-Debat              | 100       | 200                     | 2000   |
| AL-Buayesh            | 90        | 70                      | 250    |
| Meshlbeah             | 7.0       | 50                      | 1000   |
| Emayrah               | 500       | 300                     | 1500   |
| AL-Rewethea           | 400       | 650                     | 1750   |
| AL-Boshameh           | 1500      | 500                     | 500    |
| Bani Hutat            | 2000      | 1700                    | 700    |
| AL-Semeadeh           | 5         | 50                      | 700    |
| AL-Huichem            | 250       | 1000                    | 200    |
| AL-Bongeaeem          | 16        | 40                      | 200    |
| ALMouaged/AL-Sheragi  | 425       | 270                     |        |
| Bureacha              | 100       | 150                     |        |
| AL-Serhat             | 550       | 1450                    | 300    |
| AL-Sajeah             | 1450      | 500                     |        |
| AL-Garij              |           | 200                     | 215    |
| AL-Baher/Alseenica    | 1700      | 200                     |        |
| AL-Baher/Aymenelforat | 2000      | 50                      | 350    |
| AL-Busarah            | 150       | 500                     | 000    |
| AL-Sehagi 1           | 540       | 530                     |        |
| AL-Sehagi 2           | 750       | 350                     | 100    |
| Abu swobat            | 450       | 329                     | 100    |
| Abu Alnersi           | 750       | 340                     |        |
| Hescha                | 4500      | 1200                    |        |
| ALSebageah            | 1200      | 131                     |        |
| Shuteat               | 50        | 150                     | 250    |
| AL-Kearfeaa           | 60        | 165                     | 250    |
| AL-Wenees             | 250       | 400                     |        |
| Total                 | 20,441    | 13,433                  | 12,439 |
| 1 Otal                | 20,441    | 13,433                  | 12,439 |

Table (1-10) Drinking Water Sources in marhland villages of Thi-Qar governorate.

|                       | Drinking Water Sources |           |        |             |                  |                   |                           |  |
|-----------------------|------------------------|-----------|--------|-------------|------------------|-------------------|---------------------------|--|
| Name of village       | Pipelines              | h/day     | Tanker | per week    | Marsh /<br>River | RO Station        | Cost<br>( dinar<br>per L) |  |
| ALBoderag             |                        |           | ×      | Twice       |                  |                   | 5                         |  |
| AL-Mezarea            |                        |           | ×      | Twice       | ×                |                   | 5                         |  |
| AL-Sefafaa            |                        |           | ×      | Twice       | ×                |                   | 5                         |  |
| ALMechry              | ×                      | 3 hours   | ×      | Three times | ×                |                   | 5                         |  |
| Abueiallaa            | ×                      | 3 hours   |        |             |                  | RO Station        | 5                         |  |
| ALDehamsha            |                        |           |        |             |                  | RO Station        |                           |  |
| AL-Leawseah           |                        |           |        |             |                  | RO Station        |                           |  |
| ALBanak ALGerby       | ×                      | 3 hours   | ×      | Twice       |                  |                   | 3                         |  |
| Bank AL-shargi        | ×                      | 3 hours   |        |             |                  | RO Station        |                           |  |
| AL-Kaweah             | ×                      | 3 hours   | ×      | Twice       |                  |                   | 5                         |  |
| Ebrat AL-Fohud        |                        |           | ×      | Once        |                  |                   | 3                         |  |
| AL-Debat              |                        |           | ×      | Once        | ×                |                   | 3                         |  |
| AL-Buayesh            |                        | 3 hours   | ×      | Once        |                  |                   | 3                         |  |
| Meshlbeah             | ×                      |           | ×      | Once        |                  |                   | 3                         |  |
| Emayrah               |                        |           | ×      | Twice       |                  |                   | 3                         |  |
| AL-Rewethea           |                        |           | ×      | Twice       |                  |                   | 3                         |  |
| AL-Boshameh           |                        |           | ×      | Three times |                  |                   | 3                         |  |
| Bani Hutat            |                        |           | ×      | Three times |                  |                   | 3                         |  |
| AL-Semeadeh           |                        |           | ×      | Twice       |                  |                   | 5                         |  |
| AL-Huichem            |                        |           | ×      | Twice       |                  |                   | 17.5                      |  |
| AL-Bongeaeem          |                        |           | ×      | Three times |                  |                   | 3.5                       |  |
| ALMouaged/AL-Sheragi  |                        |           | ×      | Four times  |                  |                   | 12                        |  |
| Bureacha              | ×                      | 3 hours   | ×      | Fourtimes   |                  |                   |                           |  |
| AL-Serhat             |                        | 0 1100115 | ×      | Once        |                  | R.O<br>Trnsported |                           |  |
| AL-Sajeah             |                        |           |        |             |                  | R.O               |                           |  |
| AL-Garij              |                        |           | ×      | Four times  |                  |                   | 13                        |  |
| AL-Baher/Alseenica    |                        |           | ×      | Three times |                  |                   | 13                        |  |
| AL-Baher/Aymenelforat |                        |           | ×      | Three times |                  |                   | 13                        |  |
| AL-Busarah            |                        |           | ×      | Four times  |                  |                   | 15                        |  |
| AL-Sehagi 1           |                        |           | ×      | Four times  |                  |                   | 20                        |  |
| AL-Sehagi 2           |                        |           | ×      | Four times  |                  |                   | 12                        |  |
| Abu swobat            |                        |           | ×      | Four times  |                  |                   | 25                        |  |
| Abu Alnersi           |                        |           | ×      | Four times  |                  |                   | 13                        |  |
| Hescha                |                        |           | ×      | Four times  |                  |                   | 15                        |  |
| ALSebageah            |                        |           | ×      | Four times  |                  |                   | 15                        |  |
| Shuteat               |                        |           | ×      | Three times |                  |                   | 13                        |  |
| AL-Kearfeaa           |                        |           | ×      | Three times |                  |                   | 13                        |  |
| AL-Wenees             |                        |           | ×      | Three times | ×                |                   |                           |  |
| Total                 | 7                      |           | 33     |             | 5                | 6                 |                           |  |

Table (1-11) Water Sources for Washing and Agriculture in Marshes of Thi-Qar Governorate.

| Name of village       | Wasi      | hing And Agriculture | Water Sources |        |  |
|-----------------------|-----------|----------------------|---------------|--------|--|
| Name of vinage        | Pipelines | Marsh/River          | Tanker        | Others |  |
| ALBoderag             |           | ×                    |               |        |  |
| AL-Mezarea            |           | ×                    |               |        |  |
| AL-Sefafaa            |           | ×                    |               |        |  |
| ALMechry              | ×         | ×                    |               |        |  |
| Abueiallaa            | ×         | ×                    |               |        |  |
| ALDehamsha            | ×         |                      |               |        |  |
| AL-Leawseah           | ×         |                      |               |        |  |
| ALBanak ALGerby       | ×         | ×                    |               |        |  |
| Bank AL-shargi        | ×         |                      |               |        |  |
| AL-Kaweah             | ×         | ×                    |               |        |  |
| Ebrat AL-Fohud        |           | ×                    |               |        |  |
| AL-Debat              |           | ×                    |               |        |  |
| AL-Buayesh            |           | ×                    |               |        |  |
| Meshlbeah             | ×         | ×                    |               |        |  |
| Emayrah               | ×         | ×                    |               |        |  |
| AL-Rewethea           | ×         | ×                    |               |        |  |
| AL-Boshameh           | ×         | ×                    |               |        |  |
| Bani Hutat            | ×         |                      |               |        |  |
| AL-Semeadeh           |           | ×                    |               |        |  |
| AL-Huichem            |           | ×                    |               |        |  |
| AL-Bongeaeem          |           | ×                    |               |        |  |
| ALMouaged/AL-Sheragi  |           | ×                    |               |        |  |
| Bureacha              |           | ×                    |               |        |  |
| AL-Serhat             |           | ×                    |               |        |  |
| AL-Sajeah             |           | ×                    |               |        |  |
| AL-Garij              | ×         | X                    |               |        |  |
| AL-Baher/Alseenica    |           | ×                    |               |        |  |
| AL-Baher/Aymenelforat |           | ×                    |               |        |  |
| AL-Busarah            |           | ×                    |               |        |  |
| AL-Sehagi 1           |           | ×                    |               |        |  |
| AL-Sehagi 2           | ×         | ×                    |               |        |  |
| Abu swobat            |           | ×                    |               |        |  |
| Abu Alnersi           |           | ×                    |               |        |  |
| Hescha                |           | ×                    |               |        |  |
| ALSebageah            |           | X                    |               |        |  |
| Shuteat               |           | X                    |               |        |  |
| AL-Kearfeaa           |           | X                    |               |        |  |
| AL-Wenees             |           | X                    |               |        |  |
| Total                 | 14        | 34                   |               |        |  |

Table (1-12) Drinking Water Quantity and Quality in Marshes of Thi-Qar Governorate.

| Name of village       | Quan       | tity         | Quality    | 7            |
|-----------------------|------------|--------------|------------|--------------|
| Name of vinage        | Sufficient | Insufficient | Acceptable | Unaccaptable |
| ALBoderag             |            | ×            | ×          |              |
| AL-Mezarea            |            | ×            | ×          |              |
| AL-Sefafaa            |            | ×            | ×          |              |
| ALMechry              | ×          |              | ×          |              |
| Abueiallaa            | ×          |              | X          |              |
| ALDehamsha            | ×          |              | X          |              |
| AL-Leawseah           | ×          |              | ×          |              |
| ALBanak ALGerby       | ×          |              | X          |              |
| Bank AL-shargi        | ×          |              | ×          |              |
| AL-Kaweah             |            | ×            |            | ×            |
| Ebrat AL-Fohud        |            | ×            | ×          |              |
| AL-Debat              | ×          |              | ×          |              |
| AL-Buayesh            | ×          |              | X          |              |
| Meshlbeah             | ×          |              | ×          |              |
| Emayrah               | ×          |              | ×          |              |
| AL-Rewethea           | ×          |              | ×          |              |
| AL-Boshameh           | ×          |              | ×          |              |
| Bani Hutat            | ×          |              | ×          |              |
| AL-Semeadeh           | ×          |              | ×          |              |
| AL-Huichem            | ×          |              | ×          |              |
| AL-Bongeaeem          | ×          |              | ×          |              |
| ALMouaged/AL-Sheragi  | ×          |              | ×          |              |
| Bureacha              | ×          |              | ×          |              |
| AL-Serhat             | ×          |              | ×          |              |
| AL-Sajeah             | ×          |              | ×          |              |
| AL-Garij              | ×          |              | X          |              |
| AL-Baher/Alseenica    | ×          |              | ×          |              |
| AL-Baher/Aymenelforat | ×          |              | X          |              |
| AL-Busarah            | ×          |              | X          |              |
| AL-Sehagi 1           | ×          |              | ×          |              |
| AL-Sehagi 2           | ×          |              | ×          |              |
| Abu swobat            | ×          |              | ×          |              |
| Abu Alnersi           | ×          |              | ×          |              |
| Hescha                | ×          |              | ×          |              |
| ALSebageah            | ×          |              | ×          |              |
| Shuteat               | ×          |              | ×          |              |
| AL-Kearfeaa           | ×          |              | ×          |              |
| AL-Wenees             | ×          |              |            | ×            |
| Total                 | 33         | 5            | 36         | 2            |

Table (1-13) Methods of Sanitation used in the Marshes of Thi-Qar Governorate.

|                       | Methods of Sanitation |              |          |                              |  |  |  |
|-----------------------|-----------------------|--------------|----------|------------------------------|--|--|--|
| Name of village       | septic Tanks          | Pit latrines | Sewerage | Direct out side<br>the house |  |  |  |
| ALBoderag             |                       |              |          | ×                            |  |  |  |
| AL-Mezarea            |                       |              | ×        |                              |  |  |  |
| AL-Sefafaa            |                       | ×            |          |                              |  |  |  |
| ALMechry              |                       |              | ×        |                              |  |  |  |
| Abueiallaa            |                       |              | ×        |                              |  |  |  |
| ALDehamsha            |                       |              | ×        |                              |  |  |  |
| AL-Leawseah           |                       |              | ×        |                              |  |  |  |
| ALBanak ALGerby       |                       |              | ×        |                              |  |  |  |
| Bank AL-shargi        |                       |              | ×        |                              |  |  |  |
| AL-Kaweah             |                       |              | ×        |                              |  |  |  |
| Ebrat AL-Fohud        |                       |              |          | ×                            |  |  |  |
| AL-Debat              |                       |              | ×        |                              |  |  |  |
| AL-Buayesh            |                       |              |          | ×                            |  |  |  |
| Meshlbeah             |                       |              |          | ×                            |  |  |  |
| Emayrah               |                       |              | ×        |                              |  |  |  |
| AL-Rewethea           |                       |              | ×        |                              |  |  |  |
| AL-Boshameh           |                       |              | ×        |                              |  |  |  |
| Bani Hutat            |                       |              | ×        |                              |  |  |  |
| AL-Semeadeh           |                       |              |          | ×                            |  |  |  |
| AL-Huichem            |                       | ×            |          |                              |  |  |  |
| AL-Bongeaeem          |                       |              |          | ×                            |  |  |  |
| ALMouaged/AL-Sheragi  |                       |              |          | ×                            |  |  |  |
| Bureacha              |                       |              |          | ×                            |  |  |  |
| AL-Serhat             |                       | ×            |          |                              |  |  |  |
| AL-Sajeah             |                       |              |          | ×                            |  |  |  |
| AL-Garij              | ×                     |              | ×        |                              |  |  |  |
| AL-Baher/Alseenica    | ,                     | ×            | ,        |                              |  |  |  |
| AL-Baher/Aymenelforat |                       | ×            |          |                              |  |  |  |
| AL-Busarah            |                       |              |          | ×                            |  |  |  |
| AL-Sehagi 1           |                       | ×            |          | ^                            |  |  |  |
| AL-Sehagi 2           |                       | ,            | ×        |                              |  |  |  |
| Abu swobat            |                       | ×            |          |                              |  |  |  |
| Abu Alnersi           |                       |              |          | ×                            |  |  |  |
| Hescha                |                       | ×            |          | ^                            |  |  |  |
| ALSebageah            |                       |              |          | ×                            |  |  |  |
| Shuteat               |                       | ×            |          | ^                            |  |  |  |
| AL-Kearfeaa           |                       | ×            |          |                              |  |  |  |
| AL-Wenees             |                       | ×            |          |                              |  |  |  |
| Total                 | 1                     | 11           | 15       | 12                           |  |  |  |
| Total                 | 1                     | 11           | 13       | 12                           |  |  |  |

 $\begin{tabular}{ll} Table (1-14) No. of Primary Schools and No. of Pupils \& Teachers in Marshland Villages \\ of Thi-Qar Governorate. \\ \end{tabular}$ 

| Name of village    | Available | Not<br>available | NO. OF<br>Schools | NO. OF<br>Pupils | NO. OF<br>Teachers | NO. OF<br>Classes | Distance to<br>the nearst<br>school ( KM) |
|--------------------|-----------|------------------|-------------------|------------------|--------------------|-------------------|---|
| ALBoderag          |           | ×                |                   |                  |                    |                   | 1   |
| AL-Mezarea         | ×         |                  | 1                 | 150              | 15                 | 6                 |   |
| AL-Sefafaa         |           | ×                |                   |                  |                    |                   |   |
| ALMechry           |           | ×                |                   |                  |                    |                   | 1   |
| Abueiallaa         | ×         |                  | 1                 | 595              | 20                 | 11                |   |
| ALDehamsha         |           | ×                |                   |                  |                    |                   | 2   |
| AL-Leawseah        |           | ×                |                   |                  |                    |                   | 3   |
| ALBanak            |           |                  |                   |                  |                    |                   |   |
| ALGerby            | ×         |                  | 2                 | 470              | 31                 | 9                 |   |
| Bank AL-shargi     |           | ×                |                   |                  |                    |                   | 1   |
| AL-Kaweah          | ×         |                  | 1                 | 320              | 15                 | 9                 |   |
| Ebrat AL-Fohud     |           | ×                |                   |                  |                    |                   | 9   |
| AL-Debat           | ×         |                  | 1                 | 100              | 5                  | 8                 |   |
| AL-Buayesh         | ×         |                  | 1                 | 45               | 61                 | 21                |   |
| Meshlbeah          | ×         |                  | 1                 | 70               | 5                  | 2                 |   |
| Emayrah            | ×         |                  | 2                 | 600              | 23                 | 13                |   |
| AL-Rewethea        | ×         |                  | 1                 | 225              | 15                 | 10                |   |
| AL-Boshameh        | ×         |                  | 1                 | 150              | 8                  | 6                 |   |
| Bani Hutat         | ×         |                  | 2                 | 150              | 12                 | 8                 |   |
| AL-Semeadeh        |           | ×                |                   |                  |                    | -                 | 5   |
| AL-Huichem         | ×         |                  | 1                 | 500              | 14                 | 8                 |   |
| AL-Bongeaeem       | ×         |                  | 1                 | 200              | 7                  | 7                 |   |
| AL                 |           |                  |                   |                  |                    |                   |   |
| Mouaged/AL-        |           |                  |                   |                  |                    |                   |   |
| Sheragi            |           | ×                |                   |                  |                    |                   | 1.5                                       |
| Bureacha           |           | ×                |                   |                  |                    |                   | 10  |
| AL-Serhat          |           | ×                |                   |                  |                    |                   | 2   |
| AL-Sajeah          |           | ×                |                   |                  |                    |                   | 1.5                                       |
| AL-Garij           | ×         |                  | 2                 | 230              | 18                 | 7                 |   |
| AL-                |           |                  |                   |                  |                    |                   |   |
| Baher/Alseenica    |           | ×                |                   |                  |                    |                   | 1.5                                       |
| AL-                |           |                  |                   |                  |                    |                   |   |
| Baher/Aymenelforat | ×         |                  | 1                 | 65               | 8                  | 6                 |   |
| AL-Busarah         |           | ×                |                   |                  |                    |                   | 1   |
| AL-Sehagi 1        |           | ×                |                   |                  |                    |                   | 1   |
| AL-Sehagi 2        | ×         |                  | 1                 | 60               | 11                 | 8                 |   |
| Abu swobat         | ×         |                  | 1                 | 60               | 3                  | 2                 |   |
| Abu Alnersi        | ×         |                  | 1                 | 60               | 4                  | 2                 |   |
| Hescha             |           | ×                |                   |                  |                    |                   | 7   |
| ALSebageah         | ×         |                  | 1                 | 60               | 3                  | 3                 |   |
| Shuteat            |           | ×                |                   |                  |                    |                   | 8   |
| AL-Kearfeaa        | ×         |                  | 1                 | 70               | 7                  | 6                 |   |
| AL-Wenees          |           | ×                |                   |                  |                    |                   | 15  |
| Total              | 20        | 18               | 24                | 4180             | 285                | 152               |   |

Table (1-15) Materials Used for School's Building and the Status of the schools now in Qar marshland villages.

| Name of village       | Main N | Aaterial of bu | ilding | School status now |            |      |  |
|-----------------------|--------|----------------|--------|-------------------|------------|------|--|
|                       | Clay   | Bricks         | Reeds  | Good              | Acceptable | Poor |  |
| ALBoderag             |        |                |        |                   |            |      |  |
| AL-Mezarea            |        | ×              |        | ×                 |            |      |  |
| AL-Sefafaa            |        |                |        |                   |            |      |  |
| ALMechry              |        |                |        |                   |            |      |  |
| Abueiallaa            |        | ×              |        |                   | ×          |      |  |
| ALDehamsha            |        |                |        |                   |            |      |  |
| AL-Leawseah           |        |                |        |                   |            |      |  |
| ALBanak ALGerby       |        | 2×             |        | ×                 |            |      |  |
| Bank AL-shargi        |        |                |        |                   |            |      |  |
| AL-Kaweah             |        | ×              |        |                   |            | ×    |  |
| Ebrat AL-Fohud        |        |                |        |                   |            |      |  |
| AL-Debat              |        | ×              |        | ×                 |            |      |  |
| AL-Buayesh            |        | ×              |        | ×                 |            |      |  |
| Meshlbeah             |        |                | X      |                   |            | ×    |  |
| Emayrah               |        | 2×             |        | ×                 |            |      |  |
| AL-Rewethea           |        | ×              |        | ×                 |            |      |  |
| AL-Boshameh           |        | ×              |        | ×                 |            |      |  |
| Bani Hutat            |        | 2×             |        | ×                 |            |      |  |
| AL-Semeadeh           |        |                |        |                   |            |      |  |
| AL-Huichem            |        | ×              |        |                   |            | ×    |  |
| AL-Bongeaeem          |        | ×              |        |                   | ×          |      |  |
| ALMouaged/AL-Sheragi  |        |                |        |                   |            |      |  |
| Bureacha              |        |                |        |                   |            |      |  |
| AL-Serhat             |        |                |        |                   |            |      |  |
| AL-Sajeah             |        |                |        |                   |            |      |  |
| AL-Garij              |        | 2×             |        | ×                 |            |      |  |
| AL-Baher/Alseenica    |        |                |        |                   |            |      |  |
| AL-Baher/Aymenelforat |        | ×              |        | ×                 |            |      |  |
| AL-Busarah            |        |                |        |                   |            |      |  |
| AL-Sehagi 1           |        |                |        |                   |            |      |  |
| AL-Sehagi 2           |        | ×              |        |                   | ×          |      |  |
| Abu swobat            | ×      |                |        |                   |            | ×    |  |
| Abu Alnersi           | ×      |                |        |                   |            | ×    |  |
| Hescha                |        |                |        |                   |            |      |  |
| ALSebageah            |        |                | ×      |                   |            | ×    |  |
| Shuteat               |        |                |        |                   |            |      |  |
| AL-Kearfeaa           |        | ×              |        | ×                 |            |      |  |
| AL-Wenees             |        |                |        |                   |            |      |  |
| Total                 | 2      | 20             | 2      | 11                | 3          | 6    |  |

Table (1-16) Drawbacks of Primary Schools in Marshland Villages in Thi-Qar Governorate.

|                 |      |              |              | Insufficient   | Insufficient | Problems |                 |
|-----------------|------|--------------|--------------|----------------|--------------|----------|-----------------|
| Name of village | Very | Insufficient | Insufficient | administrative | no. of       | with     |                 |
| S 1             | Far  | Space        | Furniture    | staff          | Teachers     | Building | Others          |
| ALBoderag       |      |              |              |                |              |          | Lack of Service |
| AL-Mezarea      |      |              |              |                |              |          | Lack of Service |
| AL-Sefafaa      |      | ×            | ×            |                |              |          | Lack of Service |
| ALMechry        |      | ×            | ×            |                |              |          | Lack of Service |
| Abueiallaa      |      | ×            | ×            |                |              |          | Lack of Service |
| ALDehamsha      | ×    | ×            |              |                |              |          | Lack of Service |
| AL-Leawseah     |      | ×            | ×            |                |              |          | Lack of Service |
| ALBanak         |      |              |              |                |              |          |                 |
| ALGerby         |      | ×            | ×            |                |              |          |                 |
| Bank AL-shargi  |      | ×            | ×            |                |              | ×        | Small building  |
| AL-Kaweah       |      | ×            | ×            |                |              | ×        | J               |
| Ebrat AL-Fohud  | ×    | ×            |              |                |              |          |                 |
| AL-Debat        |      |              |              | ×              | ×            |          |                 |
| AL-Buayesh      |      | ×            | ×            |                | ×            | ×        |                 |
| Meshlbeah       |      | ×            | ×            |                |              | ×        |                 |
| Emayrah         |      | ×            | ×            |                |              | ×        | Small building  |
| AL-Rewethea     |      | ×            | ×            | ×              | ×            |          |                 |
| AL-Boshameh     |      |              |              |                | ×            |          |                 |
| Bani Hutat      | ×    | ×            |              | ×              | ×            | ×        |                 |
| AL-Semeadeh     | ×    | ×            | ×            | ×              | ×            | ×        | Old building    |
| AL-Huichem      |      |              | ×            |                |              | ×        | No electtricity |
| AL-Bongeaeem    | ×    | ×            | ×            |                |              | ×        |                 |
| AL              |      |              |              |                |              |          |                 |
| Mouaged/AL-     |      |              |              |                |              |          |                 |
| Sheragi         | ×    | ×            | ×            | ×              | ×            |          |                 |
| Bureacha        | ×    | ×            | ×            | ×              |              | ×        |                 |
| AL-Serhat       | ×    | ×            | ×            | ×              | ×            | ×        |                 |
| AL-Sajeah       |      | ×            | ×            |                |              | ×        | Small building  |
| AL-Garij        | ×    |              |              |                |              |          | <b>.</b> _      |
| AL-             |      |              |              |                |              |          |                 |
| Baher/Alseenica |      |              | ×            | ×              |              |          |                 |
| AL-             |      |              |              |                |              |          |                 |
| Baher/Aymenelf  |      |              |              |                |              |          |                 |
| orat            |      | ×            | ×            |                | ×            | ×        | Lack of Service |
| AL-Busarah      |      | ×            | ×            |                | ×            | ×        |                 |
| AL-Sehagi 1     |      | ×            | ×            |                | ×            |          | Small building  |
| AL-Sehagi 2     |      |              | ×            |                | ×            |          | Lack of Service |
| Abu swobat      |      | ×            | ×            | ×              | ×            | ×        |                 |
| Abu Alnersi     |      |              |              |                |              |          | No pupils       |
| Hescha          |      | ×            | ×            | ×              | ×            | ×        | Lack of Service |
| ALSebageah      | ×    |              |              |                |              |          |                 |
| Shuteat         |      |              |              |                |              |          | Lack of Service |
| AL-Kearfeaa     | ×    |              |              |                |              |          |                 |
| AL-Wenees       |      |              |              |                |              |          |                 |
| Total           | 11   | 25           | 25           | 10             | 14           | 16       |                 |

 $Table\ (1-17)\ Electricity\ Sources\ in\ Marshland\ Villages\ in\ Thi-Qar\ Governorate\ and\ its$   $Frequency\ of\ Availabilty.$ 

| Name of village           | Notional and  | Private   | No Electricity | Frequency     |
|---------------------------|---------------|-----------|----------------|---------------|
| AT De Jesse               | National grid | Generator | No Electricity | Hours Per Day |
| ALBoderag<br>AL-Mezarea   | ×             | X         |                | 11            |
| AL-Niezarea<br>AL-Sefafaa | ×             | ×         |                |               |
| AL-Seraraa<br>ALMechry    | ×             | X         |                | 11<br>9       |
| Abueiallaa                | ×             | X         |                | 9             |
| ALDehamsha                | ×             | X         |                | 9             |
|                           | ×             | ×         |                |               |
| AL-Leawseah               | X             | X         |                | 9             |
| ALBanak ALGerby           | ×             | ×         |                | 12            |
| Bank AL-shargi            | ×             | ×         |                | 9             |
| AL-Kaweah                 | ×             | ×         |                | 9             |
| Ebrat AL-Fohud            |               | X         | ×              |               |
| AL-Debat                  | ×             | ×         |                | 9             |
| AL-Buayesh                | ×             | ×         |                | 12            |
| Meshlbeah                 | ×             | ×         |                | 8             |
| Emayrah                   | ×             | ×         |                | 9             |
| AL-Rewethea               | ×             | ×         |                | 9             |
| AL-Boshameh               | ×             | ×         |                | 9             |
| Bani Hutat                | ×             | X         |                | 9             |
| AL-Semeadeh               | ×             | ×         |                | 9             |
| AL-Huichem                | ×             | ×         |                | 8             |
| AL-Bongeaeem              | ×             | ×         |                | 9             |
| ALMouaged/AL-Sheragi      | ×             | ×         |                | 8             |
| Bureacha                  | ×             | ×         |                | 9             |
| AL-Serhat                 | ×             | ×         |                | 9             |
| AL-Sajeah                 | ×             | ×         |                | 9             |
| AL-Garij                  | ×             | ×         |                | 8             |
| AL-Baher/Alseenica        |               |           | ×              |               |
| AL-Baher/Aymenelforat     | ×             | ×         |                | 9             |
| AL-Busarah                | ×             | ×         |                | 9             |
| AL-Sehagi 1               | ×             | ×         |                | 9             |
| AL-Sehagi 2               | ×             | ×         |                | 9             |
| Abu swobat                |               | ×         | ×              | 3             |
| Abu Alnersi               |               | ×         | ×              | 2             |
| Hescha                    |               | ×         | ×              |               |
| ALSebageah                |               | ×         | ×              |               |
| Shuteat                   | ×             | ×         |                | 9             |
| AL-Kearfeaa               | ×             | ×         |                | 9             |
| AL-Wenees                 |               | ×         | ×              |               |
| Total                     | 31            | 37        | 7              |               |
| Total                     | JI            | JI        | ,              |               |

Table (1-18) Availability of Health Center in villages & Distance to the nearest Health Center (KM) in Thi-Qar governorate.

| Name of village       |     |    | Distance to the nearest | How people ac | cess health centers |
|-----------------------|-----|----|-------------------------|---------------|---------------------|
| Name of vinage        | Yes | No | health Center           | Walking       | Cars                |
| ALBoderag             |     | ×  | 10                      |               | ×                   |
| AL-Mezarea            |     | ×  | 10                      |               | ×                   |
| AL-Sefafaa            |     | ×  | 9                       |               | ×                   |
| ALMechry              |     | ×  | 7                       |               | ×                   |
| Abueiallaa            |     | ×  | 5                       |               | ×                   |
| ALDehamsha            |     | ×  | 3                       |               | ×                   |
| AL-Leawseah           |     | ×  | 2                       |               | ×                   |
| ALBanak ALGerby       |     | ×  | 5                       |               | ×                   |
| Bank AL-shargi        |     | ×  | 2.5                     |               | ×                   |
| AL-Kaweah             |     | ×  | 4                       |               | ×                   |
| Ebrat AL-Fohud        |     | ×  | 9                       |               | ×                   |
| AL-Debat              |     | ×  | 7                       |               | ×                   |
| AL-Buayesh            |     | ×  | 6                       |               | ×                   |
| Meshlbeah             |     | ×  | 5                       |               | ×                   |
| Emayrah               |     | ×  | 4                       |               | ×                   |
| AL-Rewethea           |     | ×  | 3                       |               | ×                   |
| AL-Boshameh           |     | ×  | 4                       |               | ×                   |
| Bani Hutat            |     | ×  | 1,25                    | ×             | ×                   |
| AL-Semeadeh           |     | ×  | 5                       | ×             | ×                   |
| AL-Huichem            | ×   |    |                         | ×             |                     |
| AL-Bongeaeem          |     | ×  | 1,5                     | ×             |                     |
| ALMouaged/AL-Sheragi  |     | ×  | 2,5                     |               | ×                   |
| Bureacha              |     | ×  | 4                       |               | ×                   |
| AL-Serhat             |     | ×  | 1,5                     |               | ×                   |
| AL-Sajeah             |     | ×  | 2,5                     | ×             | ×                   |
| AL-Garij              | ×   |    | 1                       | ×             | ×                   |
| AL-Baher/Alseenica    |     | ×  | 1,5                     | ×             |                     |
| AL-Baher/Aymenelforat |     | ×  | 5                       |               | ×                   |
| AL-Busarah            |     | ×  | 2                       | ×             | ×                   |
| AL-Sehagi 1           |     | ×  | 1,5                     |               | ×                   |
| AL-Sehagi 2           |     | ×  | 2                       | ×             | ×                   |
| Abu swobat            |     | ×  | 3                       |               | ×                   |
| Abu Alnersi           |     | ×  | 5                       |               | ×                   |
| Hescha                |     | ×  | 7                       |               | ×                   |
| ALSebageah            |     | ×  | 8                       |               | ×                   |
| Shuteat               |     | ×  | 20                      |               | ×                   |
| AL-Kearfeaa           |     | ×  | 10                      |               | ×                   |
| AL-Wenees             |     | ×  | 30                      |               | ×                   |
| Total                 | 2   | 36 |                         |               |                     |

Table (1-19) Health Centers Status (Curing and Medical Staff) in Thi-Qar governorate.

|                       | C         | Cure         | Medical Staff |              |  |
|-----------------------|-----------|--------------|---------------|--------------|--|
| Name of village       | Suficient | Insufficient | Suficient     | Insufficient |  |
| ALBoderag             |           | ×            | ×             |              |  |
| AL-Mezarea            |           | ×            | ×             |              |  |
| AL-Sefafaa            |           | ×            | ×             |              |  |
| ALMechry              |           | ×            | ×             |              |  |
| Abueiallaa            |           | ×            | ×             |              |  |
| ALDehamsha            |           | ×            | ×             |              |  |
| AL-Leawseah           |           | ×            | ×             |              |  |
| ALBanak ALGerby       |           | ×            | ×             |              |  |
| Bank AL-shargi        |           | ×            | ×             |              |  |
| AL-Kaweah             |           | ×            | ×             |              |  |
| Ebrat AL-Fohud        |           | ×            | ×             |              |  |
| AL-Debat              |           | ×            | ×             |              |  |
| AL-Buayesh            |           | ×            | ×             |              |  |
| Meshlbeah             |           | ×            | ×             |              |  |
| Emayrah               |           | ×            | ×             |              |  |
| AL-Rewethea           |           | ×            | ×             |              |  |
| AL-Boshameh           |           | ×            | ×             |              |  |
| Bani Hutat            |           | ×            | ×             |              |  |
| AL-Semeadeh           |           | ×            |               | ×            |  |
| AL-Huichem            |           | ×            |               | ×            |  |
| AL-Bongeaeem          |           | ×            |               | ×            |  |
| ALMouaged/AL-Sheragi  |           | ×            | ×             |              |  |
| Bureacha              |           | ×            | ×             |              |  |
| AL-Serhat             |           | ×            |               | ×            |  |
| AL-Sajeah             |           | ×            | ×             |              |  |
| AL-Garij              |           | ×            |               | ×            |  |
| AL-Baher/Alseenica    |           | ×            |               | ×            |  |
| AL-Baher/Aymenelforat |           | ×            | ×             |              |  |
| AL-Busarah            |           | ×            | ×             |              |  |
| AL-Sehagi 1           |           | ×            | ×             |              |  |
| AL-Sehagi 2           |           | ×            | ×             |              |  |
| Abu swobat            |           | ×            | ×             |              |  |
| Abu Alnersi           |           | ×            | ×             |              |  |
| Hescha                |           | ×            | ×             |              |  |
| ALSebageah            |           | ×            | ×             |              |  |
| Shuteat               |           | ×            | ×             |              |  |
| AL-Kearfeaa           |           | ×            | ×             |              |  |
| AL-Wenees             |           | ×            | ×             |              |  |
| Total                 |           | 38           | 32            | 6            |  |

Table (1-20) Health Centers (Building Materials and Condition) in Thi-Qar governorate – 2007 (survey)

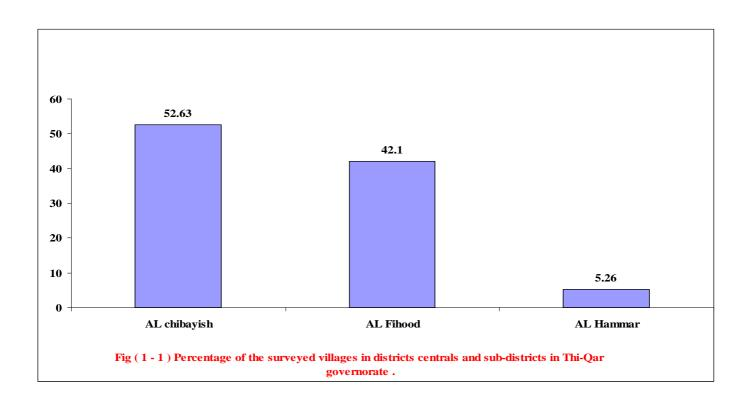
| Name of village       |                   | Status |            |
|-----------------------|-------------------|--------|------------|
| Name of vinage        | Material / Bricks | Good   | Acceptable |
| ALBoderag             | ×                 |        | ×          |
| AL-Mezarea            | X                 |        | ×          |
| AL-Sefafaa            | ×                 |        | ×          |
| ALMechry              | X                 |        | ×          |
| Abueiallaa            | ×                 |        | ×          |
| ALDehamsha            | ×                 |        | ×          |
| AL-Leawseah           | ×                 |        | ×          |
| ALBanak ALGerby       | ×                 |        | ×          |
| Bank AL-shargi        | ×                 |        | ×          |
| AL-Kaweah             | ×                 |        | ×          |
| Ebrat AL-Fohud        | ×                 |        | ×          |
| AL-Debat              | ×                 |        | ×          |
| AL-Buayesh            | ×                 |        | ×          |
| Meshlbeah             | ×                 |        | ×          |
| Emayrah               | ×                 |        | ×          |
| AL-Rewethea           | ×                 |        | ×          |
| AL-Boshameh           | ×                 |        | ×          |
| Bani Hutat            | ×                 |        | ×          |
| AL-Semeadeh           | ×                 | ×      |            |
| AL-Huichem            | ×                 | ×      |            |
| AL-Bongeaeem          | ×                 | ×      |            |
| ALMouaged/AL-Sheragi  | ×                 | ×      |            |
| Bureacha              | ×                 |        | ×          |
| AL-Serhat             | ×                 |        | ×          |
| AL-Sajeah             | ×                 | ×      |            |
| AL-Garij              | ×                 | ×      |            |
| AL-Baher/Alseenica    | ×                 | ×      |            |
| AL-Baher/Aymenelforat | ×                 |        | ×          |
| AL-Busarah            | ×                 |        | ×          |
| AL-Sehagi 1           | X                 |        | ×          |
| AL-Sehagi 2           | ×                 |        | ×          |
| Abu swobat            | ×                 |        | ×          |
| Abu Alnersi           | ×                 |        | ×          |
| Hescha                | ×                 |        | ×          |
| ALSebageah            | ×                 |        | ×          |
| Shuteat               | ×                 |        | ×          |
| AL-Kearfeaa           | ×                 |        | ×          |
| AL-Wenees             | ×                 |        | ×          |
| Total                 | 38                | 7      | 31         |

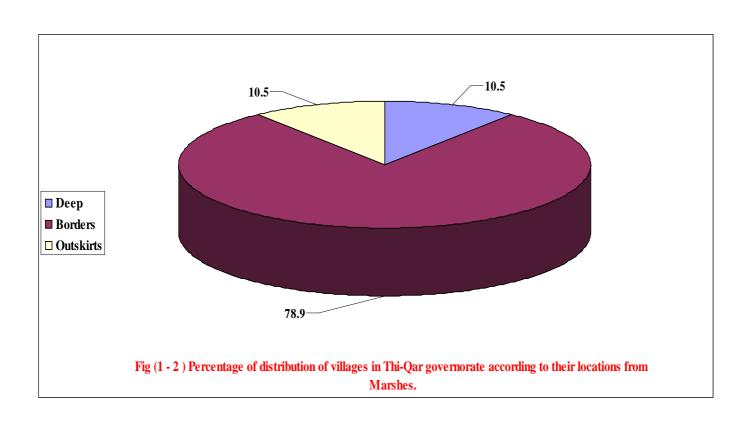
Table (1-21) Main Problems with the Health Centers in Marshland Villages in Thi-Qar Governorate.

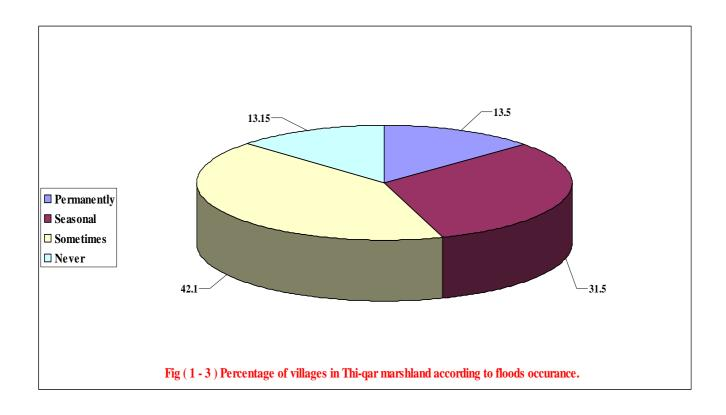
| Name of village ALBoderag | Far<br>Center | Always | of Medical |                            |                     |                    |                 |
|---------------------------|---------------|--------|------------|----------------------------|---------------------|--------------------|-----------------|
| AI Roderag                | Center        | ()non  | Staff      | Insufficient<br>Medication | Lack of Specialists | Center<br>Building | Others          |
|                           |               | Open   | Stail      |                            |                     | Dunung             | Crowded         |
| AL-Mezarea                | ×             |        |            | ×                          | X                   |                    | Crowded         |
| AL-Mezarea<br>AL-Sefafaa  | ×             |        |            | ×                          | X                   |                    | Crowded         |
|                           | ×             |        |            | ×                          | X                   |                    |                 |
| ALMechry<br>Abueiallaa    | ×             |        |            | ×                          | X                   |                    | Crowded Crowded |
|                           | ×             |        |            | ×                          | ×                   |                    |                 |
| ALDehamsha                | ×             |        |            | ×                          | ×                   |                    | Crowded         |
| AL-Leawseah               | ×             |        |            | ×                          | ×                   |                    | Crowded         |
| ALBanak ALGerby           | ×             |        |            | ×                          | ×                   |                    | Crowded         |
| Bank AL-shargi            | ×             |        |            | ×                          | ×                   |                    | Crowded         |
| AL-Kaweah                 | ×             |        |            | ×                          | ×                   |                    | Crowded         |
| Ebrat AL-Fohud            | ×             |        |            | ×                          | ×                   |                    | Crowded         |
| AL-Debat                  | ×             |        |            | ×                          | ×                   |                    | Crowded         |
| AL-Buayesh                | ×             |        |            | ×                          | ×                   |                    | Crowded         |
| Meshlbeah                 | ×             |        |            | ×                          | ×                   |                    | Crowded         |
| Emayrah                   | ×             |        |            | ×                          | ×                   |                    | Crowded         |
| AL-Rewethea               | ×             |        | ×          | ×                          | ×                   |                    | Crowded         |
| AL-Boshameh               |               |        | ×          | ×                          | ×                   |                    | Crowded         |
| Bani Hutat                | ×             | ×      | ×          | ×                          | ×                   |                    |                 |
| AL-Semeadeh               |               | ×      | ×          | ×                          | ×                   |                    |                 |
| AL-Huichem                |               | ×      |            | ×                          | ×                   |                    |                 |
| AL-Bongeaeem              | ×             |        |            | ×                          | ×                   |                    | Crowded         |
| ALMouaged/AL-<br>Sheragi  | ×             |        |            | ×                          | ×                   |                    | Crowded         |
| Bureacha                  | ×             |        |            | ×                          | ×                   |                    | Crowded         |
| AL-Serhat                 | ×             |        |            | ×                          | ×                   |                    | Crowded         |
| AL-Sajeah                 |               |        | ×          | ×                          | ×                   |                    | Crowded         |
| AL-Garij                  | ×             |        | ×          | ×                          | ×                   |                    | Crowded         |
| AL-Baher/Alseenica        | ×             |        | ×          | ×                          | ×                   |                    | Crowded         |
| AL-                       | ^             |        | ^          | ~                          |                     |                    | Crowded         |
| Baher/Aymenelforat        |               |        |            | ×                          | ×                   |                    |                 |
| AL-Busarah                |               |        | ×          | ×                          | ×                   |                    | Crowded         |
| AL-Sehagi 1               |               |        | ×          | ×                          | ×                   |                    | Crowded         |
| AL-Sehagi 2               | ×             |        |            | ×                          | ×                   |                    | Crowded         |
| Abu swobat                | ×             |        |            | ×                          | ×                   |                    | Crowded         |
| Abu Alnersi               | ×             |        |            | ×                          | ×                   |                    | Crowded         |
| Hescha                    | ×             |        |            | ×                          | ×                   |                    | Crowded         |
| ALSebageah                | ×             |        |            | ×                          | ×                   |                    | Crowded         |
| Shuteat                   | ×             |        |            | ×                          | ×                   |                    | Crowded         |
| AL-Kearfeaa               | ×             |        |            | ×                          | ×                   |                    | Crowded         |
| AL-Wenees                 | ×             |        |            | ×                          | ×                   |                    | Crowded         |
| Total                     | 31            | 3      | 9          | 38                         | 38                  |                    |                 |

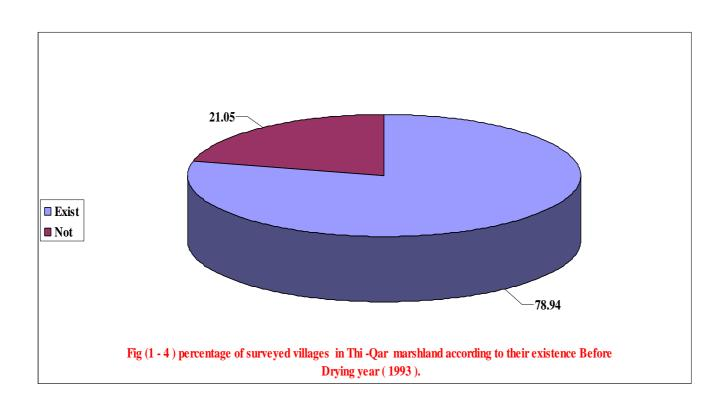
# 1. B. Figures

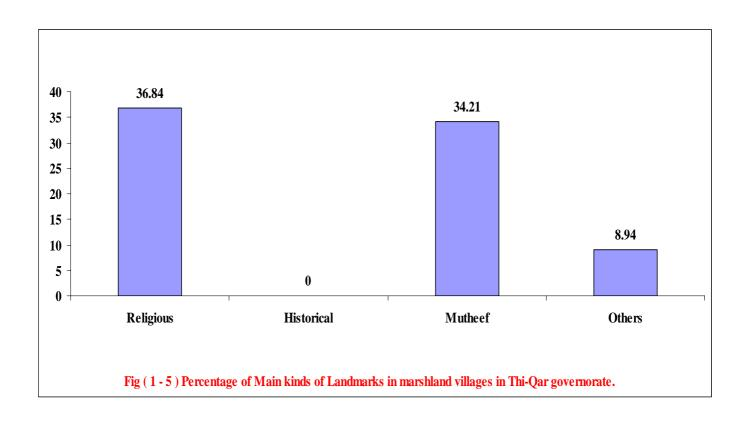
| Fig. | Content  |
|------|--|
| No.  |  |
| 1-1  | Percentage of the surveyed villages in districts centerals and sub districts in Thi-Qar governorate.   |
| 1-2  | Percentage of distribution of villages in Thi-Qar governorate according to their locations from marshes.   |
| 1-3  | Percentage of the surveyed villages in Thi-Qar marshland according to Floods occurrence.   |
| 1-4  | Percentage of the surveyed villages in Thi-Qar marshland according to their existence before drying year (1993).   |
| 1-5  | Percentage of main kinds of landmarks in marshland villages in Thi-Qar governorate.  |
| 1-6  | Percentage of kind of effects in Thi-Qar marshland villages due to the policies of the previous regime.  |
| 1-7  | Facts about marshland villages population in Thi-Qar governorate   |
| 1-8  | Percentage of returnees up to 2006 from those left after 1993 in Thi-Qar marshland villages.   |
| 1-9  | Percentage of AL-Wafideen (new residents living in villages other than their original ones) to total returnees in Thi-Qar marshland villages.                                      |
| 1-10 | Percentage of the surveyed villages' population according to their livelihood activities in Thi-Qar marshland.   |
| 1-11 | Numbers of livestock reared in Thi-Qar surveyed marshland villages.  |
| 1-12 | Percentage of annual agricultural production in Thi-Qar marshland surveyed villages.   |
| 1-13 | Percentage of the surveyed villages according to the drinking water sources in Thi-Qar marshland.  |
| 1-14 | Percentage of the surveyed villages according to washing &Agriculture water sources in Thi-Qar marshland.  |
| 1-15 | Percentage of the surveyed villages according to drinking water sufficiency in Thi-Qar marshland.  |
| 1-16 | Percentage of the surveyed villages according to drinking water quality in Thi-Qar marshland.  |
| 1-17 | Percentage of the surveyed villages according to used methods of Sanitation in Thi-Qar marshland.  |
| 1-18 | Percentage of the surveyed villages according to availability of primary schools in Thi-<br>Qar marshland.   |
| 1-19 | Percentage of primary schools in the surveyed villages in Thi-Qar marshland according to the kinds of materials used in their buildings.   |
| 1-20 | Percentage of primary schools according to their current status in Thi-Qar surveyed marshland villages.  |
| 1-21 | Percentage of the surveyed marshland villages in Thi-Qar governorate according to primary schools problems facing their inhabitants. (as indicated by the inhabitants themselves). |
| 1-22 | Percentage of the surveyed marshland villages in Thi-Qar marshland according to electricity sources.   |
| 1-23 | Percentage of the surveyed marshland villages in Thi-Qar marshland according to availability of health centers.  |
| 1-24 | Percentage of the surveyed marshland villages in Thi-Qar marshland according to the health centers problems facing them. (As indicated by the inhabitants themselves).             |

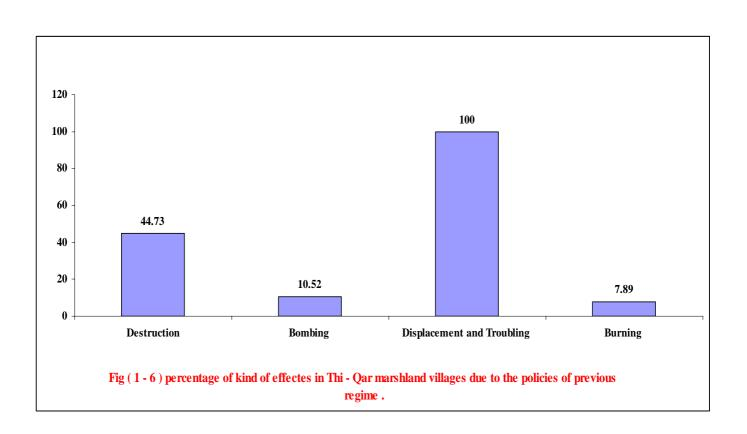


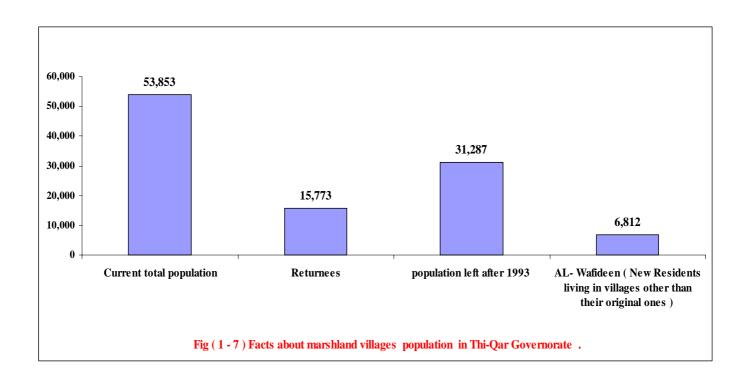


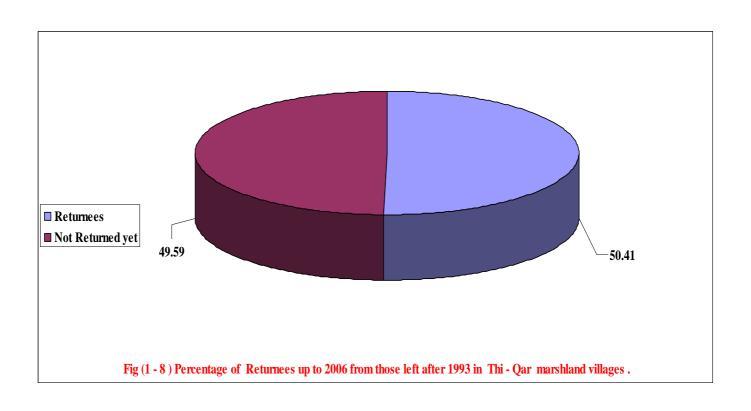


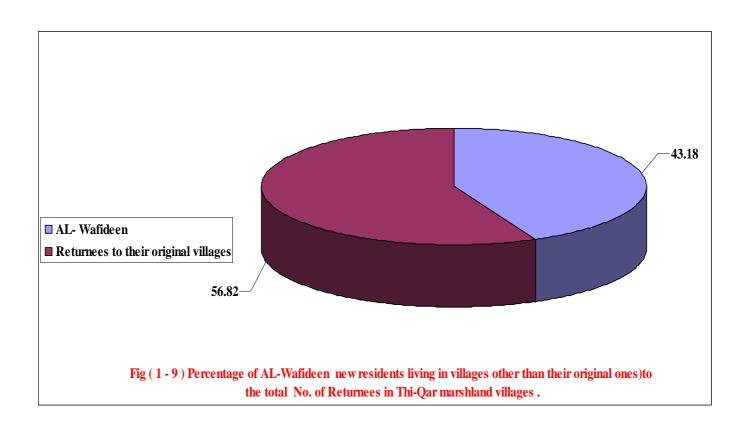


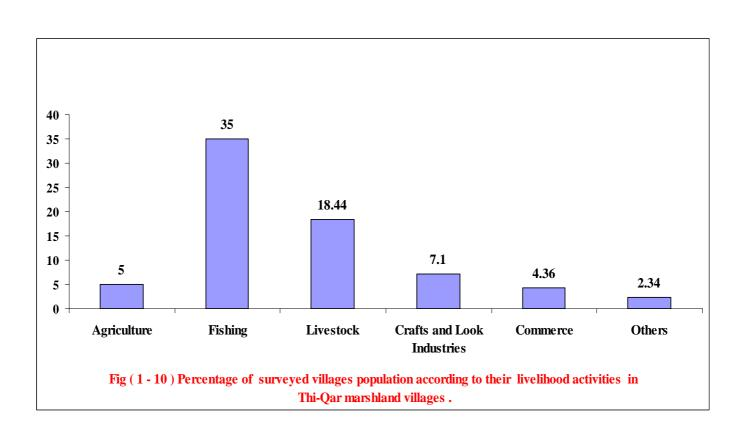


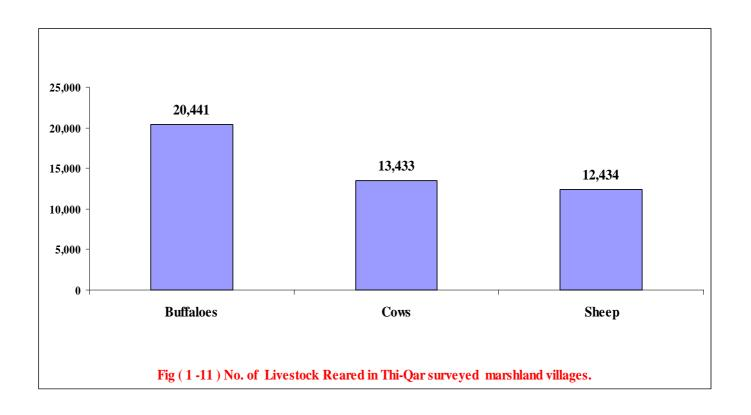


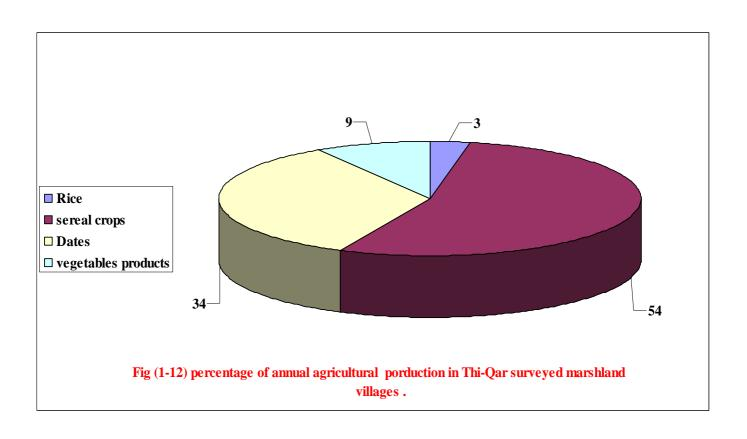


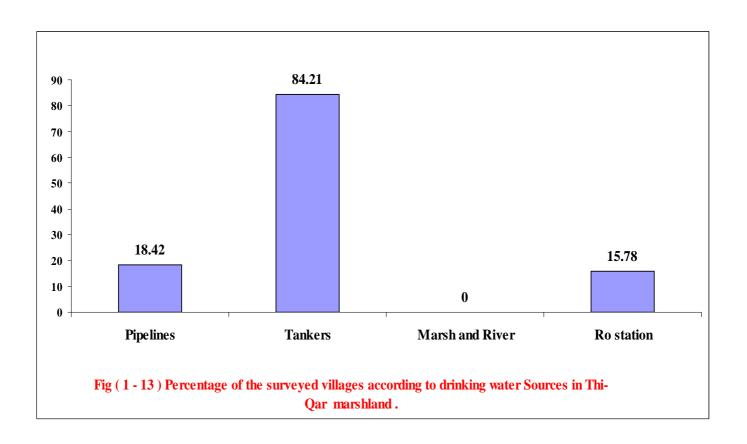


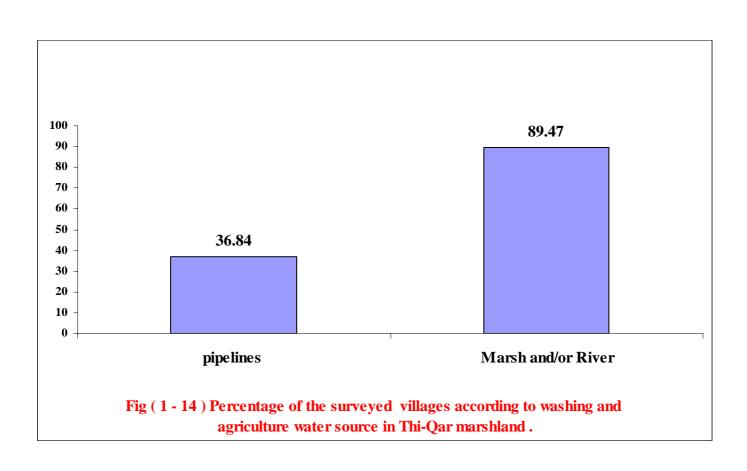


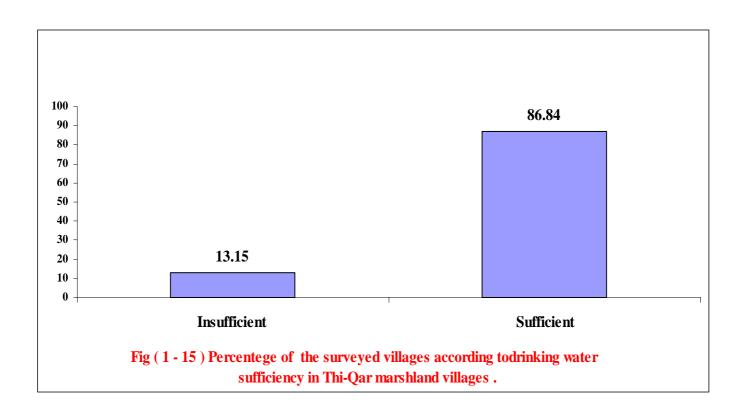


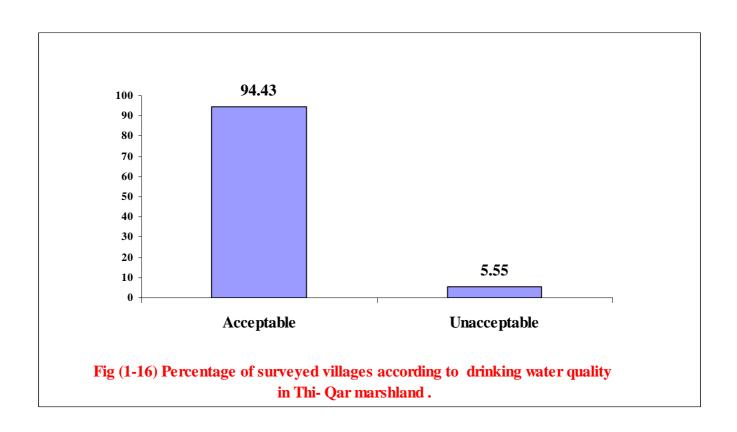


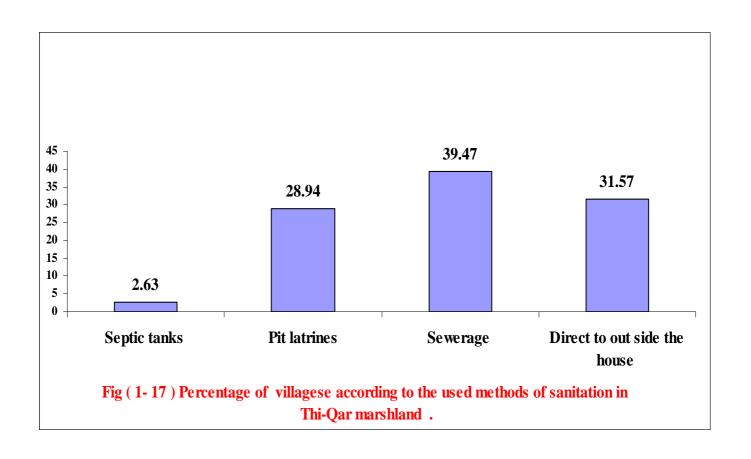


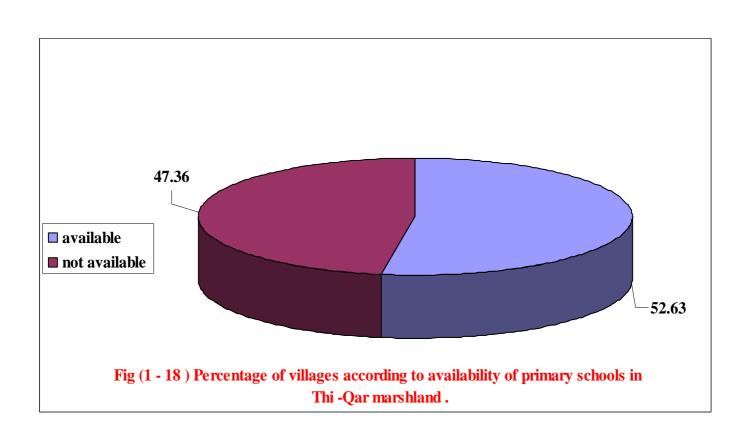


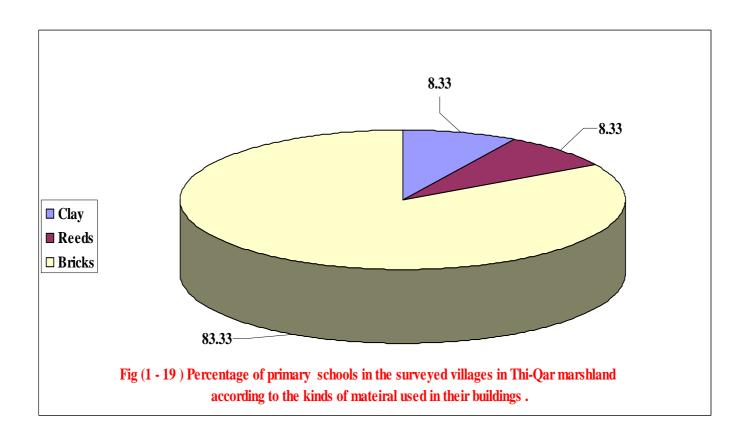


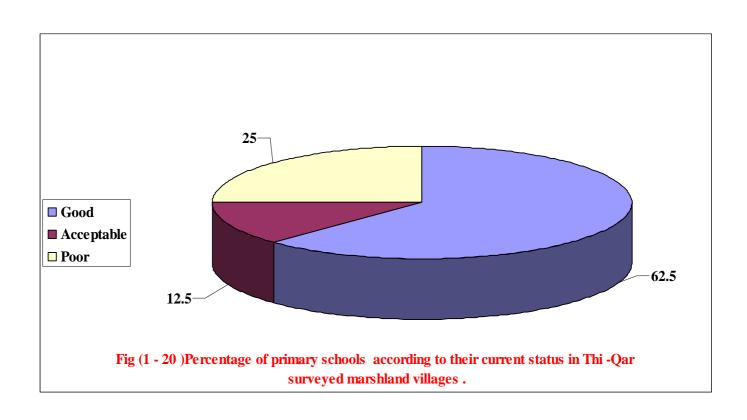


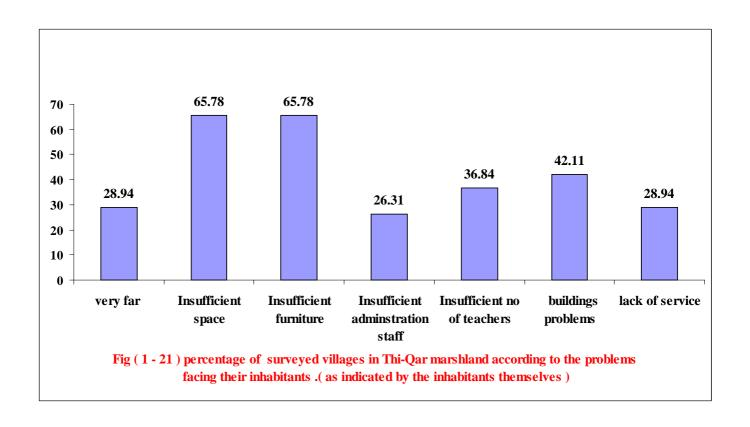


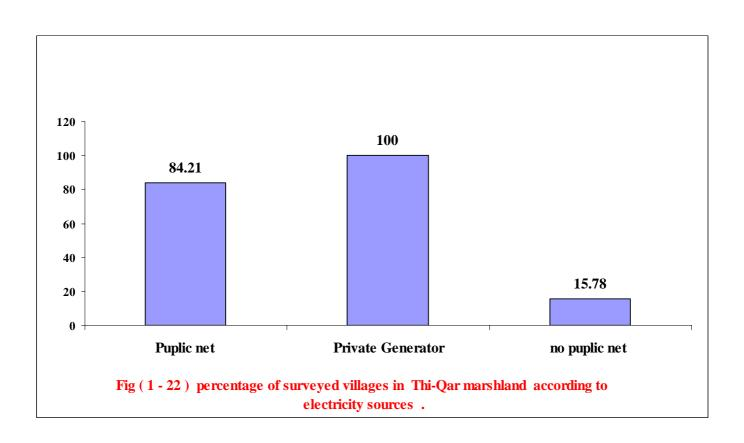


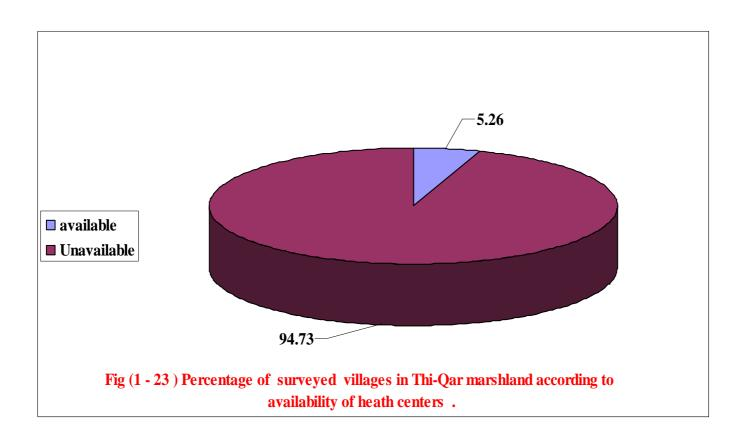


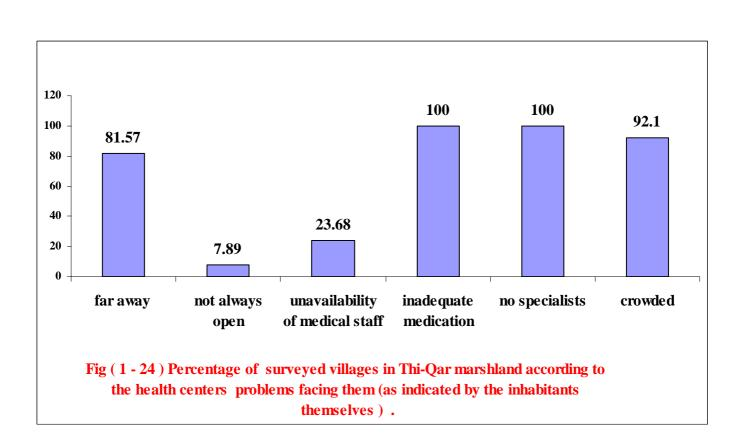












## 2 – Missan governorate

## 2. A - <u>Tables</u>

| Table | Content   |
|-------|---|
| No.   |   |
| 2 -1  | Names of Marshland Villages in Missan Govenorate According to the Administrative  |
|       | Distribution (district-sub-district).   |
| 2 -2  | Villages Location (deep, border, outskirt) from marshes in Missan governorate & their   |
|       | Situation with Floods.  |
| 2- 3  | Villages Existence Before Drying Year (1993) in Missan marshland & their present Main Landmarks.  |
| 2- 4  | Kind of effect on Missan Marshland Villages Due to the policies of the previous Regime.   |
| 2- 5  | Population including:-Total numbers of Housing, Unites of Reeds (aCage or Surifa) and atotal numbers of Families in these Houses in Misan marshland Villages. |
| 2- 6  | Population in Missan Govenorate Left their villages after 1993, returned up to 2006,  |
|       | newly resided (not original inhabitant) in villages.  |
| 2- 7  | Percentage of Livelihood activities for people in Missan marshland Villages.  |
| 2 -8  | Annul Agricultural production (ton) of Missan Marshland villages in Missan  |
|       | Govenorate.   |
| 2- 9  | No of Livestock Reared in Marshes & Marsh Outskirts in Missan Villages.   |
| 2-10  | Drinking Water Sources in Missan marshland Villages.  |
| 2- 11 | Water Sources For Washing & Agrichture in Marshes of Missan Govenorate.   |
| 2-12  | Drinking Water Quantity &Quallity in Marshes of Missan Govenorate.  |
| 2-13  | Methods of Sanitation used in the marshes of Missan Govenorate.   |
| 2-14  | No. of Primary School & No. of Pupils & Teachers in Marshland Villages of Missan  |
|       | Govenorate  |
| 2-15  | Materials Used for Schools Building &the Status of the schools now in Missan  |
|       | marshland Villages.   |
| 2-16  | Drawbacks of Primary Schools in Missan Govenorate.  |
| 2-17  | Electricity Sources in Missan Govenorate Marshland &its Frequency of Availability.  |
| 2-18  | Availability of Health Centers in Villages and Distance to the nearest Health Center  |
|       | (KM) in Missan marshland Villages   |
| 2-19  | Health Centers Status (Curing& Medical Staff) in Missan marshland Villages.   |
| 2-20  | Health Center (Building Material & Conditon) in Missan marshland Villages2007   |
|       | (survey).   |
| 2-21  | Main Problems with the Health Centers in Missan Marshlands.   |

Table (2-1) Names of Marshland Villages in Missan Govenorate According to the Administrative Distribution (district-sub-district) & GPS Reading.

| Form no. | Governorate      | District                 | Sub-             |         | Village                   | G                    | PS                   |
|----------|------------------|--------------------------|------------------|---------|---------------------------|----------------------|----------------------|
|          |                  |                          | district         | No.     | Name                      | North                | East                 |
| 1        | Missan           | AL Meimuna               | ALSalam          | 8       | AL-Hewleat                | 31.60340             | 46.88630             |
| 2        | Missan           | AL Meimuna               | ALSalam          | 9       | AL-Murean                 | 31.52410             | 46.92120             |
| 3        | Missan           | AL Meimuna               | ALSalam          | 6       | AL-Fehadyea               | 31.55560             | 46.98080             |
| 4        | Missan           | AL Meimuna               | ALSalam          | 9       | Aum-Haesheh               | 31.31100             | 46.93490             |
| 5        | Missan           | AL Meimuna               | ALSalam          | 6       | AL-Dewemeah               | 31.58890             | 46.97730             |
| 6        | Missan           | AL Meimuna               | ALSalam          | 8       | Ewan                      | 31.36610             | 46.88170             |
|          |                  |                          |                  |         | Beet Autea/               |                      |                      |
| 7        | Missan           | AL Meimuna               | ALSalam          | 8       | Alhuresheen               | 31.23930             | 46.96770             |
| 8        | Missan           | AL Meimuna               | ALSalam          | 8       | AL-Mufseel                | 31.37660             | 46.92660             |
| 9        | Missan           | AL Meimuna               | ALSalam          | 8       | ALKshumes                 | 31.44590             | 46.94780             |
| 10       | Missan           | AL Meimuna               | ALSalam          | 8       | AL-Shebega                | 31.30000             | 46.95610             |
| 11       | Missan           | AL Meimuna               | ALSalam          | 8       | Aum-Jumeah                | 31.32390             | 46.93050             |
| 12       | Missan           | AL Meimuna               | ALSalam          | 8       | AL-Selany                 | 31.27980             | 46.96600             |
| 13       | Missan           | AL Meimuna               | ALSalam          | 8       | Meshechekhat              | 31.41770             | 46.92610             |
| 14       | Missan           | AL Meimuna               | ALSalam          | 8       | AL-Theala                 | 31.40130             | 46.91570             |
| 15       | Missan           | AL Meimuna               | ALSalam          | 8       | AL-Murjaneah              | 31.32200             | 46.98290             |
| 16       | Missan           | AL Meimuna               | ALSalam          | 8       | AL-Mezlek                 | 31.33550             | 46.95920             |
| 17       | Missan           | AL Meimuna               | center           | 13      | AL-Bondeah                | 31.64190             | 46.95260             |
|          |                  |                          |                  |         | Kureachi / Bani           |                      |                      |
| 18       | Missan           | AL Meimuna               | center           | 12      | Ased                      | 31.62540             | 46.95310             |
| 19       | Missan           | AL Meimuna               | center           | 12      | AL-Eadleah                | 31.61430             | 46.95980             |
| 20       | Missan           | AL Meimuna               | center           | 12      | Um- Mutaeah               | 31.73760             | 46.92820             |
| 21       | Missan           | AL Meimuna               | center           | 13      | Udeah                     | 31.74800             | 46.92370             |
| 22       | Missan           | AL Meimuna               | center           | 12      | UM-Tefreah                | 31.72890             | 46.92110             |
| 23       | Missan           | AL Meimuna               | center           | 5       | Rwfasheah                 | 31.70710             | 46.91890             |
| 24       | Missan           | AL Meimuna               | center           | 13      | Sheatrah                  | 31.73440             | 46.90300             |
| 25       | Missan           | AL Meimuna               | center           | 12      | Shetheireah               | 31.75250             | 46.96430             |
| 26       | Missan           | AL Meimuna               | center           | 12      | Reswool                   | 31.74880             | 46.94860             |
| 27       | Missan           | AL Meimuna               | center           | 12      | Abo- derabi               | 31.72060             | 46.96060             |
| 28       | Missan           | AL Meimuna               | center           | 13      | Bureadeh                  | 31.72700             | 46.93560             |
| 29       | Missan           | AL Meimuna               | center           | 12      | Mesfea                    | 31.69620<br>31.69990 | 46.93780             |
| 30       | Missan           | AL Meimuna               | center           | 5<br>12 | UM meshaheif              |                      | 46.91760             |
|          | Missan           | AL Meimuna               | center           | -       | Kureachi / Kenaneh        | 31.60180             | 46.98150<br>47.04020 |
| 32       | Missan           | AL Meimuna<br>AL Meimuna | center           | 3       | Tektakeh<br>Machacah      | 31.58480<br>31.69920 | 47.02160             |
| 33       | Missan           | AL Meimuna               | center           | 3       | Meshreah                  |                      |                      |
| 35       | Missan           | AL Meimuna               | center           | 21      | Abo-khutarat              | 31.59890<br>31.56020 | 47.02400<br>47.00570 |
| 36       | Missan<br>Missan | AL Meimuna               | center           | 3       | Auread<br>Suleameah       | 31.71290             | 47.00370             |
| 37       |                  |                          | center           | 15      |                           | 31.71290             | 47.00730             |
| 38       | Missan<br>Missan | AL Meimuna<br>AL- Majar  | center           | 15      | Germely Sader-Alheshereah | 31.59380             | 47.19290             |
| 39       | Missan           | AL- Majar                | center           | 1       | Keweiz                    | 31.58330             | 47.19290             |
| 40       | Missan           | AL- Majar                | center           | 3       | AL-Meheareh               | 31.58270             | 47.19590             |
| 41       | Missan           | V                        | center           | 3       | AL-Wienearen AL-Kahaseif  | 31.58270             | 47.20810             |
| 41       | Missan           | AL- Majar<br>AL- Majar   | center<br>center | 3       | Furegat/Kaabi             | 31.55210             | 47.23280             |
| 43       | Missan           | AL- Majar<br>AL- Majar   | center           | 3       | Abu-chelib                | 31.59860             | 47.23200             |
| 43       | Missan           | AL- Majar<br>AL- Majar   | AL-Kheir         | 8       | Furegat/Kenhar            | 31.45250             | 47.20510             |
| 45       | Missan           | AL- Majar<br>AL- Majar   | AL-Kheir         | 4       | Abu-Ageil                 | 31.45940             | 47.17970             |
| 46       | Missan           | AL- Majar                | AL-Kheir         | 8       | AL-Mahasena               | 31.45170             | 47.17540             |
| 47       | Missan           | AL- Majar<br>AL- Majar   | AL-Kheir         | 4       | Al-Fetleh                 | 31.45560             | 47.17340             |
| 48       | Missan           | AL- Majar<br>AL- Majar   | AL-Kheir         | 8       | AL-sheganba               | 31.47980             | 47.08920             |
| 40       | ıvıissan         | AL- Majar                | AL-Kileir        | _ 0     | AL-sueganna               | 31.47900             | 47.00920             |

| 49 | Missan | AL- Majar     | AL-Kheir | 8  | AL-Emshan         | 31.46200 | 47.12130 |
|----|--------|---------------|----------|----|-------------------|----------|----------|
| 50 | Missan | AL- Majar     | AL-Kheir | 8  | AL-Fertoos(1)     | 31.48110 | 47.03990 |
| 51 | Missan | AL- Majar     | AL-Kheir | 16 | Butabeta          | 31.44240 | 47.27970 |
| 52 | Missan | AL- Majar     | AL-Kheir | 16 | Beet Naser allah  | 31.45910 | 47.26320 |
| 53 | Missan | AL- Majar     | AL-Kheir | 4  | Temeem            | 31.46390 | 47.23540 |
| 54 | Missan | AL- Majar     | AL-Kheir | 4  | Alshedah          | 31.46070 | 47.22480 |
| 55 | Missan | AL- Majar     | AL-Kheir | 8  | AL-Fertoos(2)     | 31.47050 | 47.21440 |
| 56 | Missan | AL- Majar     | AL-Adeel | 5  | AL-Ansar (1)      | 31.53100 | 47.17330 |
|    |        |               |          |    | AL-Ahrar -        |          |          |
| 57 | Missan | AL- Majar     | AL-Adeel | 5  | Kenageh           | 31.52040 | 47.17230 |
|    |        |               |          |    | Huleacheah -      |          |          |
| 58 | Missan | AL- Majar     | AL-Adeel | 5  | Gezrah            | 31.51770 | 47.12370 |
| 59 | Missan | AL- Majar     | AL-Adeel | 5  | AL-Ansar (2)      | 31.53230 | 47.15020 |
| 60 | Missan | AL- Majar     | AL-Adeel | 4  | Abu Mehleh        | 31.52510 | 47.11970 |
| 61 | Missan | AL- Majar     | AL-Adeel | 4  | AL-Adnanyia       | 31.53020 | 47.10780 |
|    |        |               |          |    | Gendaleh / Albu   |          |          |
| 62 | Missan | AL- Majar     | AL-Adeel | 5  | Zaid              | 31.54130 | 47.05210 |
|    |        |               |          |    | Gendaleh /Furegat |          |          |
| 63 | Missan | AL- Majar     | AL-Adeel | 5  | Abu Ali           | 31.56280 | 47.05660 |
| 64 | Missan | AL- Majar     | AL-Adeel | 4  | Audeh             | 31.53340 | 47.07540 |
| 65 | Missan | AL- Majar     | AL-Adeel | 4  | Saed Serut        | 31.56790 | 47.20860 |
| 66 | Missan | AL- Majar     | AL-Adeel | 4  | Um regleen        | 31.51560 | 47.23860 |
| 67 | Missan | AL- Majar     | AL-Adeel | 4  | Hajeah            | 31.57050 | 47.22950 |
|    |        |               |          |    | UmAL              |          |          |
| 68 | Missan | AL- Majar     | AL-Adeel | 4  | Howesh&Refeah     | 31.56790 | 47.21230 |
| 69 | Missan | AL- Majar     | AL-Adeel | 4  | Muzerr            | 31.57000 | 47.21890 |
| 70 | Missan | Qal" at Salih | AL-Uzeir | 16 | Mehafeif          | 31.34770 | 47.35310 |
| 71 | Missan | Qal" at Salih | AL-Uzeir | 9  | Chari             | 31.30290 | 47.34570 |
|    |        |               |          |    | Nekhash /         |          |          |
| 72 | Missan | Qal" at Salih | AL-Uzeir | 16 | Bobukheet         | 31.32430 | 47.30940 |
| 73 | Missan | Qal" at Salih | AL-Uzeir | 16 | Suteah            | 31.31430 | 47.38680 |
| 74 | Missan | Qal" at Salih | AL-Uzeir | 16 | Gemsheh           | 31.33840 | 47.42260 |
| 75 | Missan | Qal" at Salih | AL-Uzeir | 16 | Murtathea         | 31.33840 | 47.40400 |
| 76 | Missan | Qal" at Salih | AL-Uzeir | 16 | Baweah            | 31.37950 | 47.34280 |
| 77 | Missan | Qal" at Salih | AL-Uzeir | 16 | Kefah - Jewheri   | 31.34500 | 47.42310 |
| 78 | Missan | Qal" at Salih | AL-Uzeir | 16 | AL-Entesar        | 31.35060 | 47.42550 |
| 79 | Missan | Qal" at Salih | AL-Uzeir |    | Huda              | 31.37870 | 47.36560 |
| 80 | Missan | Qal" at Salih | AL-Uzeir | 16 | Kerameh           | 31.36890 | 47.36210 |
| 81 | Missan | Qal" at Salih | AL-Uzeir | 16 | Musalekh          | 31.39700 | 47.38570 |
|    |        |               |          |    |                   |          |          |
|    |        |               |          |    |                   |          |          |

| Name of village         | Loca | tion from N | Marshes  | Floods Occurance |          |           |       |
|-------------------------|------|-------------|----------|------------------|----------|-----------|-------|
|                         | Deep | Border      | Outskirt | Permanently      | Seasonal | Sometimes | Never |
| AL-Hewleat              |      | ×           |          |                  | ×        |           |       |
| AL-Murean               |      |             | ×        |                  |          |           |       |
| AL-Fehadyea             |      | ×           |          |                  |          | ×         |       |
| Aum-Haesheh             |      |             | ×        |                  |          |           | ×     |
| AL-Dewemeah             |      | ×           |          |                  | ×        |           |       |
| Ewan                    |      |             | ×        |                  |          | ×         |       |
| Beet Autea/ Alhuresheen |      | ×           |          |                  |          |           | ×     |
| AL-Mufseel              |      |             | ×        |                  |          | ×         |       |
| ALKshumes               |      |             | ×        |                  |          | ×         |       |
| AL-Shebega              |      |             | ×        |                  |          | ×         |       |
| Aum-Jumeah              |      |             | ×        |                  |          | ×         |       |
| AL-Selany               |      |             | ×        |                  |          | ×         |       |
| Meshechekhat            |      |             | ×        |                  |          | ×         |       |
| AL-Theala               |      |             | ×        |                  |          | ×         |       |
| AL-Murjaneah            |      |             | ×        |                  |          | ×         |       |
| AL-Mezlek               |      |             | ×        |                  |          | ×         |       |
| AL-Bondeah              |      |             | ×        |                  |          | ×         |       |
| Kureachi / Bani Ased    |      |             | ×        |                  |          | ×         |       |
| AL-Eadleah              |      | ×           |          |                  |          | ×         |       |
| Um- Mutaeah             |      |             | ×        |                  |          |           | ×     |
| Udeah                   |      | ×           |          |                  |          | ×         |       |
| UM-Tefreah              |      |             | ×        |                  |          | ×         |       |
| Rwfasheah               |      | ×           |          |                  | ×        |           |       |
| Sheatrah                |      | ×           |          |                  |          | ×         |       |
| Shetheireah             |      |             | ×        |                  |          | ×         |       |
| Reswool                 |      |             | ×        |                  |          | ×         |       |
| Abo- derabi             |      |             | ×        |                  |          | ×         |       |
| Bureadeh                |      | ×           |          |                  |          | ×         |       |
| Mesfea                  |      |             | ×        |                  |          | ×         |       |
| UMESHAHEIF              |      | ×           |          |                  |          | ×         |       |
| Kureachi / Kenaneh      |      |             | ×        |                  |          | ×         |       |
| Tektakeh                |      | ×           |          |                  |          | ×         |       |
| Meshreah                |      | ×           |          |                  |          | ×         |       |
| Abo-khutarat            |      | ×           |          |                  |          | ×         |       |
| Auread                  |      | ×           |          |                  |          | ×         |       |
| Suleameah               |      |             | ×        |                  |          | ×         |       |
| Germely                 |      | ×           |          |                  |          | ×         |       |
| Sader-Alheshereah       |      |             | ×        |                  |          | ×         |       |
| Keweiz                  |      |             | ×        |                  |          | ×         |       |
| AL-Meheareh             |      |             | ×        |                  |          | ×         |       |
| AL-Kahaseif             |      |             | ×        |                  |          | ×         |       |
| Furegat/Kaabi           |      |             | ×        |                  |          | ×         |       |
| Abu-chelib              |      |             | ×        |                  |          | ×         |       |

| Furegat/Kenhar          | ×      |     |     | ×  |   |
|-------------------------|--------|-----|-----|----|---|
| Abu-Ageil               | ×      |     |     | ×  |   |
| AL-Mahasena             | ×      |     |     | ×  |   |
| Al-Fetleh               | ×      |     |     | ×  |   |
| AL-sheganba             | ×      |     | ×   | ^  |   |
| AL-Emshan               | ×      |     | ^   | ×  |   |
| AL-Fertoos(1)           | ^<br>× |     | ×   | ^  |   |
| Butabeta                | ×      |     | _ ^ | ×  |   |
| Beet Naser allah        | ×      |     |     | ×  |   |
| Temeem                  | ^<br>× |     | ×   | ^  |   |
| Alshedah                | ×      |     | ^   | ×  |   |
| AL-Fertoos(2)           | ×      |     |     | ×  |   |
| AL-Ansar (1)            | ^      | ~   |     | ×  |   |
| AL-Ahrar - Kenageh      |        | ×   |     | ×  |   |
| Huleacheah - Gezrah     |        |     |     | ×  |   |
| AL-Ansar (2)            |        | ×   |     | ×  |   |
| Abu Mehleh              |        | ×   |     | ×  |   |
| AL-Adnanyia             |        | ×   |     | ^  | × |
| Gendaleh / Albu Zaid    | ×      | ^   |     | ×  | ^ |
| Furegat / Abu Ali       |        |     |     | ×  |   |
| Audeh                   | ×      | ,   |     | ^  |   |
| Saed Serut              |        | ×   | ×   | ., |   |
|                         |        | ×   | .,  | ×  |   |
| Um regleen<br>Hajeah    |        | ×   | ×   | V  |   |
| UmAL Howesh&Refeah      |        | ×   |     | ×  |   |
| Muzerr                  |        | ×   |     | ×  |   |
| Mehafeif                | .,     | ×   | .,  | ×  |   |
| Chari                   | ×      |     | ×   | ., |   |
| Nekhash / Bobukheet     | ×      |     |     | X  |   |
| Suteah                  | ×      |     |     | ×  |   |
| Gemsheh                 | ×      |     |     | X  |   |
| Gemsnen<br>Murtathea    | V      | ×   |     | ×  |   |
|                         | ×      |     |     | X  |   |
| Baweah<br>Kofoh Jowhori | ×      |     |     | X  |   |
| Kefah - Jewheri         |        | ×   |     | ×  |   |
| AL-Entesar              |        | ×   |     | ×  |   |
| Huda                    | ×      |     |     | ×  |   |
| Kerameh                 | ×      |     |     | ×  |   |
| Musalekh                | ×      | 4.5 |     | X  |   |
| Total                   | 38     | 43  | 9   | 68 | 4 |

Table (2-3) Villages Existence before Drying Year (1993) in Missan marshland & their present Main Landmarks.

|                         | Exist Befor | e 1993 |                | Ma         | in Landmar | ks                |
|-------------------------|-------------|--------|----------------|------------|------------|-------------------|
| Name of village         | Yes         | NO     | Religious      | Historical | Mutheef    | Others            |
| AL-Hewleat              | ×           |        | Î              |            | ×          |                   |
| AL-Murean               | ×           |        |                | ×          |            |                   |
| AL-Fehadyea             | ×           |        |                | ×          | ×          |                   |
| Aum-Haesheh             | ×           |        | ×              |            |            |                   |
| AL-Dewemeah             | ×           |        | ×              |            |            |                   |
| Ewan                    | ×           |        | ,,             |            | ×          |                   |
| Beet Autea/ Alhuresheen |             | ×      | ×              |            |            |                   |
| AL-Mufseel              | ×           |        |                |            | ×          |                   |
| ALKshumes               | ×           |        |                |            | ×          |                   |
| AL-Shebega              | ×           |        |                |            | ×          |                   |
| Aum-Jumeah              | ×           |        |                |            | ×          |                   |
| AL-Selany               | ×           |        |                |            | ×          |                   |
| Meshechekhat            | ×           |        |                |            | ×          | Main Road         |
| AL-Theala               | ×           |        |                |            | _^_        | Traum Ivous       |
| AL-Murjaneah            | ×           |        | ×              |            |            | Secondary Schools |
| AL-Mezlek               | ×           |        | <del>  ^</del> |            |            | Abu shil Bridge   |
| AL-Bondeah              | ×           |        | 1              |            | ×          | And sim Diluge    |
| Kureachi / Bani Ased    | ×           |        | ~              | ~          | ^          |                   |
| AL-Eadleah              | ×           |        | ×              | ×          |            |                   |
| Um- Mutaeah             |             |        |                |            | .,         |                   |
| Udeah                   | X           |        |                |            | X          |                   |
| UM-Tefreah              | X           |        |                |            | X          |                   |
|                         | X           |        |                | ×          | X          |                   |
| Rwfasheah               | X           |        |                |            | ×          |                   |
| Sheatrah                | ×           |        |                | ×          |            |                   |
| Shetheireah             | ×           |        |                |            | ×          |                   |
| Reswool                 | ×           |        | ×              | ×          |            |                   |
| Abo- derabi             | ×           |        |                | ×          | ×          |                   |
| Bureadeh                | ×           |        |                | ×          |            |                   |
| Mesfea                  | ×           |        |                | ×          |            |                   |
| UMESHAHEIF              | ×           |        | ×              |            |            |                   |
| Kureachi / Kenaneh      | ×           |        |                | ×          | ×          |                   |
| Tektakeh                | ×           |        | ×              |            |            |                   |
| Meshreah                | ×           |        |                |            |            | Alsaihoodia River |
| Abo-khutarat            | ×           |        |                |            | ×          |                   |
| Auread                  | ×           |        | ×              |            |            |                   |
| Suleameah               | ×           |        |                |            | ×          |                   |
| Germely                 | ×           |        |                |            |            |                   |
| Sader-Alheshereah       | ×           |        | ×              |            |            |                   |
| Keweiz                  | ×           |        |                |            | ×          | Oil place         |
| AL-Meheareh             | ×           |        |                |            | ×          |                   |
| AL-Kahaseif             | ×           |        |                |            |            | AL-Kahaseif River |
| Furegat/Kaabi           | ×           |        |                |            |            | Abu Sboor River   |
| Abu-chelib              | ×           |        | ×              |            |            |                   |
| Furegat/Kenhar          | ×           |        |                |            | ×          |                   |
| Abu-Ageil               | ×           |        |                |            | ×          |                   |
| AL-Mahasena             | ×           |        |                |            | ×          |                   |
| Al-Fetleh               | ×           |        |                |            | ×          |                   |
| AL-sheganba             | ×           |        |                |            | ×          |                   |
| AL-Emshan               | ×           |        |                |            |            |                   |
| AL-Fertoos(1)           | ×           |        | ×              |            |            |                   |

| Butabeta             | ×  |   |    | ×  |    |                  |
|----------------------|----|---|----|----|----|------------------|
| Beet Naser allah     | ×  |   |    | ×  |    |                  |
| Temeem               | ×  |   |    |    | ×  |                  |
| Alshedah             | ×  |   |    |    | ×  |                  |
| AL-Fertoos(2)        | ×  |   | ×  |    |    |                  |
| AL-Ansar (1)         | ×  |   |    |    | ×  |                  |
| AL-Ahrar - Kenageh   | ×  |   |    |    | ×  |                  |
| Huleacheah - Gezrah  | ×  |   |    |    | ×  |                  |
| AL-Ansar (2)         | ×  |   |    |    | ×  |                  |
| Abu Mehleh           | ×  |   |    |    | ×  |                  |
| AL-Adnanyia          | ×  |   |    |    | ×  | Granding Machine |
| Gendaleh / Albu Zaid | ×  |   | ×  |    |    |                  |
| Furegat / Abu Ali    | ×  |   | ×  |    |    |                  |
| Audeh                | ×  |   |    |    | ×  |                  |
| Saed Serut           | ×  |   | ×  |    |    |                  |
| Um regleen           | ×  |   |    |    | ×  |                  |
| Hajeah               | ×  |   |    |    | ×  |                  |
| UmAL Howesh&Refeah   | ×  |   |    |    | ×  |                  |
| Muzerr               | ×  |   | ×  |    |    |                  |
| Mehafeif             | ×  |   |    |    |    |                  |
| Chari                | ×  |   |    |    | ×  |                  |
| Nekhash / Bobukheet  | ×  |   |    |    |    | Drainage pumbs   |
| Suteah               | ×  |   |    |    |    | ALSedeh Bridges  |
| Gemsheh              | ×  |   |    |    |    | AL Wseta Bridgse |
| Murtathea            | ×  |   | ×  |    |    |                  |
| Baweah               | ×  |   | ×  |    |    |                  |
| Kefah - Jewheri      | ×  |   | ×  | ×  |    |                  |
| AL-Entesar           | ×  |   |    |    | ×  |                  |
| Huda                 | ×  |   | ×  |    |    |                  |
| Kerameh              | ×  |   |    |    |    |                  |
| Musalekh             | ×  |   |    |    | ×  |                  |
| Total                | 80 | 1 | 21 | 14 | 41 | 7                |

Table (2-4) Kind of effects on Missan Marshland Villages Due to the policies of the previous Regime.

|                                    | Kindes of Effectes |         |  |  |  |  |
|------------------------------------|--------------------|---------|--|--|--|--|
| Name of village                    | Destruction        | Bombing | Others   |  |  |  |
| AL-Hewleat                         | Destruction        | ×       | Burn&Displacment                                   |  |  |  |
| AL-Murean                          |                    | ^       | Troubling & Displacement                           |  |  |  |
| AL-Fehadyea                        |                    |         | Troubling & Displacement  Troubling & Displacement |  |  |  |
| Aum-Haesheh                        |                    |         | Troubling & Displacement  Troubling & Displacement |  |  |  |
| AL-Dewemeah                        |                    |         | Troubling & Displacement  Troubling & Displacement |  |  |  |
| Ewan                               |                    |         | Troubling & Displacement  Troubling & Displacement |  |  |  |
| Beet Autea/ Alhuresheen            |                    |         | Troubling & Displacement  Troubling & Displacement |  |  |  |
| AL-Mufseel                         |                    | ×       | Troubling & Displacement  Troubling & Displacement |  |  |  |
| ALKshumes                          |                    | ×       | Troubling & Displacement  Troubling & Displacement |  |  |  |
| AL-Shebega                         |                    | ×       | Troubling & Displacement  Troubling & Displacement |  |  |  |
| Aum-Jumeah                         |                    | ×       | Troubling & Displacement  Troubling & Displacement |  |  |  |
| AL-Selany                          |                    | ×       | Troubling & Displacement  Troubling & Displacement |  |  |  |
| Meshechekhat                       |                    |         | Troubling & Displacement  Troubling & Displacement |  |  |  |
| AL-Theala                          |                    | ×       | Troubling & Displacement  Troubling & Displacement |  |  |  |
| AL-1 neala<br>AL-Murjaneah         |                    | ×       | Troubling & Displacement  Troubling & Displacement |  |  |  |
| AL-Murjanean<br>AL-Mezlek          |                    |         |  |  |  |  |
| AL-Meziek<br>AL-Bondeah            |                    | ×       | Displacement                                       |  |  |  |
|                                    |                    |         | Diamle com and                                     |  |  |  |
| Kureachi / Bani Ased<br>AL-Eadleah |                    |         | Displacement                                       |  |  |  |
|                                    |                    |         | Displacement                                       |  |  |  |
| Um- Mutaeah                        |                    |         | Displacement                                       |  |  |  |
| Udeah                              | ×                  |         |  |  |  |  |
| UM-Tefreah                         |                    |         |  |  |  |  |
| Rwfasheah                          |                    |         | D 0D: 1  |  |  |  |
| Sheatrah                           |                    |         | Burn&Displacement                                  |  |  |  |
| Shetheireah                        |                    |         | Displacement                                       |  |  |  |
| Reswool                            |                    |         | Burn&Displacement                                  |  |  |  |
| Abo- derabi                        |                    |         | Burn&Displacement                                  |  |  |  |
| Bureadeh                           |                    |         | Displacement                                       |  |  |  |
| Mesfea                             | ×                  |         | Troubling & Displacement                           |  |  |  |
| UMESHAHEIF                         |                    |         |  |  |  |  |
| Kureachi / Kenaneh                 |                    |         | Displacement                                       |  |  |  |
| Tektakeh                           | ×                  |         | Displacement                                       |  |  |  |
| Meshreah                           | ×                  |         | T 11 0 D 1   |  |  |  |
| Abo-khutarat                       | ×                  |         | Troubling & Displacement                           |  |  |  |
| Auread                             | ×                  |         | Displacement                                       |  |  |  |
| Suleameah                          | ×                  |         | Troubling & Displacement                           |  |  |  |
| Germely                            | ×                  |         | Displacement                                       |  |  |  |
| Sader-Alheshereah                  |                    |         |  |  |  |  |
| Keweiz                             |                    |         |  |  |  |  |
| AL-Meheareh                        |                    |         |  |  |  |  |
| AL-Kahaseif                        | ×                  |         | Troubling & Displacement                           |  |  |  |
| Furegat/Kaabi                      | ×                  | ×       | Troubling & Displacement                           |  |  |  |
| Abu-chelib                         | ×                  |         | Troubling & Displacement                           |  |  |  |
| Furegat/Kenhar                     | ×                  |         | Troubling & Displacement                           |  |  |  |
| Abu-Ageil                          | ×                  |         | Troubling & Displacement                           |  |  |  |
| AL-Mahasena                        | ×                  |         | Troubling & Displacement                           |  |  |  |
| Al-Fetleh                          | ×                  | ×       | Troubling & Displacement                           |  |  |  |
| AL-sheganba                        |                    |         | Troubling & Displacement                           |  |  |  |
| AL-Emshan                          | ×                  |         | Troubling & Displacement                           |  |  |  |
| AL-Fertoos(1)                      |                    |         | Troubling & Displacement                           |  |  |  |

| Butabeta             |    |    |                          |
|----------------------|----|----|--------------------------|
| Beet Naser allah     |    |    |                          |
| Temeem               |    |    |                          |
| Alshedah             |    |    |                          |
| AL-Fertoos(2)        | ×  |    |                          |
| AL-Ansar (1)         |    |    |                          |
| AL-Ahrar - Kenageh   |    |    |                          |
| Huleacheah - Gezrah  |    |    |                          |
| AL-Ansar (2)         |    |    | Troubling & Displacement |
| Abu Mehleh           |    | ×  | Troubling & Displacement |
| AL-Adnanyia          |    | ×  | Troubling & Displacement |
| Gendaleh / Albu Zaid |    |    | Troubling & Displacement |
| Furegat / Abu Ali    |    |    | Troubling & Displacement |
| Audeh                | ×  | ×  | Troubling & Displacement |
| Saed Serut           |    |    | Troubling & Displacement |
| Um regleen           | ×  | ×  | Troubling & Displacement |
| Hajeah               | ×  |    | Troubling & Displacement |
| UmAL Howesh&Refeah   |    |    | Troubling & Displacement |
| Muzerr               |    |    | Troubling & Displacement |
| Mehafeif             |    |    | Troubling & Displacement |
| Chari                |    |    | Troubling & Displacement |
| Nekhash / Bobukheet  |    |    | Troubling & Displacement |
| Suteah               |    |    | Troubling & Displacement |
| Gemsheh              |    |    | Troubling & Displacement |
| Murtathea            |    |    | Troubling & Displacement |
| Baweah               | ×  |    | Troubling & Displacement |
| Kefah - Jewheri      | ×  |    | Troubling & Displacement |
| AL-Entesar           | ×  |    | Troubling & Displacement |
| Huda                 | ×  |    | Troubling & Displacement |
| Kerameh              |    | ×  | Troubling & Displacement |
| Musalekh             |    |    | Troubling & Displacement |
| Total                | 24 | 16 |                          |

Table (2-5) Population including: - Total No. of houses, Houses Units of Reeds (a Cage or Surifa) and total No. of Families in these Houses in Missan Marshland Villages.

|                         | Population    |                      |                   |                  |  |  |
|-------------------------|---------------|----------------------|-------------------|------------------|--|--|
| Name of village         | No. of Houses | No.of reed<br>houses | No.of<br>Families | Total population |  |  |
| AL-Hewleat              | 225           | 125                  | 300               | 1800             |  |  |
| AL-Murean               | 65            | 15                   | 95                | 495              |  |  |
| AL-Fehadyea             | 55            | 20                   | 80                | 450              |  |  |
| Aum-Haesheh             | 120           |                      | 150               | 450              |  |  |
| AL-Dewemeah             | 75            |                      | 165               | 860              |  |  |
| Ewan                    | 25            |                      |                   | 450              |  |  |
| Beet Autea/ Alhuresheen | 150           |                      | 400               | 2000             |  |  |
| AL-Mufseel              | 60            |                      | 180               | 935              |  |  |
| ALKshumes               | 100           |                      | 330               | 1125             |  |  |
| AL-Shebega              | 25            |                      | 25                | 75               |  |  |
| Aum-Jumeah              | 75            | 15                   | 125               | 695              |  |  |
| AL-Selany               | 175           | 17                   | 495               | 2970             |  |  |
| Meshechekhat            | 90            | 50                   | 125               | 650              |  |  |
| AL-Theala               | 30            | 7                    | 50                | 150              |  |  |
| AL-Murjaneah            | 180           | 150                  | 200               | 1500             |  |  |
| AL-Mezlek               | 98            | 63                   | 167               | 595              |  |  |
| AL-Bondeah              | 90            | 60                   | 72                | 350              |  |  |
| Kureachi / Bani Ased    | 65            | 38                   | 61                | 265              |  |  |
| AL-Eadleah              | 40            |                      | 120               | 450              |  |  |
| Um- Mutaeah             | 175           |                      | 500               | 2000             |  |  |
| Udeah                   | 145           | 5                    | 450               | 2950             |  |  |
| UM-Tefreah              | 60            |                      | 180               | 650              |  |  |
| Rwfasheah               | 47            | 3                    | 100               | 530              |  |  |
| Sheatrah                | 45            |                      | 140               | 840              |  |  |
| Shetheireah             | 60            |                      | 175               | 375              |  |  |
| Reswool                 | 82            |                      | 165               | 900              |  |  |
| Abo- derabi             | 22            |                      | 35                | 200              |  |  |
| Bureadeh                | 75            |                      | 215               | 750              |  |  |
| Mesfea                  | 120           |                      | 300               | 1600             |  |  |
| UMESHAHEIF              | 98            | 10                   | 285               | 1175             |  |  |
| Kureachi / Kenaneh      | 38            | 25                   | 35                | 185              |  |  |
| Tektakeh                | 45            | 15                   | 70                | 350              |  |  |
| Meshreah                | 43            |                      | 60                | 480              |  |  |
| Abo-khutarat            | 350           | 50                   | 900               | 4500             |  |  |
| Auread                  | 77            | 5                    | 170               | 950              |  |  |
| Suleameah               | 180           | 60                   | 350               | 1750             |  |  |
| Germely                 | 120           | 25                   | 340               | 2200             |  |  |
| Sader-Alheshereah       | 55            | 25                   | 70                | 700              |  |  |
| Keweiz                  | 330           | 250                  | 400               | 1450             |  |  |
| AL-Meheareh             | 70            | 30                   | 85                | 1000             |  |  |
| AL-Kahaseif             | 165           | 100                  | 200               | 1350             |  |  |
| Furegat/Kaabi           | 50            | 30                   | 65                | 675              |  |  |
| Abu-chelib              | 50            | 30                   | 65                | 520              |  |  |
| Furegat/Kenhar          | 390           | 160                  | 450               | 1250             |  |  |
| Abu-Ageil               | 330           | 130                  | 650               | 2950             |  |  |
| AL-Mahasena             | 300           | 75                   | 550               | 1750             |  |  |
| Al-Fetleh               | 237           | 137                  | 375               | 2750             |  |  |
| AL-sheganba             | 400           | 250                  | 510               | 3570             |  |  |

| AL-Emshan            | 90     | 35    | 160    | 500     |
|----------------------|--------|-------|--------|---------|
| AL-Fertoos(1)        | 400    | 270   | 1200   | 6750    |
| Butabeta             | 415    | 115   | 750    | 2800    |
| Beet Naser allah     | 3850   | 2850  | 5650   | 18750   |
| Temeem               | 175    | 50    | 300    | 1500    |
| Alshedah             | 170    | 70    | 300    | 1650    |
| AL-Fertoos(2)        | 500    | 260   | 750    | 2250    |
| AL-Ansar (1)         | 150    | 50    | 250    | 1250    |
| AL-Ahrar - Kenageh   | 145    | 35    | 250    | 1250    |
| Huleacheah - Gezrah  | 60     | 40    | 75     | 375     |
| AL-Ansar (2)         | 220    | 30    | 600    | 3200    |
| Abu Mehleh           | 180    | 78    | 150    | 450     |
| AL-Adnanyia          | 68     | 30    | 125    | 1250    |
| Gendaleh / Albu Zaid | 76     | 26    | 170    | 550     |
| Furegat / Abu Ali    | 370    | 120   | 545    | 1450    |
| Audeh                | 125    | 100   | 150    | 725     |
| Saed Serut           | 35     | 13    | 50     | 320     |
| Um regleen           | 46     | 16    | 75     | 325     |
| Hajeah               | 43     | 23    | 55     | 320     |
| UmAL Howesh&Refeah   | 25     |       | 32     | 165     |
| Muzerr               | 33     | 13    | 40     | 280     |
| Mehafeif             | 70     | 20    | 120    | 750     |
| Chari                | 60     | 12    | 90     | 500     |
| Nekhash / Bobukheet  | 340    | 120   | 650    | 3250    |
| Suteah               | 200    | 70    | 420    | 3000    |
| Gemsheh              | 200    |       | 250    | 1500    |
| Murtathea            | 120    | 54    | 170    | 800     |
| Baweah               | 50     | 30    | 70     | 500     |
| Kefah - Jewheri      | 107    | 37    | 200    | 1000    |
| AL-Entesar           | 350    | 120   | 550    | 3000    |
| Huda                 | 30     | 10    | 35     | 200     |
| Kerameh              | 180    | 95    | 350    | 2000    |
| Musalekh             | 30     | 15    | 35     | 190     |
| Total                | 14,815 | 6,782 | 25,647 | 119,415 |

Table (2-6) Population in Missan Governorate Left their villages after 1993, returnees up to 2006, newly resided (not original inhabitant) in villages.

| Name of village         | Population left after 1993, | Population        | New residents (not   |
|-------------------------|-----------------------------|-------------------|----------------------|
| - (mine or vininge      | 1 opa                       | returneed to 2006 | original inhabitant) |
| A                       | A < 80                      |                   | originai innabitant) |
| AL-Hewleat              | 2650                        | 1800              |                      |
| AL-Murean               | 300                         | 100               |                      |
| AL-Fehadyea             | 150                         | 50                |                      |
| Aum-Haesheh             | 670                         | 450               |                      |
| AL-Dewemeah             | 60                          | 20                |                      |
| Ewan                    | 1250                        | 450               |                      |
| Beet Autea/ Alhuresheen | 1000                        | 0.25              |                      |
| AL-Mufseel              | 1800                        | 935               |                      |
| ALKshumes               | 2500                        | 1125              |                      |
| AL-Shebega              | 370                         | 75                |                      |
| Aum-Jumeah              | 1700                        | 695               |                      |
| AL-Selany               | 4675                        | 2970              |                      |
| Meshechekhat            | 1000                        | 650               |                      |
| AL-Theala               | 400                         | 150               |                      |
| AL-Murjaneah            | 1000                        | 1500              |                      |
| AL-Mezlek               | 1850                        | 595               |                      |
| AL-Bondeah              | 35                          |                   |                      |
| Kureachi / Bani Ased    | 245                         |                   |                      |
| AL-Eadleah              | 3000                        | 30                |                      |
| Um- Mutaeah             | 2500                        | 2000              |                      |
| Udeah                   | 650                         | 350               |                      |
| UM-Tefreah              |                             |                   |                      |
| Rwfasheah               | 65                          |                   | 25                   |
| Sheatrah                | 1500                        | 840               |                      |
| Shetheireah             | 115                         |                   |                      |
| Reswool                 | 185                         | 100               |                      |
| Abo- derabi             | 40                          | 25                |                      |
| Bureadeh                | 120                         | 30                |                      |
| Mesfea                  | 1400                        | 1600              |                      |
| UMESHAHEIF              | 75                          |                   |                      |
| Kureachi / Kenaneh      | 300                         |                   | 185                  |
| Tektakeh                | 1500                        | 350               |                      |
| Meshreah                | 700                         | 480               |                      |
| Abo-khutarat            | 2500                        | 4500              | 500                  |
| Auread                  | 750                         | 950               |                      |
| Suleameah               | 7300                        | 1750              |                      |
| Germely                 | 2400                        | 1500              |                      |
| Sader-Alheshereah       |                             |                   |                      |
| Keweiz                  | 150                         |                   |                      |
| AL-Meheareh             |                             |                   | 25                   |
| AL-Kahaseif             | 500                         |                   |                      |
| Furegat/Kaabi           | 7500                        | 675               | 35                   |
| Abu-chelib              | 150                         | 45                |                      |
| Furegat/Kenhar          | 1375                        | 850               |                      |
| Abu-Ageil               | 2000                        | 1250              |                      |
| AL-Mahasena             | 780                         | 185               |                      |
| Al-Fetleh               | 1250                        | 750               |                      |
| AL-sheganba             | 560                         | 7.50              |                      |
| AL-Emshan               | 550                         | 450               | 33                   |
| AL-EIIISHAH             | 330                         | 450               | 33                   |

| AL-Fertoos(1)        | 450     | 200    | 50    |
|----------------------|---------|--------|-------|
| Butabeta             | 4000    | 1200   |       |
| Beet Naser allah     | 10000   | 4500   | 1000  |
| Temeem               | 200     | 275    | 75    |
| Alshedah             | 750     |        |       |
| AL-Fertoos(2)        | 3000    | 1500   |       |
| AL-Ansar (1)         | 15      | 25     |       |
| AL-Ahrar - Kenageh   |         |        |       |
| Huleacheah - Gezrah  |         |        |       |
| AL-Ansar (2)         | 2500    | 1500   |       |
| Abu Mehleh           | 350     | 150    | 20    |
| AL-Adnanyia          | 2150    | 1250   | 150   |
| Gendaleh / Albu Zaid | 1500    | 500    |       |
| Furegat / Abu Ali    | 2450    | 950    |       |
| Audeh                | 3000    | 700    |       |
| Saed Serut           |         |        |       |
| Um regleen           | 450     | 325    |       |
| Hajeah               | 3000    |        |       |
| UmAL Howesh&Refeah   | 2000    | 30     |       |
| Muzerr               | 3400    |        |       |
| Mehafeif             | 2200    | 750    |       |
| Chari                | 5000    | 100    |       |
| Nekhash / Bobukheet  | 2800    | 3250   |       |
| Suteah               | 5000    | 3000   | 50    |
| Gemsheh              | 900     | 1400   | 100   |
| Murtathea            | 1200    | 750    | 100   |
| Baweah               | 1000    | 500    |       |
| Kefah - Jewheri      |         |        |       |
| AL-Entesar           | 1850    | 3000   |       |
| Huda                 |         |        |       |
| Kerameh              | 1400    | 2000   |       |
| Musalekh             | 385     | 190    |       |
| Total                | 121,520 | 58,320 | 2,348 |

Table (2-7) Percentage of Livelihood Activities for people in Missan Marshland Villages.

| Name of village         | Livelihood Activities |         |           |                                |          |        |
|-------------------------|-----------------------|---------|-----------|--------------------------------|----------|--------|
|                         | Agriculture           | Fishing | Livestock | Crafts<br>&Local<br>industries | Commerce | Others |
| AL-Hewleat              | 100                   |         | 100       |                                |          | 5      |
| AL-Murean               | 100                   | 40      | 100       |                                |          | 1      |
| AL-Fehadyea             | 100                   | 5       | 100       |                                |          |        |
| Aum-Haesheh             | 100                   |         | 100       | 1                              |          |        |
| AL-Dewemeah             | 100                   | 30      | 100       |                                |          |        |
| Ewan                    | 90                    |         | 20        | 2                              | 4        |        |
| Beet Autea/ Alhuresheen |                       | 10      | 70        |                                |          |        |
| AL-Mufseel              | 80                    | 20      | 80        |                                | 5        |        |
| ALKshumes               | 65                    |         | 35        |                                |          |        |
| AL-Shebega              | 100                   |         | 100       |                                |          |        |
| Aum-Jumeah              | 100                   | 40      | 60        |                                |          |        |
| AL-Selany               | 20                    |         | 100       |                                |          | 20     |
| Meshechekhat            | 60                    | 10      | 90        |                                |          |        |
| AL-Theala               | 30                    |         | 70        |                                |          |        |
| AL-Murjaneah            | 40                    | 2       | 90        |                                |          |        |
| AL-Mezlek               | 100                   |         | 100       |                                |          |        |
| AL-Bondeah              | 100                   |         | 100       |                                |          |        |
| Kureachi / Bani Ased    | 100                   |         | 100       |                                |          |        |
| AL-Eadleah              | 100                   |         | 100       |                                |          |        |
| Um- Mutaeah             | 100                   |         | 100       |                                |          | 10     |
| Udeah                   | 100                   | 50      | 50        |                                |          | 10     |
| UM-Tefreah              | 100                   |         | 100       |                                |          | 5      |
| Rwfasheah               | 75                    | 5       | 90        |                                |          | 30     |
| Sheatrah                | 100                   |         | 100       |                                |          |        |
| Shetheireah             | 100                   | 20      | 100       |                                |          | 10     |
| Reswool                 | 100                   |         | 100       |                                |          | 10     |
| Abo- derabi             | 100                   |         | 100       |                                |          | 7      |
| Bureadeh                | 100                   | 60      | 100       |                                |          | 10     |
| Mesfea                  | 95                    | 5       | 15        |                                |          |        |
| UMESHAHEIF              | 95                    | 5       | 100       |                                |          | 7      |
| Kureachi / Kenaneh      | 100                   |         | 100       |                                |          |        |
| Tektakeh                | 100                   | 10      | 100       |                                |          | 1      |
| Meshreah                | 100                   | 10      | 100       |                                |          |        |
| Abo-khutarat            | 100                   | 10      | 95        |                                |          | 1      |
| Auread                  | 100                   | 50      | 100       |                                |          | 1      |
| Suleameah               | 100                   | 10      | 100       |                                |          | 2      |
| Germely                 | 100                   | 80      | 90        |                                |          | 1      |
| Sader-Alheshereah       | 100                   |         | 100       |                                |          | 5      |
| Keweiz                  | 100                   |         | 100       |                                |          | 30     |
| AL-Meheareh             | 100                   |         | 100       |                                |          | 2      |
| AL-Kahaseif             | 100                   |         | 100       |                                |          | 10     |
| Furegat/Kaabi           | 100                   |         | 100       |                                |          | 1      |
| Abu-chelib              | 100                   |         | 100       |                                |          | 7      |
| Furegat/Kenhar          | 100                   |         | 100       |                                |          | 3      |
| Abu-Ageil               | 100                   | 10      | 100       |                                |          | 5      |
| AL-Mahasena             | 100                   | 30      | 100       |                                |          | 5      |
| Al-Fetleh               | 100                   |         | 100       |                                |          | 2      |

| AL-sheganba          | 90  |     | 100 |       |       |       |
|----------------------|-----|-----|-----|-------|-------|-------|
| AL-Emshan            | 30  | 5   | 100 |       |       | 1     |
| AL-Fertoos(1)        | 10  | 45  | 100 |       |       | 5     |
| Butabeta             | 100 | 100 | 100 |       |       |       |
| Beet Naser allah     | 100 | 100 | 100 |       |       |       |
| Temeem               | 90  | 50  | 100 |       |       | 3     |
| Alshedah             | 100 | 80  | 100 |       |       | 1     |
| AL-Fertoos(2)        | 100 |     | 100 |       |       | 5     |
| AL-Ansar (1)         | 100 |     | 100 |       |       | 30    |
| AL-Ahrar - Kenageh   | 100 |     | 100 |       |       | 10    |
| Huleacheah - Gezrah  | 100 |     | 100 |       |       |       |
| AL-Ansar (2)         | 70  |     | 60  |       | 10    | 5     |
| Abu Mehleh           | 100 | 5   | 100 |       |       | 7     |
| AL-Adnanyia          | 25  |     | 100 |       |       | 25    |
| Gendaleh / Albu Zaid | 100 | 100 | 100 |       |       |       |
| Furegat / Abu Ali    | 100 | 10  | 100 |       |       | 3     |
| Audeh                | 100 |     | 100 |       |       |       |
| Saed Serut           | 100 | 30  | 100 | 10    |       | 70    |
| Um regleen           | 100 | 100 | 100 | 10    |       | 15    |
| Hajeah               | 100 | 100 | 100 |       |       |       |
| UmAL Howesh&Refeah   | 100 | 5   | 100 |       |       | 30    |
| Muzerr               | 100 | 100 | 100 |       |       | 30    |
| Mehafeif             | 100 | 10  | 100 |       |       |       |
| Chari                | 100 |     | 100 |       |       |       |
| Nekhash / Bobukheet  | 100 | 100 | 100 |       |       | 1     |
| Suteah               | 100 |     | 100 |       |       | 10    |
| Gemsheh              | 100 |     | 100 |       |       | 10    |
| Murtathea            | 100 |     | 100 |       |       | 10    |
| Baweah               | 100 |     | 100 |       |       | 3     |
| Kefah - Jewheri      | 100 |     | 100 |       |       | 5     |
| AL-Entesar           | 100 | 30  | 70  |       |       |       |
| Huda                 | 100 |     | 100 |       |       | 2     |
| Kerameh              | 25  | 75  | 100 |       |       | 2     |
| Musalekh             | 100 | 100 | 100 |       |       |       |
| Rate                 | 90% | 20% | 94% | 0.28% | 0.23% | 5.97% |

Table (2-8) Annul Agricultural production (ton) of Missan Marshland villages in Missan Governorate.

| Cropped area   Crop | Name of village    | Ri   | ce    | Wh   | neat | Date       | s   | vegetables  | Products |
|--|--------------------|------|-------|------|------|------------|-----|-------------|----------|
| AL-Hewlent   |                    | area |       | area |      | area       |     | area        |          |
| AL-Murean   3000   1500   4000   2000  | AI -Hewlest        |      | 127.5 |      | 170  | (GOIIGIIS) |     | (401141115) |          |
| AL-Fehadyea  |                    |      |       |      |      |            |     |             |          |
| Aun-Haesheh  |                    |      |       | 7000 | 2000 |            |     |             |          |
| AL-Dewemeah   500   250  |                    | 300  | 130   | 2000 | 720  |            |     |             |          |
| Ewan   200   100   500   125   |                    | 500  | 250   | 2000 | 720  | 10         | 10  | 30          | 30       |
| Beet Autea/   Alhuresheen  |                    |      |       | 500  | 125  | 10         | 10  | 30          | 30       |
| Alburesheen  |                    | 200  | 100   | 300  | 125  |            |     |             |          |
| AL-Mufseel   |                    |      |       |      |      |            |     |             |          |
| AL-Kshumes   |                    | 600  | 450   | 4000 | 2000 |            |     |             |          |
| AL-Shebega   |                    |      |       |      |      | 150        | 75  |             |          |
| Aum-Jumeah   |                    |      |       | 1000 | 400  | 150        | 75  |             |          |
| AL-Selany  |                    |      |       | 1050 | 700  | 20         | (   |             |          |
| Meshechekhat   |                    |      |       | 1950 | /00  | 20         | U   | 60          | 15       |
| AL-Theala  |                    | 100  | 114.5 | 400  | 100  |            |     | 00          | 15       |
| AL-Murjaneah   200   200   100   100   50  |                    |      |       |      |      | -          | 2.5 |             |          |
| AL-Mezlek  |                    | 000  | 200   |      |      | 5          | 2.5 |             |          |
| AL-Bondeah   2500   1500   600   |                    |      |       |      |      | 400        | 50  |             |          |
| Kureachi / Bani<br>Ased         750         750         300         8           AL-Eadleah         650         325         8         8         8           Um- Mutaeah         1150         487.5         8         8         9         8           Udeah         150         487.5         8  |                    |      | 600   |      |      | 100        | 50  |             |          |
| Ased         750         750         300   |                    | 2500 |       | 1500 | 600  |            |     |             |          |
| AL-Eadleah 650 325   |                    | 750  |       | 750  | 200  |            |     |             |          |
| Um- Mutaeah         1150         575 <t< td=""><td></td><td></td><td>225</td><td>750</td><td>300</td><td></td><td></td><td></td><td></td></t<>   |                    |      | 225   | 750  | 300  |            |     |             |          |
| Udeah         150         487.5   <td< td=""><td></td><td></td><td></td><td></td><td></td><td></td><td></td><td></td><td></td></td<>   |                    |      |       |      |      |            |     |             |          |
| UM-Tefreah         650         650         ————————————————————————————————————  |                    |      |       |      |      |            |     |             |          |
| Rwfasheah         500         250  |                    |      |       |      |      |            |     |             |          |
| Sheatrah         1000         1000         100         40           Shetheireah         1000         1000         500         100           Reswool         600         450         100         100         100           Abo- derabi         400         300         800         800         100         100           Bureadeh         1500         1500         525         100         1   |                    |      |       |      |      |            |     |             |          |
| Shetheireah         1000         1000         500            Reswool         600         450             Abo- derabi         400         300         800         800           Bureadeh         1500         1500         525            Mesfea         800         400         1000         500            UMESHAHEIF         1250         937.5         625         325             Kureachi / Kenaneh         200         270         108               Tektakeh         1100         275 <td< td=""><td></td><td></td><td></td><td></td><td></td><td></td><td></td><td></td><td></td></td<>  |                    |      |       |      |      |            |     |             |          |
| Reswool         600         450         800         800           Abo- derabi         400         300         800         800           Bureadeh         1500         1500         525         800           Mesfea         800         400         1000         500         800           UMESHAHEIF         1250         937.5         625         325         800         800           Kureachi / Kenaneh         200         270         108         800         800         800         800           Tektakeh         1100         275         800 <td></td> <td></td> <td></td> <td></td> <td></td> <td></td> <td></td> <td></td> <td></td>  |                    |      |       |      |      |            |     |             |          |
| Abo- derabi         400         300         800         800         800           Bureadeh         1500         1500         525         800   |                    |      |       | 1000 | 500  |            |     |             |          |
| Bureadeh         1500         1500         525   |                    |      |       |      |      |            |     |             |          |
| Mesfea         800         400         1000         500            UMESHAHEIF         1250         937.5         625         325             Kureachi / Kenaneh         200         270         108  |                    |      |       |      |      |            |     |             |          |
| UMESHAHEIF         1250         937.5         625         325  <   |                    |      |       |      |      |            |     |             |          |
| Kureachi / Kenaneh         200         270         108   |                    |      |       |      |      |            |     |             |          |
| Tektakeh         1100         275         ————————————————————————————————————   |                    |      | 937.5 |      |      |            |     |             |          |
| Meshreah         700         175         6           Abo-khutarat         500         200         2000         500           Auread         1000         700         1500         750           Suleameah         3400         1200         1200           Germely         3000         750         1200           Sader-Alheshereah         30         15         1500         750           Keweiz         3000         1500         1500         1500           AL-Meheareh         40         40         2500         1250         1250           AL-Kahaseif         20         8         500         200         1200         1200           Furegat/Kaabi         80         12         16.5         1200         16.5         16.5           Furegat/Kenhar         1000         1000         1000         400         400         1000         1000         1000  | Kureachi / Kenaneh | 200  |       |      |      |            |     |             |          |
| Abo-khutarat         500         200         2000         500  <   |                    |      |       |      |      |            |     |             |          |
| Auread       1000       700       1500       750          Suleameah       3400       1200          Germely       3000       750          Sader-Alheshereah       30       15       1500       750         Keweiz       3000       1500          AL-Meheareh       40       40       2500       1250         AL-Kahaseif       20       8       500       200         Furegat/Kaabi       80       12          Abu-chelib       50       30       50       16.5         Furegat/Kenhar       1000       1000       400  | Meshreah           |      |       |      |      |            |     |             |          |
| Suleameah         3400         1200  | Abo-khutarat       |      |       |      |      |            |     |             |          |
| Germely         3000         750            Sader-Alheshereah         30         15         1500         750           Keweiz         3000         1500            AL-Meheareh         40         40         2500         1250           AL-Kahaseif         20         8         500         200           Furegat/Kaabi         80         12            Abu-chelib         50         30         50         16.5           Furegat/Kenhar         1000         1000         400   |                    | 1000 | 700   |      |      |            |     |             |          |
| Sader-Alheshereah         30         15         1500         750   | Suleameah          |      |       |      |      |            |     |             |          |
| Keweiz         3000         1500         1500           AL-Meheareh         40         40         2500         1250           AL-Kahaseif         20         8         500         200           Furegat/Kaabi         80         12         12           Abu-chelib         50         30         50         16.5           Furegat/Kenhar         1000         1000         400         1000   | - v                |      |       |      |      |            |     |             |          |
| AL-Meheareh       40       40       2500       1250  | Sader-Alheshereah  | 30   | 15    |      |      |            |     |             |          |
| AL-Kahaseif       20       8       500       200   | Keweiz             |      |       |      | 1500 |            |     |             |          |
| Furegat/Kaabi         80         12  | AL-Meheareh        | 40   | 40    | 2500 | 1250 |            |     |             |          |
| Furegat/Kaabi         80         12  | AL-Kahaseif        | 20   | 8     | 500  | 200  |            |     |             |          |
| Abu-chelib         50         30         50         16.5           Furegat/Kenhar         1000         1000         400  |                    |      |       |      |      |            |     |             |          |
| Furegat/Kenhar 1000 1000 1000 400  | U                  | 50   | 30    |      |      |            |     |             |          |
|  |                    |      |       |      |      |            |     |             |          |
|  | Abu-Ageil          | 1000 | 750   | 1000 | 500  |            |     |             |          |

| AL-Mahasena       | 1200  | 1200      | 1200  | 600      |     |       |    |    |
|-------------------|-------|-----------|-------|----------|-----|-------|----|----|
| Al-Fetleh         | 500   | 375       | 500   | 375      |     |       |    |    |
| AL-sheganba       | 900   | 675       |       |          |     |       |    |    |
| AL-Emshan         | 50    | 25        |       |          |     |       |    |    |
| AL-Fertoos(1)     |       |           |       |          |     |       |    |    |
| Butabeta          |       |           | 1700  | 850      |     |       |    |    |
| Beet Naser allah  | 20000 | 20000     | 20000 | 20000    |     |       |    |    |
| Temeem            | 80    | 40        | 200   | 100      |     |       |    |    |
| Alshedah          | 500   | 250       | 2000  | 500      |     |       |    |    |
| AL-Fertoos(2)     | 2000  | 1500      | 900   | 450      |     |       |    |    |
| AL-Ansar (1)      | 600   | 300       | 3000  | 1200     | 5   | 1250  |    |    |
| AL-Ahrar -        |       | 200       |       | 1200     | •   | 1200  |    |    |
| Kenageh           | 100   | 75        | 750   | 375      |     |       |    |    |
| Huleacheah -      |       |           |       |          |     |       |    |    |
| Gezrah            | 150   | 100       | 1500  | 750      |     |       |    |    |
| AL-Ansar (2)      |       |           | 3000  | 1500     |     |       |    |    |
| Abu Mehleh        | 400   | 300       | 400   | 200      |     |       |    |    |
| AL-Adnanyia       | 150   | 115       | 150   | 75       |     |       |    |    |
| Gendaleh / Albu   | 100   |           |       |          |     |       |    |    |
| Zaid              | 1500  | 1150      | 1500  | 750      |     |       |    |    |
| Furegat / Abu Ali | 1000  | 1000      | 1000  | 500      |     |       |    |    |
| Audeh             | 50    | 25        | 600   | 60       | 40  | 8     |    |    |
| Saed Serut        | 30    | 22.5      | 300   | 150      | 3   | 2.5   |    |    |
| Um regleen        | 5     | 3.75      | 1000  | 200      | 175 | 87.5  |    |    |
| Hajeah            | 150   | 75        | 250   | 125      | 20  | 2     |    |    |
| UmAL              |       |           |       | 120      |     |       |    |    |
| Howesh&Refeah     | 15    | 7.5       | 300   | 150      | 3   | 2.5   |    |    |
| Muzerr            | 220   | 110       | 500   | 250      |     |       |    |    |
| Mehafeif          |       |           | 1000  | 500      |     |       |    |    |
| Chari             |       |           | 2000  | 1000     |     |       |    |    |
| Nekhash /         |       |           |       |          |     |       |    |    |
| Bobukheet         | 200   | 100       | 2500  | 1250     |     |       |    |    |
| Suteah            |       |           | 1000  | 500      |     |       |    |    |
| Gemsheh           |       |           | 400   | 200      |     |       |    |    |
| Murtathea         |       |           | 200   | 100      |     |       |    |    |
| Baweah            |       |           |       |          |     |       |    |    |
| Kefah - Jewheri   |       |           | 1000  | 500      |     |       |    |    |
| AL-Entesar        |       |           | 800   | 240      |     |       |    |    |
| Huda              | 310   |           | 310   | 93       |     |       | 1  |    |
| Kerameh           | 30    | 15        | 800   | 240      |     |       | 1  |    |
| Musalekh          | - 55  | 10        | 1000  | 500      |     |       |    |    |
|                   | 55200 | 44,201.75 | 96020 | 54,229.5 | 531 | 1,496 | 90 | 45 |
| Total             | 35200 | 44,201.75 | 90020 | 34,429.5 | 531 | 1,490 | 90 | 45 |

Table (2-9) Number of Livestock Reared in Marshes & Marsh Outskirts in Missan Marshland Villages.

| Name of village         | No. &Kind of Livestock Reared |      |       |  |  |  |
|-------------------------|-------------------------------|------|-------|--|--|--|
|                         | Buffaloes                     | cows | Sheep |  |  |  |
| AL-Hewleat              | 670                           | 780  | 170   |  |  |  |
| AL-Murean               | 250                           | 1750 | 4000  |  |  |  |
| AL-Fehadyea             |                               | 200  | 150   |  |  |  |
| Aum-Haesheh             |                               | 700  | 2000  |  |  |  |
| AL-Dewemeah             | 20                            | 800  | 1200  |  |  |  |
| Ewan                    | 60                            | 500  | 1000  |  |  |  |
| Beet Autea/ Alhuresheen |                               | 1375 | 2500  |  |  |  |
| AL-Mufseel              | 60                            | 650  | 8000  |  |  |  |
| ALKshumes               | 165                           | 1350 | 3500  |  |  |  |
| AL-Shebega              |                               | 65   | 235   |  |  |  |
| Aum-Jumeah              | 135                           | 895  | 1270  |  |  |  |
| AL-Selany               | 55                            | 750  | 275   |  |  |  |
| Meshechekhat            |                               | 600  | 1250  |  |  |  |
| AL-Theala               | 15                            | 350  | 2000  |  |  |  |
| AL-Murjaneah            | 90                            | 350  | 1500  |  |  |  |
| AL-Mezlek               | 650                           | 890  | 2365  |  |  |  |
| AL-Bondeah              | 150                           | 350  | 1900  |  |  |  |
| Kureachi / Bani Ased    | 65                            | 750  | 1350  |  |  |  |
| AL-Eadleah              | 175                           | 450  | 250   |  |  |  |
| Um- Mutaeah             |                               | 530  | 950   |  |  |  |
| Udeah                   |                               | 1350 | 650   |  |  |  |
| UM-Tefreah              |                               | 500  | 350   |  |  |  |
| Rwfasheah               | 125                           | 1235 | 2250  |  |  |  |
| Sheatrah                |                               | 400  | 850   |  |  |  |
| Shetheireah             |                               | 500  | 1650  |  |  |  |
| Reswool                 | 35                            | 700  | 1000  |  |  |  |
| Abo- derabi             |                               | 200  | 1500  |  |  |  |
| Bureadeh                | 150                           | 650  | 2000  |  |  |  |
| Mesfea                  | 150                           | 450  | 1200  |  |  |  |
| UMESHAHEIF              |                               | 200  | 4000  |  |  |  |
| Kureachi / Kenaneh      | 30                            | 130  | 750   |  |  |  |
| Tektakeh                | 150                           | 150  | 500   |  |  |  |
| Meshreah                | 300                           | 1300 | 850   |  |  |  |
| Abo-khutarat            | 1000                          | 2000 | 3000  |  |  |  |
| Auread                  | 100                           | 500  | 1000  |  |  |  |
| Suleameah               | 1700                          | 2700 | 4000  |  |  |  |
| Germely                 | 500                           | 1200 | 50    |  |  |  |
| Sader-Alheshereah       | 120                           | 750  | 1750  |  |  |  |
| Keweiz                  | 650                           | 4500 | 15000 |  |  |  |
| AL-Meheareh             | 15                            | 450  | 1500  |  |  |  |
| AL-Kahaseif             | 50                            | 450  | 850   |  |  |  |
| Furegat/Kaabi           | 50                            | 350  | 250   |  |  |  |
| Abu-chelib              |                               | 200  | 350   |  |  |  |
| Furegat/Kenhar          | 1500                          | 900  | 1000  |  |  |  |

|                      |       | •     |      |
|----------------------|-------|-------|------|
| Abu-Ageil            | 250   | 2000  | 1500 |
| AL-Mahasena          | 1750  | 2950  | 400  |
| Al-Fetleh            | 3000  | 4500  | 1250 |
| AL-sheganba          | 2250  | 1500  |      |
| AL-Emshan            | 500   | 350   | 150  |
| AL-Fertoos(1)        | 4500  | 8000  | 3000 |
| Butabeta             | 2650  | 1750  |      |
| Beet Naser allah     | 50000 | 35000 | 5000 |
| Temeem               | 300   | 1500  | 150  |
| Alshedah             | 30    | 3000  | 150  |
| AL-Fertoos(2)        | 900   | 4000  | 500  |
| AL-Ansar (1)         | 50    | 250   | 500  |
| AL-Ahrar - Kenageh   | 50    | 275   | 950  |
| Huleacheah - Gezrah  | 65    | 450   | 750  |
| AL-Ansar (2)         | 300   | 650   | 1000 |
| Abu Mehleh           | 25    | 550   | 450  |
| AL-Adnanyia          | 100   | 170   | 65   |
| Gendaleh / Albu Zaid | 450   | 1300  | 2500 |
| Furegat / Abu Ali    | 850   | 1150  | 1000 |
| Audeh                | 15    | 200   | 1000 |
| Saed Serut           | 100   | 150   | 500  |
| Um regleen           | 30    | 300   | 750  |
| Hajeah               | 100   | 500   | 350  |
| UmAL Howesh&Refeah   | 60    | 160   | 80   |
| Muzerr               | 25    | 300   | 1000 |
| Mehafeif             | 50    | 1500  | 2000 |
| Chari                | 30    | 150   | 200  |
| Nekhash / Bobukheet  | 400   | 700   | 200  |
| Suteah               | 500   | 1200  | 2000 |
| Gemsheh              | 25    | 200   | 500  |
| Murtathea            | 7     | 60    | 1200 |
| Baweah               | 35    | 750   |      |
| Kefah - Jewheri      | 50    | 400   | 300  |
| AL-Entesar           | 50    | 250   | 250  |
| Huda                 | 500   | 100   | 400  |
| Kerameh              | 950   | 350   |      |
| Musalekh             | 135   | 200   | 350  |
|                      |       |       |      |

 $Table\ (2\textbf{-}10)\ Drinking\ Water\ Sources\ in\ Missan\ Marshland\ Villages.$ 

| Name of village             | Drinking Water Sources |         |        |          |                 |              |          |
|-----------------------------|------------------------|---------|--------|----------|-----------------|--------------|----------|
|                             | Pipelines              | H / day | Tanker | per Week | Marsh/<br>River | Others       | Coast    |
| AL-Hewleat                  |                        |         |        |          | ×               |              |          |
| AL-Murean                   |                        |         |        |          | ×               |              |          |
| AL-Fehadyea                 |                        |         |        |          | ×               |              |          |
| Aum-Haesheh                 |                        |         |        |          | ×               |              |          |
| AL-Dewemeah                 |                        |         |        |          | ×               |              |          |
| Ewan                        |                        |         |        |          | ×               |              |          |
| Beet Autea/ Alhuresheen     |                        |         |        |          | ×               |              |          |
| AL-Mufseel                  |                        |         |        |          | ×               |              |          |
| ALKshumes                   |                        |         |        |          | ×               |              |          |
| AL-Shebega                  |                        |         |        |          | ×               |              |          |
| Aum-Jumeah                  |                        |         |        |          | ×               |              |          |
| AL-Selany                   | ×                      | 3hours  |        |          | ×               |              |          |
| Meshechekhat                |                        | SHOULS  |        |          | ×               |              | +        |
| AL-Theala                   |                        |         |        |          |                 |              | +        |
|                             |                        |         |        |          | X               |              | +        |
| AL Maglaly                  |                        |         |        |          | X               |              | +        |
| AL-Mezlek                   |                        |         |        |          | ×               |              |          |
| AL-Bondeah                  |                        |         |        |          | ×               |              |          |
| Kureachi / Bani Ased        |                        |         |        |          | ×               |              |          |
| AL-Eadleah                  |                        |         |        |          | ×               |              |          |
| Um- Mutaeah                 |                        |         |        |          | ×               |              | <u> </u> |
| Udeah                       |                        |         |        |          | ×               |              |          |
| UM-Tefreah                  |                        |         |        |          | ×               |              |          |
| Rwfasheah                   |                        |         |        |          | ×               |              |          |
| Sheatrah                    |                        |         |        |          | ×               |              |          |
| Shetheireah                 |                        |         |        |          | ×               |              |          |
| Reswool                     |                        |         |        |          | ×               |              |          |
| Abo- derabi                 |                        |         |        |          | ×               |              |          |
| Bureadeh                    |                        |         |        |          | ×               |              |          |
| Mesfea                      |                        |         |        |          | ×               |              |          |
| UMESHAHEIF                  |                        |         |        |          | ×               |              |          |
| Kureachi / Kenaneh          |                        |         |        |          | ×               |              |          |
| Tektakeh                    |                        |         |        |          | ×               |              |          |
| Meshreah                    |                        |         |        |          |                 | Wells        |          |
| Abo-khutarat                |                        |         |        |          | ×               | 1, 0115      |          |
| Auread                      |                        |         |        |          | ×               |              |          |
| Suleameah                   |                        |         |        |          |                 | Wells        |          |
| Germely                     |                        |         |        |          |                 | Special Cars | 25       |
| Sader-Alheshereah           |                        |         |        |          |                 | Special Cars | 25       |
| Keweiz                      |                        |         |        |          | ×               |              | +        |
| AL-Meheareh                 |                        | 3 hours |        |          | _ ^             |              | 1        |
| AL-Wienearen<br>AL-Kahaseif | ×                      | 3 HOURS |        |          |                 |              | +        |
|                             |                        |         |        |          | X               |              | +        |
| Furegat/Kaabi               |                        |         |        |          | ×               | C            | 25       |
| Abu-chelib                  |                        |         |        |          | ×               | Special Cars | 25       |
| Furegat/Kenhar              |                        |         |        |          | ×               |              | 1        |
| Abu-Ageil                   |                        |         |        |          | ×               |              |          |
| AL-Mahasena                 |                        |         |        |          | ×               |              | ļ        |
| Al-Fetleh                   | ×                      | 3 hours |        |          |                 |              |          |
| AL-sheganba                 | ×                      | 3hours  |        |          |                 |              |          |
| AL-Emshan                   | ×                      | 3hours  |        |          |                 |              |          |
| AL-Fertoos(1)               | ×                      | 3hours  |        |          |                 |              |          |

| Butabeta             |    |        |  | ×  |                |    |
|----------------------|----|--------|--|----|----------------|----|
| Beet Naser allah     |    |        |  | ×  |                |    |
| Temeem               |    |        |  | ×  |                |    |
| Alshedah             |    |        |  | ×  |                |    |
| AL-Fertoos(2)        | ×  | 3hours |  |    |                |    |
| AL-Ansar (1)         | ×  | 3hours |  |    |                |    |
| AL-Ahrar - Kenageh   |    |        |  | ×  |                |    |
| Huleacheah - Gezrah  |    |        |  | ×  |                |    |
| AL-Ansar (2)         | ×  | 3hours |  | ×  |                |    |
| Abu Mehleh           | ×  | 3hours |  |    |                |    |
| AL-Adnanyia          | ×  | 3hours |  | ×  |                |    |
| Gendaleh / Albu Zaid |    |        |  | ×  |                |    |
| Furegat / Abu Ali    |    |        |  | ×  |                |    |
| Audeh                |    |        |  |    |                |    |
| Saed Serut           | ×  | 3hours |  |    |                |    |
| Um regleen           |    |        |  |    |                |    |
| Hajeah               |    |        |  | ×  |                |    |
| UmAL Howesh&Refeah   |    |        |  | ×  |                |    |
| Muzerr               |    |        |  | ×  | Special Cars   | 25 |
| Mehafeif             |    |        |  |    | RO Transported | 25 |
| Chari                |    |        |  |    | RO Transported | 25 |
| Nekhash / Bobukheet  |    |        |  | ×  |                |    |
| Suteah               |    |        |  |    | RO Transported | 25 |
| Gemsheh              | ×  | 3hours |  |    |                |    |
| Murtathea            | ×  | 3hours |  |    |                |    |
| Baweah               |    |        |  | ×  |                |    |
| Kefah - Jewheri      |    |        |  | ×  | RO Transported | 25 |
| AL-Entesar           |    |        |  | ×  |                |    |
| Huda                 |    |        |  |    | RO Transported | 25 |
| Kerameh              |    |        |  | ×  |                |    |
| Musalekh             |    |        |  | ×  |                |    |
| Total                | 14 |        |  | 61 |                |    |

 $Table\ (2\textbf{-}11)\ Water\ Sources\ for\ Washing\ \&\ Agriculture\ in\ Marshes\ of\ Missan\ Governorate.$ 

| Name of village                       | Washing & Agriculture Water Sources |         |              |        |  |  |  |
|---------------------------------------|-------------------------------------|---------|--------------|--------|--|--|--|
|                                       | Pipelines                           | Tankers | Marsh /River | Others |  |  |  |
| AL-Hewleat                            |                                     |         | ×            |        |  |  |  |
| AL-Murean                             |                                     |         | ×            |        |  |  |  |
| AL-Fehadyea                           |                                     |         | ×            |        |  |  |  |
| Aum-Haesheh                           |                                     |         | ×            |        |  |  |  |
| AL-Dewemeah                           |                                     |         | ×            |        |  |  |  |
| Ewan                                  |                                     |         | ×            |        |  |  |  |
| Beet Autea/ Alhuresheen               |                                     |         | ×            |        |  |  |  |
| AL-Mufseel                            |                                     |         | ×            |        |  |  |  |
| ALKshumes                             |                                     |         | ×            |        |  |  |  |
| AL-Shebega                            |                                     |         | ×            |        |  |  |  |
| Aum-Jumeah                            |                                     |         | ×            |        |  |  |  |
| AL-Selany                             | ×                                   |         | ×            |        |  |  |  |
| Meshechekhat                          |                                     |         | ×            |        |  |  |  |
| AL-Theala                             |                                     |         | ×            |        |  |  |  |
| AL-Murjaneah                          |                                     |         | ×            |        |  |  |  |
| AL-Mezlek                             |                                     |         | ×            |        |  |  |  |
| AL-Bondeah                            |                                     |         | ×            |        |  |  |  |
| Kureachi / Bani Ased                  |                                     |         | ×            |        |  |  |  |
| AL-Eadleah                            |                                     |         | ×            |        |  |  |  |
| Um- Mutaeah                           |                                     |         | ×            |        |  |  |  |
| Udeah                                 |                                     |         | ×            |        |  |  |  |
| UM-Tefreah                            |                                     |         | ×            |        |  |  |  |
| Rwfasheah                             |                                     |         | ×            |        |  |  |  |
| Sheatrah                              |                                     |         | ×            |        |  |  |  |
| Shetheireah                           |                                     |         | ×            |        |  |  |  |
| Reswool                               |                                     |         | ×            |        |  |  |  |
| Abo- derabi                           |                                     |         | ×            |        |  |  |  |
| Bureadeh                              |                                     |         | ×            |        |  |  |  |
| Mesfea                                |                                     |         | ×            |        |  |  |  |
| UMESHAHEIF                            |                                     |         | ×            |        |  |  |  |
| Kureachi / Kenaneh                    |                                     |         | ×            |        |  |  |  |
| Tektakeh                              |                                     |         | ×            |        |  |  |  |
| Meshreah                              |                                     |         | ×            |        |  |  |  |
| Abo-khutarat                          |                                     |         | ×            |        |  |  |  |
| Auread                                |                                     |         | ×            |        |  |  |  |
| Suleameah                             |                                     |         | ×            |        |  |  |  |
| Germely                               |                                     |         | ×            |        |  |  |  |
| Sader-Alheshereah                     |                                     |         | ×            |        |  |  |  |
| Keweiz                                |                                     |         | ×            |        |  |  |  |
| AL-Meheareh                           | ×                                   |         | ×            |        |  |  |  |
| AL-Kahaseif                           |                                     |         | ×            |        |  |  |  |
| Furegat/Kaabi                         |                                     |         | ×            |        |  |  |  |
| Abu-chelib                            |                                     |         | ×            |        |  |  |  |
| Furegat/Kenhar                        |                                     |         | ×            |        |  |  |  |
| Abu-Ageil                             |                                     |         | ×            |        |  |  |  |
| AL-Mahasena                           |                                     |         | ×            |        |  |  |  |
| Al-Fetleh                             | ×                                   |         | ×            |        |  |  |  |
| AL-sheganba                           | ×                                   |         | ×            |        |  |  |  |
| AL-Emshan                             | ×                                   |         | ×            |        |  |  |  |
| · · · · · · · · · · · · · · · · · · · | ^                                   | 1       | ^            | l .    |  |  |  |

| AL-Fertoos(1)        | ×  |    |
|----------------------|----|----|
| Butabeta             |    | ×  |
| Beet Naser allah     |    | X  |
| Temeem               |    | X  |
| Alshedah             |    | X  |
| AL-Fertoos(2)        | ×  | ×  |
| AL-Ansar (1)         | ×  |    |
| AL-Ahrar - Kenageh   |    | ×  |
| Huleacheah - Gezrah  |    | X  |
| AL-Ansar (2)         | ×  | X  |
| Abu Mehleh           |    | X  |
| AL-Adnanyia          | ×  | ×  |
| Gendaleh / Albu Zaid |    | X  |
| Furegat / Abu Ali    |    | X  |
| Audeh                |    | X  |
| Saed Serut           | ×  | X  |
| Um regleen           |    | X  |
| Hajeah               |    | X  |
| UmAL Howesh&Refeah   |    | X  |
| Muzerr               |    | X  |
| Mehafeif             |    | X  |
| Chari                |    | X  |
| Nekhash / Bobukheet  |    | X  |
| Suteah               |    | X  |
| Gemsheh              | ×  |    |
| Murtathea            | ×  |    |
| Baweah               |    | X  |
| Kefah - Jewheri      |    | X  |
| AL-Entesar           |    | X  |
| Huda                 |    | X  |
| Kerameh              |    | X  |
| Musalekh             |    | ×  |
| Total                | 13 | 77 |

Table (2-12) Drinking Water Quantity & Quallity in Marshes of Missan Govenorate.

|                         | Qua        | antity       |            | Quality      |
|-------------------------|------------|--------------|------------|--------------|
| Name of village         | Sufficient | Insufficient | Acceptable | Unacceptable |
| AL-Hewleat              | ×          |              | Î          | ×            |
| AL-Murean               | ×          |              |            | ×            |
| AL-Fehadyea             | ×          |              |            | ×            |
| Aum-Haesheh             | ×          |              |            | ×            |
| AL-Dewemeah             | ×          |              |            | ×            |
| Ewan                    | ×          |              |            | ×            |
| Beet Autea/ Alhuresheen | ×          |              |            | ×            |
| AL-Mufseel              | ×          |              |            | ×            |
| ALKshumes               | ×          |              |            | ×            |
| AL-Shebega              | ×          |              |            | ×            |
| Aum-Jumeah              | ×          |              |            | ×            |
| AL-Selany               | ×          |              |            | ×            |
| Meshechekhat            | ×          |              |            | ×            |
| AL-Theala               | ×          |              | 1          | ×            |
| AL-Murjaneah            | ×          |              |            | ×            |
| AL-Mezlek               | ×          |              |            | ×            |
| AL-Bondeah              | ×          |              |            | ×            |
| Kureachi / Bani Ased    | ×          |              |            | ×            |
| AL-Eadleah              | ×          |              |            | ×            |
| Um- Mutaeah             | ×          |              |            | ×            |
| Udeah                   | ×          |              |            | ×            |
| UM-Tefreah              | ×          |              |            | ×            |
| Rwfasheah               | ×          |              |            | ×            |
| Sheatrah                | ×          |              |            | ×            |
| Shetheireah             | ×          |              |            | ×            |
| Reswool                 | ×          |              |            | ×            |
| Abo- derabi             | ×          |              |            | ×            |
| Bureadeh                | ×          |              |            | ×            |
| Mesfea                  | ×          |              |            | ×            |
| UMESHAHEIF              | ×          |              |            | ×            |
| Kureachi / Kenaneh      | ×          |              |            | ×            |
| Tektakeh                | ×          |              |            | ×            |
| Meshreah                | ×          |              |            | ×            |
| Abo-khutarat            | ×          |              |            | ×            |
| Auread                  | ×          |              |            | ×            |
| Suleameah               | ×          |              |            | ×            |
| Germely                 | ×          |              | ×          | ^            |
| Sader-Alheshereah       | ×          |              | ^          | ×            |
| Keweiz                  | ×          |              |            | ×            |
| AL-Meheareh             | ×          |              | ×          | ^            |
| AL-Kahaseif             | ×          |              |            | ×            |
| Furegat/Kaabi           | ×          |              |            | ×            |
| Abu-chelib              | ×          |              | ~          | ^            |
|                         |            |              | ×          |              |
| Furegat/Kenhar          | ×          |              |            | X            |
| Abu-Ageil               | ×          |              |            | ×            |
| AL-Mahasena             | ×          |              |            | ×            |
| Al-Fetleh               | ×          |              |            | ×            |
| AL-sheganba             | ×          |              |            | ×            |
| AL-Emshan               | ×          |              |            | ×            |

| AL-Fertoos(1)        | ×  |   | ×  |
|----------------------|----|---|----|
| Butabeta             | ×  |   | ×  |
| Beet Naser allah     | ×  |   | ×  |
| Temeem               | ×  |   | ×  |
| Alshedah             | ×  |   | ×  |
| AL-Fertoos(2)        | ×  |   | ×  |
| AL-Ansar (1)         | ×  |   | ×  |
| AL-Ahrar - Kenageh   | ×  |   | ×  |
| Huleacheah - Gezrah  | ×  |   | ×  |
| AL-Ansar (2)         | ×  |   | ×  |
| Abu Mehleh           | ×  |   | ×  |
| AL-Adnanyia          | ×  |   | ×  |
| Gendaleh / Albu Zaid | ×  |   | ×  |
| Furegat / Abu Ali    | ×  |   | ×  |
| Audeh                | ×  | × |    |
| Saed Serut           | ×  | × |    |
| Um regleen           | ×  | × |    |
| Hajeah               | ×  |   | ×  |
| UmAL Howesh&Refeah   | ×  |   | ×  |
| Muzerr               | ×  |   | ×  |
| Mehafeif             | ×  | × |    |
| Chari                | ×  |   | ×  |
| Nekhash / Bobukheet  | ×  |   | ×  |
| Suteah               | ×  | × |    |
| Gemsheh              | ×  |   | ×  |
| Murtathea            | ×  |   | ×  |
| Baweah               | ×  |   | X  |
| Kefah - Jewheri      | ×  |   | ×  |
| AL-Entesar           | ×  |   | ×  |
| Huda                 | ×  | × |    |
| Kerameh              | ×  |   | ×  |
| Musalekh             | ×  |   | ×  |
| Total                | 81 | 9 | 72 |

Table (2-13) Methods of Sanitation used in the marshes of Missan Govenorate.

|                            | Methods of Sanitation |               |                |                         |        |  |  |  |  |
|----------------------------|-----------------------|---------------|----------------|-------------------------|--------|--|--|--|--|
| Name of village            | Septic<br>Tanks       | Pit laterines | sewerage       | Dirct outside the house | Others |  |  |  |  |
| AL-Hewleat                 |                       |               |                | ×                       |        |  |  |  |  |
| AL-Murean                  |                       |               | ×              | ×                       |        |  |  |  |  |
| AL-Fehadyea                |                       | ×             |                | ×                       |        |  |  |  |  |
| Aum-Haesheh                |                       | ×             |                | ×                       |        |  |  |  |  |
| AL-Dewemeah                |                       | ×             |                | ×                       |        |  |  |  |  |
| Ewan                       |                       | ×             |                | ×                       |        |  |  |  |  |
| Beet Autea/ Alhuresheen    |                       | ×             |                | ×                       |        |  |  |  |  |
| AL-Mufseel                 |                       | ×             |                | ×                       |        |  |  |  |  |
| ALKshumes                  |                       | ×             |                | ×                       |        |  |  |  |  |
| AL-Shebega                 |                       | ×             |                | ×                       |        |  |  |  |  |
| Aum-Jumeah                 |                       | ×             |                | ×                       |        |  |  |  |  |
| AL-Selany                  |                       | ×             | ×              | X                       |        |  |  |  |  |
| Meshechekhat               |                       | ×             |                | ×                       |        |  |  |  |  |
| AL-Theala                  |                       |               |                | ×                       |        |  |  |  |  |
| AL-Murjaneah               |                       |               | ×              |                         |        |  |  |  |  |
| AL-Mezlek                  |                       | ×             |                | ×                       |        |  |  |  |  |
| AL-Bondeah                 |                       | ×             |                |                         |        |  |  |  |  |
| Kureachi / Bani Ased       |                       | ×             |                |                         |        |  |  |  |  |
| AL-Eadleah                 |                       | ×             |                | X                       |        |  |  |  |  |
| Um- Mutaeah                |                       | ×             |                | ×                       |        |  |  |  |  |
| Udeah                      |                       | ×             |                | ×                       |        |  |  |  |  |
| UM-Tefreah                 |                       | ×             |                | ×                       |        |  |  |  |  |
| Rwfasheah                  |                       | ×             |                | ×                       |        |  |  |  |  |
| Sheatrah                   |                       |               |                | ×                       |        |  |  |  |  |
| Shetheireah                |                       | ×             |                | ×                       |        |  |  |  |  |
| Reswool                    |                       |               |                | ×                       |        |  |  |  |  |
| Abo- derabi                |                       | ×             |                | ×                       |        |  |  |  |  |
| Bureadeh                   |                       |               |                | ×                       |        |  |  |  |  |
| Mesfea                     |                       | ×             |                | ×                       |        |  |  |  |  |
| UMESHAHEIF                 |                       | ×             |                | ×                       |        |  |  |  |  |
| Kureachi / Kenaneh         |                       | ×             |                |                         |        |  |  |  |  |
| Tektakeh                   |                       | ×             |                |                         |        |  |  |  |  |
| Meshreah                   |                       |               |                | ×                       |        |  |  |  |  |
| Abo-khutarat               |                       |               |                | ×                       |        |  |  |  |  |
| Auread                     |                       | ×             | 1              | .,                      |        |  |  |  |  |
| Suleameah                  |                       |               |                | ×                       |        |  |  |  |  |
| Germely                    |                       |               |                | ×                       |        |  |  |  |  |
| Sader-Alheshereah          |                       |               | ×              | ×                       |        |  |  |  |  |
| Keweiz                     |                       |               | ×              | ×                       |        |  |  |  |  |
| AL-Meheareh                |                       | ×             | ×              | ×                       |        |  |  |  |  |
| AL-Kahaseif                |                       | ×             | <del>  ^</del> | ×                       |        |  |  |  |  |
| Furegat/Kaabi              |                       |               | +              | ×                       |        |  |  |  |  |
| Abu-chelib                 |                       |               | ×              | ×                       |        |  |  |  |  |
| Furegat/Kenhar             |                       |               | <del>  ^</del> | ×                       |        |  |  |  |  |
| Abu-Ageil                  |                       | ×             |                | ^                       |        |  |  |  |  |
| AL-Mahasena                |                       | ^             | +              | ×                       |        |  |  |  |  |
| Al-Fetleh                  |                       |               | +              | ×                       |        |  |  |  |  |
| AL-sheganba                |                       |               | +              | ×                       |        |  |  |  |  |
| AL-Emshan                  |                       |               |                | x                       |        |  |  |  |  |
| AL-Emsnan<br>AL-Fertoos(1) |                       | +             | +              |                         |        |  |  |  |  |
| AL-FEITOOS(1)              |                       |               |                | X                       |        |  |  |  |  |

| Butabeta             |   |    |    | ×  |  |
|----------------------|---|----|----|----|--|
| Beet Naser allah     |   |    |    | ×  |  |
| Temeem               |   | ×  |    | X  |  |
| Alshedah             |   |    |    | X  |  |
| AL-Fertoos(2)        |   |    |    | X  |  |
| AL-Ansar (1)         |   |    | ×  |    |  |
| AL-Ahrar - Kenageh   |   | ×  |    | ×  |  |
| Huleacheah - Gezrah  |   | ×  |    |    |  |
| AL-Ansar (2)         |   |    | ×  | ×  |  |
| Abu Mehleh           |   |    | ×  | ×  |  |
| AL-Adnanyia          |   | ×  | ×  | ×  |  |
| Gendaleh / Albu Zaid |   |    |    | ×  |  |
| Furegat / Abu Ali    |   |    |    | ×  |  |
| Audeh                |   | ×  |    | ×  |  |
| Saed Serut           | × |    |    |    |  |
| Um regleen           |   | ×  |    | ×  |  |
| Hajeah               |   | ×  |    |    |  |
| UmAL Howesh&Refeah   |   |    |    | ×  |  |
| Muzerr               |   | ×  |    |    |  |
| Mehafeif             |   | ×  |    |    |  |
| Chari                |   |    |    | ×  |  |
| Nekhash / Bobukheet  |   |    |    | ×  |  |
| Suteah               |   |    |    | ×  |  |
| Gemsheh              |   |    |    | ×  |  |
| Murtathea            |   |    | ×  |    |  |
| Baweah               |   | ×  |    | ×  |  |
| Kefah - Jewheri      |   |    | ×  |    |  |
| AL-Entesar           |   |    | ×  |    |  |
| Huda                 |   |    |    | ×  |  |
| Kerameh              |   | ×  |    | ×  |  |
| Musalekh             |   |    |    | ×  |  |
| Total                | 1 | 40 | 14 | 65 |  |

Table (2-14) Numbers of Primary School & No. of Pupils & Teachers in Marshland Villages in Missan Govenorate.

| Name of village              |           | Not                                   | No. of   | No. of | No. of   | No. of   | Distance to the |
|------------------------------|-----------|---------------------------------------|----------|--------|----------|----------|-----------------|
| T (MILLO OI VILLINGO         | Available | available                             | School   | pupils | Teachers | Classes  | nearest school  |
| AL-Hewleat                   | ×         |                                       | 1        | 100    | 7        | 6        |                 |
| AL-Murean                    | ×         |                                       | 1        | 120    | 8        | 6        |                 |
| AL-Fehadyea                  |           | ×                                     |          |        |          |          | 8               |
| Aum-Haesheh                  |           | ×                                     |          |        |          |          | 7               |
| AL-Dewemeah                  | ×         |                                       | 1        | 50     | 6        | 6        |                 |
| Ewan                         |           | ×                                     |          |        |          |          | 2               |
| Beet Autea/                  |           |                                       |          |        |          |          |                 |
| Alhuresheen                  | ×         |                                       | 1        | 120    | 3        | 6        |                 |
| AL-Mufseel                   | ×         |                                       | 1        | 250    | 7        | 6        |                 |
| ALKshumes                    | ×         |                                       | 1        | 450    | 10       | 6        |                 |
| AL-Shebega                   |           | ×                                     |          |        |          |          | 2               |
| Aum-Jumeah                   |           | ×                                     |          |        |          |          | 13              |
| AL-Selany                    | ×         |                                       | 1        | 150    | 5        | 6        | _               |
| Meshechekhat                 |           | ×                                     |          |        | -        |          | 1.5             |
| AL-Theala                    | ×         |                                       | 1        | 80     | 7        | 6        |                 |
| AL-Murjaneah                 |           | ×                                     | *        | 30     | ,        |          |                 |
| AL-Mezlek                    |           | ×                                     |          |        |          |          | 7               |
| AL-Bondeah                   | ×         |                                       | 1        | 165    | 14       | 9        | -               |
| Kureachi / Bani Ased         |           | ×                                     |          | 100    | 1.       |          | 5               |
| AL-Eadleah                   | ×         |                                       | 1        | 60     | 7        | 6        |                 |
| Um- Mutaeah                  | ^         | ×                                     |          | 00     | ,        | <u> </u> | 3.5             |
| Udeah                        | ×         | ^                                     | 1        | 45     | 3        | 6        | 0.0             |
| UM-Tefreah                   | ^         | ×                                     | -        | 15     |          |          | 1               |
| Rwfasheah                    | ×         | ^                                     | 1        | 53     | 7        | 6        | •               |
| Sheatrah                     | ×         |                                       | 1        | 85     | 6        | 4        |                 |
| Shetheireah                  | ^         | ×                                     |          | 05     | - 0      | 7        | 3               |
| Reswool                      | ×         | ^                                     | 1        | 200    | 13       | 6        | 3               |
| Abo- derabi                  | ^         | ×                                     | 1        | 200    | 13       | 0        | 6               |
| Bureadeh                     | ×         | ^                                     | 1        | 120    | 9        | 6        | 0               |
| Mesfea                       | ×         |                                       | 1        | 50     | 3        | 3        |                 |
| UMESHAHEIF                   |           |                                       | 1        | 250    | 11       | 6        |                 |
| Kureachi / Kenaneh           | ×         |                                       | 1        | 250    | 11       | U        | 2.5             |
| Tektakeh                     |           | X                                     |          |        |          |          | 2.3             |
| Meshreah                     |           | X                                     |          |        |          |          | 5               |
| Abo-khutarat                 |           | ×                                     | 1        | 160    | 16       | 6        | , J             |
| Abo-khutarat<br>Auread       | ×         |                                       | <u> </u> | 125    | 11       | 6        |                 |
| Suleameah                    | ×         | \ \ \ \ \ \ \ \ \ \ \ \ \ \ \ \ \ \ \ | 1        | 145    | 11       | U        | 5               |
|                              |           | X                                     | 1        | 260    | 9        | 6        | <u> </u>        |
| Germely<br>Sader-Alheshereah | ×         |                                       | <u> </u> | 160    | 11       | 6        |                 |
|                              | ×         |                                       | 1        |        | 8        | 6        |                 |
| Keweiz                       | ×         |                                       | <u> </u> | 200    |          | 6        |                 |
| AL Vahageif                  | ×         |                                       | <u> </u> | 110    | 11       |          |                 |
| AL-Kahaseif                  | ×         |                                       | 1        | 60     | 4        | 6        | 3               |
| Furegat/Kaabi                |           | ×                                     | 1        | 7.5    |          |          | 3               |
| Abu-chelib                   | ×         |                                       | 1        | 75     | 7        | 6        |                 |
| Furegat/Kenhar               | X         |                                       | 1        | 65     | 3        | 6        |                 |
| Abu-Ageil                    | X         |                                       | 1        | 95     | 6        | 6        |                 |
| AL-Mahasena                  | ×         |                                       | 1        | 60     | 3        | 3        |                 |
| Al-Fetleh                    | ×         |                                       | 1        | 150    | 4        | 6        |                 |
| AL-sheganba                  | ×         |                                       | 1        | 330    | 9        | 6        |                 |
| AL-Emshan                    | ×         |                                       | 1        | 60     | 4        | 3        |                 |

| AL-Fertoos(1)        | ×  |    | 1  | 300   | 7   | 6   |     |
|----------------------|----|----|----|-------|-----|-----|-----|
| Butabeta             |    | ×  |    |       |     |     | 7   |
| Beet Naser allah     |    | ×  |    |       |     |     | 7   |
| Temeem               | ×  |    | 1  | 80    | 4   | 3   |     |
| Alshedah             | ×  |    | 1  | 50    | 2   | 6   |     |
| AL-Fertoos(2)        |    | ×  |    |       |     |     | 1   |
| AL-Ansar (1)         |    | ×  |    |       |     |     | 3   |
| AL-Ahrar - Kenageh   | ×  |    | 1  | 250   | 11  | 6   |     |
| Huleacheah - Gezrah  |    | ×  |    |       |     |     | 2.5 |
| AL-Ansar (2)         | ×  |    | 1  | 150   | 7   | 6   |     |
| Abu Mehleh           |    | ×  |    |       |     |     | 2   |
| AL-Adnanyia          | ×  |    | 1  | 110   | 10  | 6   |     |
| Gendaleh / Albu Zaid |    | ×  |    |       |     |     | 4   |
| Furegat / Abu Ali    | ×  |    | 1  | 85    | 7   | 6   |     |
| Audeh                | ×  |    | 1  | 60    | 6   | 6   |     |
| Saed Serut           | ×  |    | 1  | 100   | 14  | 6   |     |
| Um regleen           | ×  |    | 1  | 48    | 4   | 5   |     |
| Hajeah               | ×  |    | 1  | 50    | 6   | 6   |     |
| UmAL                 |    |    |    |       |     |     |     |
| Howesh&Refeah        |    | ×  |    |       |     |     | 2   |
| Muzerr               |    | ×  |    |       |     |     | 2   |
| Mehafeif             |    | ×  |    |       |     |     | 1   |
| Chari                | ×  |    | 1  | 65    | 7   | 6   |     |
| Nekhash / Bobukheet  | ×  |    | 1  | 70    | 4   | 3   |     |
| Suteah               | ×  |    | 1  | 150   | 7   | 5   |     |
| Gemsheh              | ×  |    | 1  | 150   | 11  | 6   |     |
| Murtathea            |    | ×  |    |       |     |     | 3   |
| Baweah               |    | ×  |    |       |     |     | 8.5 |
| Kefah - Jewheri      | ×  |    | 1  | 120   | 6   | 6   |     |
| AL-Entesar           | ×  |    | 1  | 170   | 3   | 3   |     |
| Huda                 |    | ×  |    |       |     |     | 3.5 |
| Kerameh              |    | ×  |    |       |     |     | 6   |
| Musalekh             |    | ×  |    |       |     |     | 15  |
| Total                | 48 | 33 | 48 | 6,266 | 348 | 269 |     |

Table (2-15) Materials Used for Schools Building &the Status of the schools now in Missan Marshland Villages.

| Name of village         | Main I | Material of Bu | ilding | SchooL Status Now |            |      |  |
|-------------------------|--------|----------------|--------|-------------------|------------|------|--|
|                         | Clay   | Bricks         | Reeds  | Good              | Acceptable | Poor |  |
| AL-Hewleat              |        | ×              |        |                   |            | ×    |  |
| AL-Murean               |        | ×              |        |                   | ×          |      |  |
| AL-Fehadyea             |        |                |        |                   |            |      |  |
| Aum-Haesheh             |        |                |        |                   |            |      |  |
| AL-Dewemeah             |        | ×              |        | ×                 |            |      |  |
| Ewan                    |        |                |        |                   |            |      |  |
| Beet Autea/ Alhuresheen |        | ×              |        |                   |            | ×    |  |
| AL-Mufseel              |        | ×              |        |                   | ×          |      |  |
| ALKshumes               |        | ×              |        |                   | ×          |      |  |
| AL-Shebega              |        |                |        |                   |            |      |  |
| Aum-Jumeah              |        |                |        |                   |            |      |  |
| AL-Selany               |        | ×              |        |                   |            | ~    |  |
| Meshechekhat            |        |                |        |                   |            | ×    |  |
|                         |        |                |        |                   | +          |      |  |
| AL-Theala               |        | ×              |        | X                 |            |      |  |
| AL-Murjaneah            |        | +              |        |                   |            |      |  |
| AL-Mezlek               |        |                |        |                   |            |      |  |
| AL-Bondeah              |        |                | ×      |                   |            | ×    |  |
| Kureachi / Bani Ased    |        |                |        |                   |            |      |  |
| AL-Eadleah              |        | ×              |        | ×                 |            |      |  |
| Um- Mutaeah             |        |                |        |                   |            |      |  |
| Udeah                   |        | ×              |        |                   |            | ×    |  |
| UM-Tefreah              |        |                |        |                   |            |      |  |
| Rwfasheah               |        | ×              |        |                   |            | ×    |  |
| Sheatrah                | ×      |                |        |                   |            | ×    |  |
| Shetheireah             |        |                |        |                   |            |      |  |
| Reswool                 |        | ×              |        |                   |            | ×    |  |
| Abo- derabi             |        |                |        |                   |            |      |  |
| Bureadeh                |        | ×              |        | ×                 |            |      |  |
| Mesfea                  | ×      |                |        |                   |            | ×    |  |
| UMESHAHEIF              |        | ×              |        |                   |            | ×    |  |
| Kureachi / Kenaneh      |        | <u> </u>       |        |                   |            | ^    |  |
| Tektakeh                |        |                |        |                   |            |      |  |
| Meshreah                |        |                |        |                   |            |      |  |
| Abo-khutarat            |        |                |        |                   | +          |      |  |
|                         |        | ×              |        | X                 | +          |      |  |
| Auread                  |        | ×              |        | X                 | +          |      |  |
| Suleameah               |        |                |        |                   | +          |      |  |
| Germely                 |        | ×              |        | ×                 |            |      |  |
| Sader-Alheshereah       |        | ×              | ,      |                   | ×          |      |  |
| Keweiz                  |        | ×              |        |                   |            |      |  |
| AL-Meheareh             |        | ×              |        |                   |            | ×    |  |
| AL-Kahaseif             |        | ×              |        |                   |            | ×    |  |
| Furegat/Kaabi           |        |                |        |                   |            |      |  |
| Abu-chelib              |        | ×              |        | ×                 |            |      |  |
| Furegat/Kenhar          |        | ×              |        |                   | ×          |      |  |
| Abu-Ageil               |        | ×              |        |                   | ×          |      |  |
| AL-Mahasena             |        | ×              |        |                   |            | ×    |  |
| Al-Fetleh               |        | ×              |        |                   |            | ×    |  |
| AL-sheganba             |        | ×              |        |                   | +          | ×    |  |
| AL-Emshan               |        |                |        |                   |            |      |  |
| AL-EHISHAH              |        | ×              |        |                   |            | ×    |  |

| Butabeta             |   |    |   |    |   |    |
|----------------------|---|----|---|----|---|----|
| Beet Naser allah     |   |    |   |    |   |    |
| Temeem               |   |    |   |    |   | ×  |
| Alshedah             |   | ×  |   |    |   | ×  |
| AL-Fertoos(2)        |   |    |   |    |   |    |
| AL-Ansar (1)         |   |    |   |    |   |    |
| AL-Ahrar - Kenageh   |   | ×  |   | ×  |   |    |
| Huleacheah - Gezrah  |   |    |   |    |   |    |
| AL-Ansar (2)         |   | ×  |   |    | × |    |
| Abu Mehleh           |   |    |   |    |   |    |
| AL-Adnanyia          |   | ×  |   | ×  |   |    |
| Gendaleh / Albu Zaid |   | ×  |   |    |   |    |
| Furegat / Abu Ali    |   | ×  |   |    |   | ×  |
| Audeh                |   | ×  |   | ×  |   |    |
| Saed Serut           |   | ×  |   |    | × |    |
| Um regleen           |   | ×  |   | ×  |   |    |
| Hajeah               |   | ×  |   | ×  |   |    |
| UmAL Howesh&Refeah   |   |    |   |    |   |    |
| Muzerr               |   |    |   |    |   |    |
| Mehafeif             |   |    |   |    |   |    |
| Chari                |   | ×  |   | ×  |   |    |
| Nekhash / Bobukheet  |   |    | × |    |   | ×  |
| Suteah               |   |    | × |    |   | ×  |
| Gemsheh              |   | ×  |   | ×  |   |    |
| Murtathea            |   |    |   |    |   |    |
| Baweah               |   |    |   |    |   |    |
| Kefah - Jewheri      |   | ×  |   | ×  |   |    |
| AL-Entesar           | × |    |   |    |   | ×  |
| Huda                 |   |    |   |    |   |    |
| Kerameh              |   |    |   |    |   |    |
| Musalekh             |   |    |   |    |   |    |
| Total                | 3 | 43 | 3 | 16 | 8 | 23 |

Table (2-16) Drawbacks of Primary Schools in Missan Govenorate.

|                 |      |              |              | Insufficient | Insufficient | Problems  |                 |
|-----------------|------|--------------|--------------|--------------|--------------|-----------|-----------------|
| Name of village | Very | Insufficient | Insufficient | Adminstrativ | no. of       | with      |                 |
|                 | far  | space        | Furniture    | e Staff      | Teachers     | Buildings | Others          |
| AL-Hewleat      |      |              |              |              |              | ×         |                 |
| AL-Murean       |      |              | ×            |              |              |           |                 |
| AL-Fehadyea     | ×    |              | ×            |              |              | ×         |                 |
| Aum-Haesheh     | ×    |              |              |              |              |           |                 |
| AL-Dewemeah     |      |              |              |              |              |           |                 |
| Ewan            | ×    |              | ×            |              | ×            |           | Lack of Service |
| Beet Autea/     |      |              |              |              |              |           |                 |
| Alhuresheen     |      |              |              | ×            | ×            | ×         | Lack of Service |
| AL-Mufseel      |      | ×            | ×            |              | ×            | ×         | Lack of Service |
| ALKshumes       |      | ×            | ×            |              | ×            | ×         | Lack of Service |
| AL-Shebega      | ×    | ×            | ×            |              | ×            | ×         |                 |
| Aum-Jumeah      | ×    | ×            | ×            |              | ×            |           |                 |
| AL-Selany       |      |              | ×            |              | ×            | ×         |                 |
| Meshechekhat    | ×    |              | ×            |              | ×            |           |                 |
| AL-Theala       |      |              | ×            |              |              |           |                 |
| AL-Murjaneah    |      | ×            | ×            |              | ×            | ×         | Lack of Service |
| AL-Mezlek       | ×    | ×            | ×            |              | ×            | ×         |                 |
| AL-Bondeah      |      |              | ×            |              |              | ×         |                 |
| Kureachi / Bani |      |              |              |              |              |           |                 |
| Ased            | ×    |              | ×            |              |              | ×         |                 |
| AL-Eadleah      | ×    |              | ×            |              |              |           |                 |
| Um- Mutaeah     | ×    |              | ×            |              |              |           |                 |
| Udeah           |      |              | ×            |              | ×            | ×         | Lack of Service |
|                 |      |              |              |              |              |           | Lack of         |
| UM-Tefreah      | ×    |              | ×            |              |              |           | Service         |
| Rwfasheah       |      |              | ×            |              |              | ×         |                 |
| Sheatrah        |      | ×            | ×            |              | ×            | ×         | Old Building    |
| Shetheireah     | ×    |              | ×            |              |              |           |                 |
| Reswool         |      | ×            | ×            |              | ×            | ×         |                 |
| Abo- derabi     | ×    | ×            | ×            |              | ×            | ×         |                 |
| Bureadeh        |      |              | ×            |              | ×            |           |                 |
| Mesfea          |      | ×            | ×            | ×            | ×            | ×         | Bad School      |
| UMESHAHEIF      |      | ×            | ×            |              | ×            | ×         | Bad School      |
| Kureachi /      |      |              |              |              |              |           |                 |
| Kenaneh         | ×    |              | ×            |              |              | ×         |                 |
| Tektakeh        |      |              |              |              |              |           |                 |
| Meshreah        | ×    | ×            |              |              | ×            |           | Lack of Service |
| Abo-khutarat    |      | ×            |              |              |              |           | Lack of Service |
| Auread          |      |              |              |              |              |           |                 |
| Suleameah       | ×    | ×            |              |              | ×            |           | Lack of Service |
| Germely         |      | ×            |              |              | ×            | ×         | Lack of Service |
| Sader-          |      |              |              |              |              |           |                 |
| Alheshereah     |      |              | ×            |              | ×            | ×         |                 |
| Keweiz          |      |              | ×            | ×            | ×            | ×         |                 |
| AL-Meheareh     |      | ×            | ×            |              |              | ×         |                 |
| AL-Kahaseif     |      |              |              |              | ×            | ×         | Lack of Service |
| Furegat/Kaabi   | ×    |              |              |              |              |           |                 |
| Abu-chelib      |      |              |              |              | ×            |           |                 |
| Furegat/Kenhar  |      |              | ×            | ×            | ×            |           |                 |
| Abu-Ageil       |      |              |              |              | ×            | ×         |                 |
| AL-Mahasena     |      | ×            |              | ×            | ×            | ×         |                 |
| Al-Fetleh       |      |              |              |              | ×            | ×         | Lack of Service |

| AL-sheganba       |    | ×  | ×  | × | ×  | ×  | Lack of Service |
|-------------------|----|----|----|---|----|----|-----------------|
| AL-Emshan         |    | ×  | ×  |   |    | ×  | Lack of Service |
| AL-Fertoos(1)     |    | ×  | ×  |   | ×  | ×  | Lack of Service |
| Butabeta          | ×  |    |    |   |    |    |                 |
| Beet Naser allah  | ×  |    |    |   |    |    |                 |
| Temeem            |    |    | ×  |   | ×  | ×  | Lack of Service |
| Alshedah          |    |    | ×  |   | ×  | ×  | Lack of Service |
| AL-Fertoos(2)     |    |    |    |   |    |    |                 |
| AL-Ansar (1)      | ×  |    |    |   |    |    |                 |
| AL-Ahrar -        |    |    |    |   |    |    |                 |
| Kenageh           | ×  | ×  |    |   | ×  |    |                 |
| Huleacheah -      |    |    |    |   |    |    |                 |
| Gezrah            | ×  |    | ×  |   | ×  | ×  |                 |
| AL-Ansar (2)      |    |    |    |   | ×  |    |                 |
| Abu Mehleh        | ×  | ×  |    |   |    |    |                 |
| AL-Adnanyia       |    |    |    |   |    |    |                 |
| Gendaleh / Albu   |    |    |    |   |    |    |                 |
| Zaid              | ×  |    |    |   |    |    |                 |
| Furegat / Abu Ali |    |    | 1  |   |    | ×  |                 |
| Audeh             |    |    |    |   |    |    | Lack of Service |
| Saed Serut        |    |    | ×  |   |    | ×  |                 |
| Um regleen        |    |    | 1  |   |    |    | Lack of Service |
| Hajeah            |    |    | ×  |   |    |    |                 |
| Um-al Howesh      |    |    |    |   |    |    |                 |
| &Refeah           | ×  |    | ×  |   | ×  | ×  |                 |
| Muzerr            | ×  |    | ×  |   | ×  |    |                 |
| Mehafeif          |    | ×  | ×  |   | ×  | ×  |                 |
| Chari             |    |    | 1  |   |    |    |                 |
| Nekhash /         |    |    |    |   |    |    |                 |
| Bobukheet         |    |    | ×  | × | ×  | ×  |                 |
| Suteah            |    | ×  | ×  |   | ×  | ×  | Lack of Service |
| Gemsheh           |    |    |    |   |    |    |                 |
| Murtathea         | ×  | ×  |    |   |    |    |                 |
| Baweah            |    |    |    |   |    |    |                 |
| Kefah - Jewheri   |    |    |    |   | ×  |    |                 |
| AL-Entesar        |    | ×  | ×  |   | ×  | ×  |                 |
| Huda              | ×  | ×  | ×  | × | ×  | ×  |                 |
| Kerameh           | ×  |    |    |   |    |    |                 |
| Musalekh          | ×  |    |    |   |    |    |                 |
| Total             | 30 | 27 | 46 | 8 | 43 | 41 |                 |

 $\begin{tabular}{ll} \textbf{Table (2-17) Electricity Sources in Missan Govenorate Marshland \& its Frequency of Availability.} \end{tabular}$ 

| Name of village            | National grid                         | Private<br>Generator | No Electricity  | Ferquency Hours<br>Per Day |
|----------------------------|---------------------------------------|----------------------|-----------------|----------------------------|
| AL-Hewleat                 | ×                                     | ×                    | 140 Electricity | 3                          |
| AL-Murean                  | ×                                     | ×                    |                 | 3                          |
| AL-Fehadyea                | ×                                     | ×                    |                 | 2                          |
| Aum-Haesheh                | ^                                     | ×                    | ×               | 4                          |
| AL-Dewemeah                | ×                                     | ×                    | ^               | 2                          |
| Ewan                       | ×                                     | ×                    |                 | 4                          |
| Beet Autea/ Alhuresheen    | ^                                     | ×                    | ×               | 7                          |
| AL-Mufseel                 | ×                                     | ×                    | ^               | 4                          |
| ALKshumes                  | ×                                     | ×                    |                 | 6                          |
| AL-Shebega                 | ×                                     | ×                    |                 | 5                          |
| Aum-Jumeah                 | ^                                     | ^                    |                 | S                          |
| AL-Selany                  | · · · · · · · · · · · · · · · · · · · |                      | ×               | 4                          |
| Meshechekhat               | X                                     | ×                    |                 | 4                          |
| AL-Theala                  | ×                                     | ×                    |                 | 4                          |
| AL-I neala<br>AL-Murjaneah | ×                                     | X                    |                 | 4                          |
| AL-Murjanean<br>AL-Mezlek  | ×                                     | ×                    |                 | 4                          |
| AL-Meziek<br>AL-Bondeah    |                                       |                      | ×               | 2                          |
|                            | ×                                     |                      |                 | 2                          |
| Kureachi / Bani Ased       |                                       |                      | ×               | 2                          |
| AL-Eadleah                 | ×                                     | ×                    |                 | 3                          |
| Um- Mutaeah                | X                                     | ×                    |                 | 2                          |
| Udeah                      | X                                     | ×                    |                 | 3                          |
| UM-Tefreah                 | X                                     | ×                    |                 | 2                          |
| Rwfasheah                  | X                                     | ×                    |                 | 3                          |
| Sheatrah                   | ×                                     |                      |                 | 2                          |
| Shetheireah                | X                                     | ×                    |                 | 2                          |
| Reswool                    | ×                                     | ×                    |                 | 2                          |
| Abo- derabi                | ×                                     | ×                    |                 | 4                          |
| Bureadeh                   | ×                                     | ×                    |                 | 2                          |
| Mesfea                     | ×                                     | ×                    |                 | 1.5                        |
| UMeshaheif                 | ×                                     | ×                    |                 | 3                          |
| Kureachi / Kenaneh         |                                       |                      | X               |                            |
| Tektakeh                   | ×                                     | ×                    |                 | 2                          |
| Meshreah                   | ×                                     | ×                    |                 | 1                          |
| Abo-khutarat               | ×                                     | ×                    |                 | 1                          |
| Auread                     | ×                                     | ×                    |                 | 2                          |
| Suleameah                  | ×                                     | ×                    |                 | 2                          |
| Germely                    | ×                                     | ×                    |                 | 1                          |
| Sader-Alheshereah          | ×                                     | ×                    |                 | 5                          |
| Keweiz                     | ×                                     |                      |                 | 5                          |
| AL-Meheareh                | ×                                     |                      |                 | 3                          |
| AL-Kahaseif                | ×                                     |                      |                 | 2                          |
| Furegat/Kaabi              | ×                                     |                      |                 | 2                          |
| Abu-chelib                 | ×                                     |                      |                 | 2                          |
| Furegat/Kenhar             | ×                                     |                      |                 | 4                          |
| Abu-Ageil                  | ×                                     | ×                    |                 | 4                          |
| AL-Mahasena                | ×                                     |                      |                 | 4                          |
| Al-Fetleh                  | ×                                     |                      |                 | 5                          |
| AL-sheganba                | ×                                     | ×                    |                 | 4                          |
| AL-Emshan                  | ×                                     | ×                    |                 | 10                         |
| AL-Fertoos(1)              | ×                                     | ×                    |                 | 3                          |

| Butabeta             | ×  | ×  |   | 9  |
|----------------------|----|----|---|----|
| Beet Naser allah     | ×  | ×  |   | 5  |
| Temeem               | ×  | ×  |   | 4  |
| Alshedah             | ×  | ×  |   | 6  |
| AL-Fertoos(2)        | ×  | ×  |   | 2  |
| AL-Ansar (1)         | ×  | ×  |   | 5  |
| AL-Ahrar - Kenageh   | ×  | ×  |   | 5  |
| Huleacheah - Gezrah  | ×  | ×  |   | 3  |
| AL-Ansar (2)         | ×  | ×  |   | 2  |
| Abu Mehleh           | ×  | ×  |   | 4  |
| AL-Adnanyia          | ×  | ×  |   | 2  |
| Gendaleh / Albu Zaid |    |    | × |    |
| Furegat / Abu Ali    | ×  | ×  |   | 2  |
| Audeh                | ×  | ×  |   | 3  |
| Saed Serut           | ×  | ×  |   | 3  |
| Um regleen           | ×  | ×  |   | 3  |
| Hajeah               | ×  | ×  |   | 3  |
| UmAL Howesh&Refeah   | ×  | ×  |   | 3  |
| Muzerr               | ×  | ×  |   | 3  |
| Mehafeif             | ×  | ×  |   | 5  |
| Chari                | ×  | ×  |   | 3  |
| Nekhash / Bobukheet  | ×  | ×  |   | 13 |
| Suteah               | ×  | ×  |   | 5  |
| Gemsheh              | ×  | ×  |   | 12 |
| Murtathea            | ×  | ×  |   | 12 |
| Baweah               | ×  |    |   | 15 |
| Kefah - Jewheri      | ×  |    |   | 11 |
| AL-Entesar           | ×  |    |   | 15 |
| Huda                 | ×  |    |   | 15 |
| Kerameh              | ×  |    |   | 15 |
| Musalekh             |    |    | × |    |
| Total                | 73 | 60 | 8 |    |

Table (2-18) Availability of Health Centers in Villages and Distance to the nearest Health Center (KM) in Missan governorate.

| Name of village         |     |    | Distance to the nearest Health | How people access health centers |      |                  |
|-------------------------|-----|----|--------------------------------|----------------------------------|------|------------------|
| r turno or printingo    | Yes | No | Center (KM).                   | Walking                          | Cars | Boat (mashahoof) |
| AL-Hewleat              |     | ×  | 6                              |                                  | ×    |                  |
| AL-Murean               |     | ×  | 15                             |                                  | ×    |                  |
| AL-Fehadyea             |     | ×  | 8                              | ×                                | ×    |                  |
| Aum-Haesheh             |     | ×  | 10                             |                                  | ×    |                  |
| AL-Dewemeah             |     | ×  | 5                              |                                  | ×    |                  |
| Ewan                    |     | ×  | 5                              |                                  | ×    |                  |
| Beet Autea/ Alhuresheen |     | ×  | 15                             |                                  | ×    |                  |
| AL-Mufseel              |     | ×  | 3                              |                                  | ×    |                  |
| ALKshumes               | ×   |    |                                |                                  |      |                  |
| AL-Shebega              |     | ×  | 2                              | ×                                | ×    |                  |
| Aum-Jumeah              |     | ×  | 13                             | ×                                | ×    |                  |
| AL-Selany               |     | ×  | 2                              | ×                                | ×    |                  |
| Meshechekhat            |     | ×  | 3                              | ×                                | ×    |                  |
| AL-Theala               |     | ×  | 4                              | ×                                | ×    |                  |
| AL-Murjaneah            |     | ×  | 1                              | ×                                | ×    |                  |
| AL-Mezlek               |     | ×  | 7                              | ×                                |      |                  |
| AL-Bondeah              |     | ×  | 5                              |                                  | ×    |                  |
| Kureachi / Bani Ased    |     | ×  | 10                             |                                  | ×    |                  |
| AL-Eadleah              |     | ×  | 5                              | ×                                | ×    |                  |
| Um- Mutaeah             |     | ×  | 3.5                            | ×                                |      | ×                |
| Udeah                   |     | ×  | 1                              | ×                                |      |                  |
| UM-Tefreah              |     | ×  | 15                             |                                  | ×    |                  |
| Rwfasheah               |     | ×  | 4                              | ×                                |      |                  |
| Sheatrah                |     | ×  | 15                             |                                  | ×    |                  |
| Shetheireah             |     | ×  | 8                              |                                  | ×    |                  |
| Reswool                 |     | ×  | 6                              |                                  | ×    |                  |
| Abo- derabi             |     | ×  | 1                              |                                  | ×    |                  |
| Bureadeh                |     | ×  | 12                             |                                  | ×    |                  |
| Mesfea                  |     | ×  | 15                             |                                  | ×    |                  |
| UMESHAHEIF              | ×   |    |                                | ×                                |      |                  |
| Kureachi / Kenaneh      |     | ×  | 6                              |                                  | ×    | ×                |
| Tektakeh                |     | ×  | 20                             |                                  | ×    |                  |
| Meshreah                |     | ×  | 10                             |                                  | ×    |                  |
| Abo-khutarat            |     | ×  | 16                             |                                  | ×    |                  |
| Auread                  |     | ×  | 10                             |                                  | ×    |                  |
| Suleameah               |     | ×  | 10                             |                                  | ×    |                  |
| Germely                 |     | ×  | 5                              |                                  | ×    |                  |
| Sader-Alheshereah       |     | ×  | 6                              |                                  | ×    |                  |
| Keweiz                  |     | ×  | 9                              |                                  | ×    |                  |
| AL-Meheareh             |     | ×  | 10                             |                                  | ×    |                  |
| AL-Kahaseif             |     | ×  | 3                              |                                  | ×    |                  |
| Furegat/Kaabi           |     | ×  | 5                              |                                  | ×    |                  |
| Abu-chelib              |     | ×  | 1.5                            | ×                                |      |                  |
| Furegat/Kenhar          |     | ×  | 8                              |                                  | ×    |                  |
| Abu-Ageil               | ×   |    |                                |                                  |      |                  |
| AL-Mahasena             |     | ×  | 4.5                            | ×                                | ×    |                  |
| Al-Fetleh               |     | ×  | 2                              |                                  | ×    |                  |
| AL-sheganba             |     | ×  | 4                              | ×                                | ×    |                  |

| AL-Emshan            |   | ×  | 2   | × | × |   |
|----------------------|---|----|-----|---|---|---|
| AL-Fertoos(1)        |   | ×  | 15  |   | × |   |
| Butabeta             |   | ×  | 7   |   | × |   |
| Beet Naser allah     |   | ×  | 7   |   | × |   |
| Temeem               | × |    | 6   |   | × |   |
| Alshedah             |   | ×  | 7   |   | × |   |
| AL-Fertoos(2)        |   | ×  | 1   | × |   |   |
| AL-Ansar (1)         |   | ×  | 4   |   | × |   |
| AL-Ahrar - Kenageh   |   | ×  | 6   |   | × |   |
| Huleacheah - Gezrah  |   | ×  | 4.5 |   | × | × |
| AL-Ansar (2)         |   | ×  | 3   |   | × |   |
| Abu Mehleh           |   | ×  | 2   | × | × |   |
| AL-Adnanyia          |   | ×  | 2   | × | × |   |
| Gendaleh / Albu Zaid |   | ×  | 5   |   | × | × |
| Furegat / Abu Ali    |   | ×  | 5   |   | × |   |
| Audeh                |   | ×  | 6   | × | × |   |
| Saed Serut           | × |    |     | × |   |   |
| Um regleen           |   | ×  | 5   | × | × |   |
| Hajeah               |   | ×  | 6   | × | × |   |
| UmAL Howesh&Refeah   |   | ×  | 2   | × |   |   |
| Muzerr               |   | ×  | 4   | × |   |   |
| Mehafeif             |   | ×  | 2   | × | × |   |
| Chari                |   | ×  | 3   | × | × |   |
| Nekhash / Bobukheet  |   | ×  | 7   |   | × |   |
| Suteah               |   | ×  | 2   | × | × |   |
| Gemsheh              |   | ×  | 7   |   | × |   |
| Murtathea            |   | ×  | 3   |   | × |   |
| Baweah               |   | ×  | 8.5 |   | × |   |
| Kefah - Jewheri      |   | ×  | 17  |   | × |   |
| AL-Entesar           |   | ×  | 12  |   | × |   |
| Huda                 |   | ×  | 4.5 |   | × |   |
| Kerameh              |   | ×  | 6   |   | × |   |
| Musalekh             |   | ×  | 15  |   | × |   |
| Total                | 5 | 76 |     |   |   |   |

 $Table\ (2\textbf{-}19)\ Health\ Centers\ Status\ (Curing\ \&\ Medical\ Staff)\ in\ Missan\ governorate.$ 

| N                       |            | Cure         | Medical Staff |              |  |
|-------------------------|------------|--------------|---------------|--------------|--|
| Name of village         | sufficient | Insufficient | sufficient    | Insufficient |  |
| AL-Hewleat              |            | ×            |               | ×            |  |
| AL-Murean               |            | ×            |               | ×            |  |
| AL-Fehadyea             |            | ×            |               | ×            |  |
| Aum-Haesheh             | ×          |              |               | ×            |  |
| AL-Dewemeah             |            | ×            |               | ×            |  |
| Ewan                    |            | ×            |               | ×            |  |
| Beet Autea/ Alhuresheen |            | ×            |               | ×            |  |
| AL-Mufseel              |            | ×            |               | ×            |  |
| ALKshumes               |            | ×            |               | ×            |  |
| AL-Shebega              |            | ×            |               | ×            |  |
| Aum-Jumeah              |            | ×            |               | ×            |  |
| AL-Selany               |            | ×            |               | ×            |  |
| Meshechekhat            |            | ×            |               | ×            |  |
| AL-Theala               |            | ×            |               | ×            |  |
| AL-Murjaneah            |            | ×            |               | ×            |  |
| AL-Mezlek               |            | ×            |               | ^<br>X       |  |
| AL-Meziek<br>AL-Bondeah |            | ×            |               | ×            |  |
| Kureachi / Bani Ased    |            | ×            |               | ^<br>X       |  |
| AL-Eadleah              |            |              |               |              |  |
| Um- Mutaeah             |            | X            |               | X            |  |
| Udeah                   |            | X            |               | X            |  |
| UM-Tefreah              |            | X            |               | ×            |  |
|                         |            | X            |               | ×            |  |
| Rwfasheah               |            | X            |               | ×            |  |
| Sheatrah                |            | X            |               | ×            |  |
| Shetheireah             |            | ×            |               | ×            |  |
| Reswool                 |            | ×            |               | ×            |  |
| Abo- derabi             |            | ×            |               | ×            |  |
| Bureadeh                |            | ×            |               | ×            |  |
| Mesfea                  |            | ×            |               | ×            |  |
| UM Meshaheif            |            | ×            |               | ×            |  |
| Kureachi / Kenaneh      |            | X            |               | ×            |  |
| Tektakeh                |            | X            |               | ×            |  |
| Meshreah                |            | ×            |               | ×            |  |
| Abo-khutarat            |            | ×            |               | ×            |  |
| Auread                  |            | ×            |               | ×            |  |
| Suleameah               |            | ×            |               | ×            |  |
| Germely                 |            | ×            |               | ×            |  |
| Sader-Alheshereah       | ×          |              | ×             |              |  |
| Keweiz                  | ×          |              | ×             |              |  |
| AL-Meheareh             | ×          |              | ×             |              |  |
| AL-Kahaseif             | ×          |              |               | ×            |  |
| Furegat/Kaabi           | ×          |              |               | ×            |  |
| Abu-chelib              | ×          |              |               | ×            |  |
| Furegat/Kenhar          |            | ×            |               | ×            |  |
| Abu-Ageil               |            | ×            |               | ×            |  |
| AL-Mahasena             |            | ×            |               | ×            |  |
| Al-Fetleh               |            | ×            |               | ×            |  |
| AL-sheganba             |            | ×            |               | ×            |  |
| AL-Emshan               |            | ×            |               | ×            |  |
| AL-Fertoos(1)           |            | ×            |               | ×            |  |
| Butabeta                |            | ×            |               | ×            |  |

| Beet Naser allah     |   | ×  |    | ×  |
|----------------------|---|----|----|----|
| Temeem               |   | ×  |    | ×  |
| Alshedah             |   | ×  |    | ×  |
| AL-Fertoos(2)        |   | ×  |    | ×  |
| AL-Ansar (1)         |   | ×  | ×  |    |
| AL-Ahrar - Kenageh   | × |    | ×  |    |
| Huleacheah - Gezrah  | × |    | ×  |    |
| AL-Ansar (2)         |   | ×  | ×  |    |
| Abu Mehleh           |   | ×  | ×  |    |
| AL-Adnanyia          |   | ×  | ×  |    |
| Gendaleh / Albu Zaid |   | ×  | ×  |    |
| Furegat / Abu Ali    |   | ×  | ×  |    |
| Audeh                |   | ×  |    | ×  |
| Saed Serut           |   | ×  |    | ×  |
| Um regleen           |   | ×  |    | ×  |
| Hajeah               |   | ×  |    | ×  |
| UmAL Howesh&Refeah   |   | ×  |    | ×  |
| Muzerr               |   | ×  |    | ×  |
| Mehafeif             |   | ×  |    | ×  |
| Chari                |   | ×  |    | ×  |
| Nekhash / Bobukheet  |   | ×  |    | ×  |
| Suteah               |   | ×  |    | ×  |
| Gemsheh              |   | ×  |    | ×  |
| Murtathea            |   | ×  |    | ×  |
| Baweah               |   | ×  |    | ×  |
| Kefah - Jewheri      |   | ×  |    | ×  |
| AL-Entesar           |   | ×  |    | ×  |
| Huda                 |   | ×  |    | ×  |
| Kerameh              |   | ×  |    | ×  |
| Musalekh             |   | ×  |    | ×  |
| Total                | 9 | 72 | 11 | 70 |

Table (2-20) Health Center (Building Material & Conditon) in Missan governorate -2007 (survey)

| Name of village         |                 | Status |            |              |  |  |  |
|-------------------------|-----------------|--------|------------|--------------|--|--|--|
| Name of vinage          | Material/Bricks | Good   | Acceptable | Unacceptable |  |  |  |
| AL-Hewleat              | ×               | ×      |            |              |  |  |  |
| AL-Murean               | ×               |        | ×          |              |  |  |  |
| AL-Fehadyea             | ×               | ×      |            |              |  |  |  |
| Aum-Haesheh             | ×               |        |            | X            |  |  |  |
| AL-Dewemeah             | ×               | ×      |            |              |  |  |  |
| Ewan                    | X               | ×      |            |              |  |  |  |
| Beet Autea/ Alhuresheen | X               | ×      |            |              |  |  |  |
| AL-Mufseel              | X               | ×      |            |              |  |  |  |
| ALKshumes               | ×               | ×      |            |              |  |  |  |
| AL-Shebega              | X               | ×      |            |              |  |  |  |
| Aum-Jumeah              | X               | ×      |            |              |  |  |  |
| AL-Selany               | X               | ×      |            |              |  |  |  |
| Meshechekhat            | X               | ×      |            |              |  |  |  |
| AL-Theala               | X               | ×      |            |              |  |  |  |
| AL-Murjaneah            | X               | ×      |            |              |  |  |  |
| AL-Mezlek               | X               | ×      |            |              |  |  |  |
| AL-Bondeah              | X               | ×      |            |              |  |  |  |
| Kureachi / Bani Ased    | X               | ×      |            |              |  |  |  |
| AL-Eadleah              | X               |        | ×          |              |  |  |  |
| Um- Mutaeah             | X               |        | ×          |              |  |  |  |
| Udeah                   | X               |        | ×          |              |  |  |  |
| UM-Tefreah              | X               | ×      |            |              |  |  |  |
| Rwfasheah               | X               | ×      |            |              |  |  |  |
| Sheatrah                | X               | ×      |            |              |  |  |  |
| Shetheireah             | ×               | ×      |            |              |  |  |  |
| Reswool                 | ×               | ×      |            |              |  |  |  |
| Abo- derabi             | ×               | ×      |            |              |  |  |  |
| Bureadeh                | ×               | ×      |            |              |  |  |  |
| Mesfea                  | ×               | ×      |            |              |  |  |  |
| Umeshaheif              | ×               |        | ×          |              |  |  |  |
| Kureachi / Kenaneh      | ×               | ×      |            |              |  |  |  |
| Tektakeh                | ×               | ×      |            |              |  |  |  |
| Meshreah                | X               | X      |            |              |  |  |  |
| Abo-khutarat            | X               | X      |            |              |  |  |  |
| Auread                  | X               | X      |            |              |  |  |  |
| Suleameah               | X               | ×      |            |              |  |  |  |
| Germely                 | X               | X      |            |              |  |  |  |
| Sader-Alheshereah       | X               | X      |            |              |  |  |  |
| Keweiz                  | X               | X      |            |              |  |  |  |
| AL-Meheareh             | X               | ×      |            |              |  |  |  |
| AL-Kahaseif             | X               | ×      |            |              |  |  |  |
| Furegat/Kaabi           | X               |        | ×          |              |  |  |  |
| Abu-chelib              | X               | ×      |            |              |  |  |  |
| Furegat/Kenhar          | X               |        | ×          |              |  |  |  |
| Abu-Ageil               | ×               | ×      |            |              |  |  |  |
| AL E-d-1                | ×               |        | ×          |              |  |  |  |
| Al-Fetleh               | ×               |        | ×          |              |  |  |  |
| AL Esselves             | ×               |        | ×          |              |  |  |  |
| AL-Emshan               | ×               | X      |            |              |  |  |  |

|                      |    | 1  | 1  |    |
|----------------------|----|----|----|----|
| AL-Fertoos(1)        | ×  | ×  |    |    |
| Butabeta             | ×  |    |    | ×  |
| Beet Naser allah     | ×  |    | ×  |    |
| Temeem               | ×  | ×  |    |    |
| Alshedah             | ×  | ×  |    |    |
| AL-Fertoos(2)        | ×  |    | ×  |    |
| AL-Ansar (1)         | ×  |    |    | ×  |
| AL-Ahrar - Kenageh   | ×  | ×  |    |    |
| Huleacheah - Gezrah  | ×  | ×  |    |    |
| AL-Ansar (2)         | ×  |    |    | ×  |
| Abu Mehleh           | ×  |    |    | ×  |
| AL-Adnanyia          | ×  |    |    | ×  |
| Gendaleh / Albu Zaid | ×  |    |    | ×  |
| Furegat / Abu Ali    | ×  |    |    | ×  |
| Audeh                | ×  |    |    | ×  |
| Saed Serut           | ×  | ×  |    |    |
| Um regleen           | ×  |    |    | ×  |
| Hajeah               | ×  | ×  |    |    |
| UmAL Howesh&Refeah   | ×  | ×  |    |    |
| Muzerr               | ×  | ×  |    |    |
| Mehafeif             | ×  |    |    | ×  |
| Chari                | ×  |    |    | ×  |
| Nekhash / Bobukheet  | ×  |    |    | ×  |
| Suteah               | ×  |    |    | ×  |
| Gemsheh              | ×  |    |    | ×  |
| Murtathea            | ×  |    |    | ×  |
| Baweah               | ×  |    |    | ×  |
| Kefah - Jewheri      | ×  |    |    | ×  |
| AL-Entesar           | ×  |    |    | ×  |
| Huda                 | ×  |    |    | ×  |
| Kerameh              | ×  |    |    | ×  |
| Musalekh             | ×  |    |    | ×  |
| Total                | 81 | 47 | 12 | 22 |

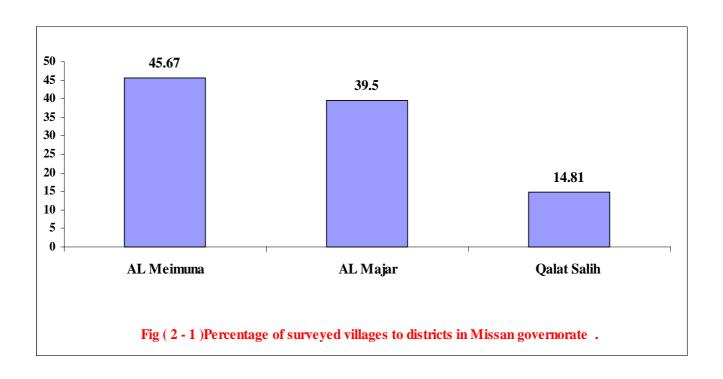
Table (2-21) Main Problems with the Health Centers in Missan Govenorate Marshlands.

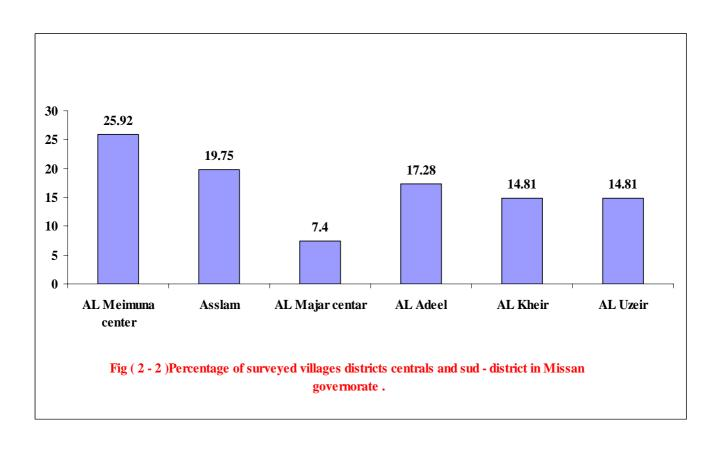
|                              |        | Not    | Unavailable |              |             |          |         |
|------------------------------|--------|--------|-------------|--------------|-------------|----------|---------|
| Name of village              | Far    | always | of medical  | Insufficient | Lack of     | Center   |         |
|                              | Center | Open   | staff       | Medicaton    | Specialists | building | Others  |
| AL-Hewleat                   | ×      | ×      |             | ×            | ×           |          |         |
| AL-Murean                    | ×      | ×      | ×           | ×            | ×           |          |         |
| AL-Fehadyea                  | ×      |        |             | ×            | ×           |          |         |
| Aum-Haesheh                  | ×      | ×      | ×           | ×            | ×           | ×        |         |
| AL-Dewemeah                  | ×      |        |             | ×            | ×           |          |         |
| Ewan                         | ×      | ×      |             | ×            | ×           |          |         |
| Beet Autea/                  |        |        |             |              |             |          |         |
| Alhuresheen                  | ×      |        |             | ×            | ×           |          | Crowded |
| AL-Mufseel                   | ×      | ×      |             | ×            | ×           |          |         |
| ALKshumes                    |        | ×      |             | ×            | ×           |          |         |
| AL-Shebega                   |        | ×      |             | ×            | ×           |          |         |
| Aum-Jumeah                   | ×      | ×      |             | ×            | ×           |          |         |
| AL-Selany                    | ×      | ×      |             | ×            | ×           |          |         |
| Meshechekhat                 | ×      | ×      |             | ×            | ×           |          |         |
|                              |        |        |             |              |             |          | Lack of |
| AL-Theala                    | ×      | ×      |             | ×            | ×           |          | Service |
|                              |        |        |             |              |             |          | Lack of |
| AL-Murjaneah                 |        | ×      |             | ×            | ×           |          | Service |
| AL-Mezlek                    |        | ×      |             | ×            | ×           |          |         |
| AL-Bondeah                   | ×      |        |             | ×            | ×           |          |         |
| Kureachi / Bani Ased         | ×      |        |             | ×            | ×           |          |         |
| AL-Eadleah                   | ×      |        |             | ×            | ×           |          |         |
| Um- Mutaeah                  | ×      |        |             | ×            | ×           |          |         |
| Udeah                        |        |        |             | ×            | ×           |          |         |
| UM-Tefreah                   | ×      |        |             | ×            | ×           |          |         |
| Rwfasheah                    | ×      |        |             | ×            | ×           |          |         |
| Sheatrah                     | ×      |        |             | ×            | ×           |          |         |
| Shetheireah                  | ×      |        |             | ×            | ×           |          |         |
| Reswool                      | ×      |        |             | ×            | ×           |          |         |
| Abo- derabi                  | ×      |        |             | ×            | ×           |          |         |
| Bureadeh                     | ×      |        |             | ×            | ×           |          |         |
| Mesfea                       | ×      |        |             | ×            | ×           |          |         |
| UMESHAHEIF                   |        |        |             | ×            | ×           |          |         |
| Kureachi / Kenaneh           | ×      |        |             | ×            | ×           |          |         |
| Tektakeh                     | ×      |        |             | ×            | ×           |          |         |
| Meshreah                     | ×      |        |             | ×            | ×           |          | +       |
| Abo-khutarat                 | ×      |        |             | ×            | ×           |          |         |
| Auread<br>Suleameah          | ×      |        |             | ×            | ×           |          |         |
|                              | ×      |        |             | ×            | ×           |          | +       |
| Germely<br>Sader-Alheshereah | ×      |        |             | ×            | X           |          | +       |
| Keweiz                       | ×      |        |             | ×            | ×           |          |         |
| AL-Meheareh                  | ×      |        |             | ×            | ×           |          |         |
| AL-Menearen AL-Kahaseif      | ×      |        |             | X            | ×           |          | +       |
| Furegat/Kaabi                | × ×    |        | ×           |              | ×           |          | +       |
| Abu-chelib                   |        |        | ×           |              | ×           |          |         |
| Furegat/Kenhar               | ×      | ×      |             | ×            | ×           |          |         |
| Abu-Ageil                    |        | ×      | ×           | ×            | ×           |          |         |
| AL-Mahasena                  | ×      | ×      | ×           | ×            | ×           |          |         |
| Al-Fetleh                    | ×      | ×      | ×           | ×            | ×           |          |         |

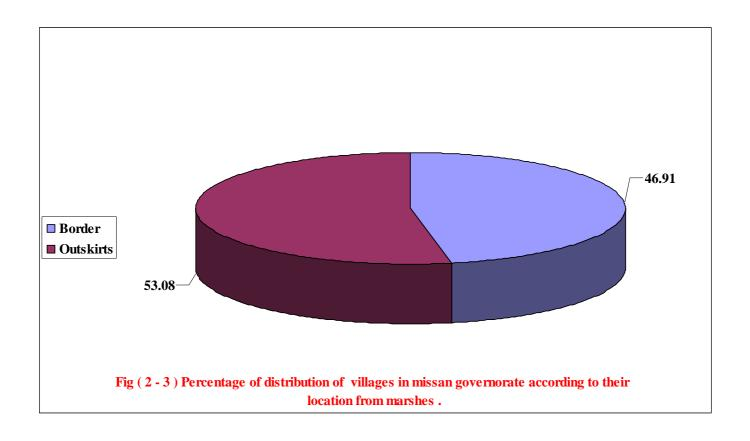
|                     |    |    |    |    |    |    | Lack of |
|---------------------|----|----|----|----|----|----|---------|
| AL-sheganba         | ×  | ×  | ×  | ×  | ×  |    | Service |
| AL-Emshan           |    | ×  |    |    | ×  |    |         |
| AL-Fertoos(1)       | ×  | ×  |    | ×  | ×  |    |         |
| Butabeta            |    |    |    |    |    |    |         |
| Beet Naser allah    | ×  | ×  | ×  | ×  | ×  |    |         |
| Temeem              | ×  | ×  |    | ×  | ×  |    |         |
| Alshedah            | ×  | ×  | ×  | ×  | ×  |    |         |
| AL-Fertoos(2)       |    | ×  |    | ×  | ×  |    |         |
| AL-Ansar (1)        | ×  |    |    | ×  | ×  |    |         |
| AL-Ahrar - Kenageh  | ×  |    |    |    | ×  |    |         |
| Huleacheah - Gezrah | ×  |    |    | ×  | ×  |    |         |
| AL-Ansar (2)        | ×  |    |    | ×  | ×  |    |         |
| Abu Mehleh          |    |    |    | ×  | ×  | ×  |         |
| AL-Adnanyia         |    |    |    | ×  | ×  | ×  |         |
| Gendaleh / Albu     |    |    |    |    |    |    |         |
| Zaid                | ×  |    |    | ×  | ×  | ×  |         |
| Furegat / Abu Ali   | ×  |    | ×  | ×  | ×  | ×  |         |
| Audeh               | ×  | ×  | ×  | ×  | ×  | ×  |         |
| Saed Serut          |    | ×  | ×  | ×  | ×  |    |         |
| Um regleen          | ×  | ×  | ×  | ×  | ×  | ×  |         |
| Hajeah              | ×  | ×  | ×  | ×  | ×  |    |         |
| UmAL                |    |    |    |    |    |    |         |
| Howesh&Refeah       |    | ×  | ×  | ×  | ×  |    |         |
| Muzerr              | ×  | ×  | ×  | ×  | ×  |    |         |
| Mehafeif            |    | ×  | ×  | ×  | ×  | ×  |         |
| Chari               | ×  | ×  | ×  | ×  | ×  | ×  |         |
| Nekhash / Bobukheet | ×  | ×  | ×  | ×  | ×  | ×  |         |
| Suteah              |    | ×  | ×  | ×  | ×  | ×  |         |
| Gemsheh             | ×  | ×  | ×  | ×  | ×  | ×  |         |
| Murtathea           | ×  | ×  | ×  | ×  | ×  | ×  |         |
| Baweah              | ×  |    | ×  | ×  | ×  | ×  |         |
| Kefah - Jewheri     | ×  |    | ×  | ×  | ×  | ×  |         |
| AL-Entesar          | ×  |    | ×  | ×  | ×  | ×  |         |
| Huda                | ×  |    | ×  | ×  | ×  | ×  |         |
| Kerameh             | ×  |    | ×  | ×  | ×  | ×  |         |
| Musalekh            | ×  |    | ×  | ×  | ×  | ×  |         |
| Total               | 71 | 36 | 29 | 75 | 81 | 19 |         |

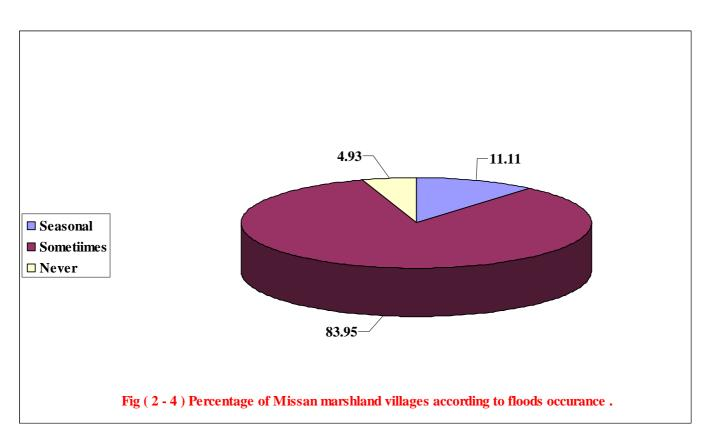
## 2. B-Figures

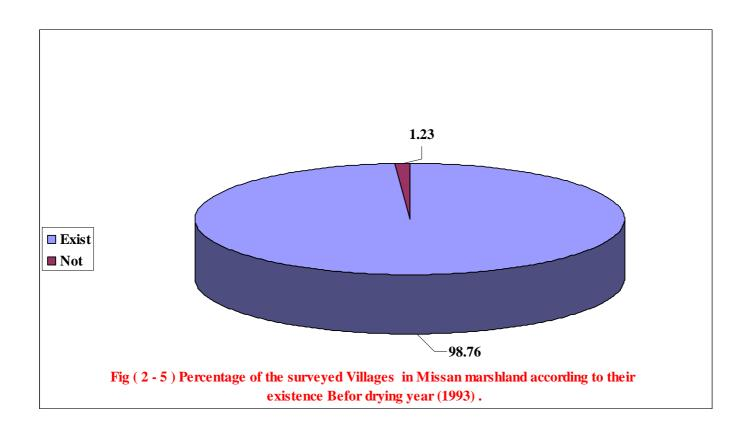
| Fig. No. | Content   |
|----------|---|
| 2-1      | Percentage of distribution of marshland villages according to districts in Missan                                 |
|          | governorate.  |
| 2-2      | Percentage of distribution of marshland villages in centers of districts and sub districts in Missan governorate. |
| 2-3      | Percentage of distribution of Missan villages according to locations From Marshes.                                |
| 2-4      | Percentage of Missan marshland villages that exposed to Floods.   |
| 2-5      | Percentage of villages' existance in Missan marshes before drying year (1993).                                    |
| 2-6      | Percentage of main Landmarks in Missan marshland vilages.   |
| 2-7      | Percentage of kind of effects in Missan Marshland villages due to the policies of the previous regime.            |
| 2-8      | Total population , populationreturned up to 2006, population left after 1993 & new residents in Missan marshland. |
| 2-9      | Percentage of returnees up to 2006 from those left after 1993 in Missan marshland villages.                       |
| 2-10     | Percentage of newly residid (not original inhabitants) to total returnees in Missan marshland villages            |
| 2-11     | Percentage of main livelihood activities in Missan marshland villages.  |
| 2-12     | Percentage of annual agricultural production in Missan marshland villages.  |
| 2-13     | Number of Livestocks reared in Missan marshland villages.   |
| 2-14     | Percentage of villages that used different sources of drinking water Missan marshland.                            |
| 2-15     | Percentage of villages that used different sources of water for washing & Agriculture in Missan marshland.        |
| 2-16     | Percentage of drinking water quantity in Missan marshland villages that people used it.                           |
| 2-17     | Percentage of drinking water quality in Missan marshland villages that people used it.                            |
| 2-18     | Percentage of villages that used different methods of Sanitation in Missan marshland.                             |
| 2-19     | Percentage of villages according to availability of primary schools in Missan marshland villages.                 |
| 2-20     | Percentage of material used for schools buildings in Missan marshland villages.                                   |
| 2-21     | Percentage of primary schools Status in Missan marshland villages.  |
| 2-22     | Percentage of primary schools problems that faced people in Missan marshland villages (as people opinions).       |
| 2-23     | Percentage of villages that used different electric sources in Missan marshland.                                  |
| 2-24     | Percentage of villages according to availability of health centers in Missan marshland.                           |
| 2-25     | Percentage of adequacy of midical staff in health centers in Missan marshes area.                                 |
| 2-26     | Percentage of availability of cure in the health centers in Missan marshes area.                                  |
| 2-27     | Percentage of Status to health centers building at the present time in Missan                                     |
|          | marshes area.   |
| 2-28     | Percentage of health centers problems that faced people in Missan   |
|          | marshland villages (as people opinion).   |
|          |   |

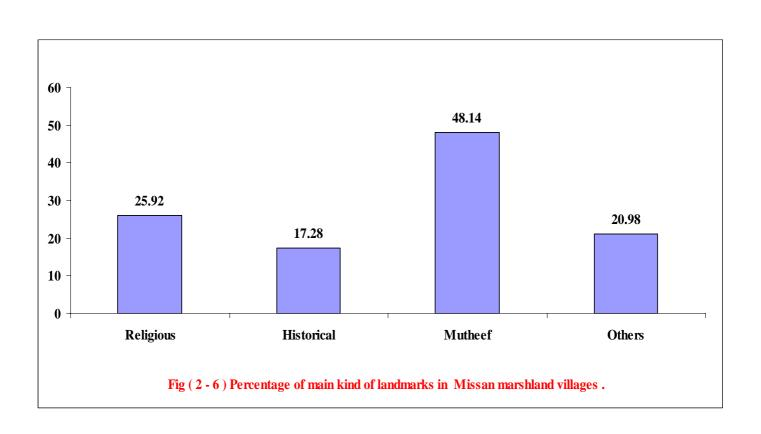


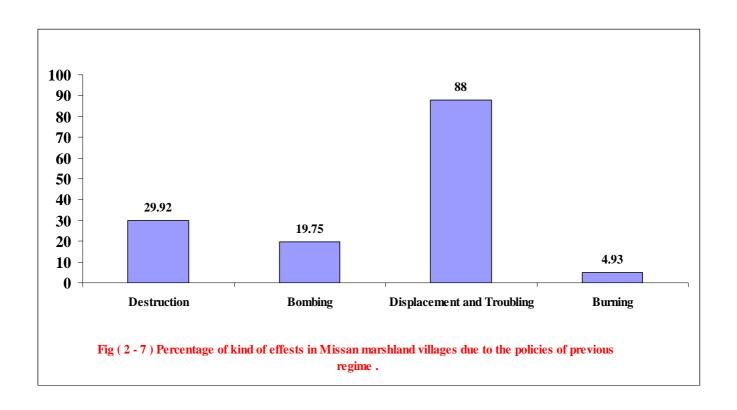


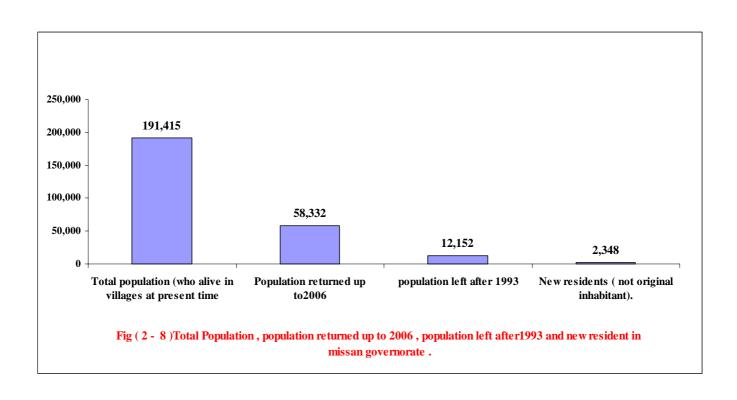


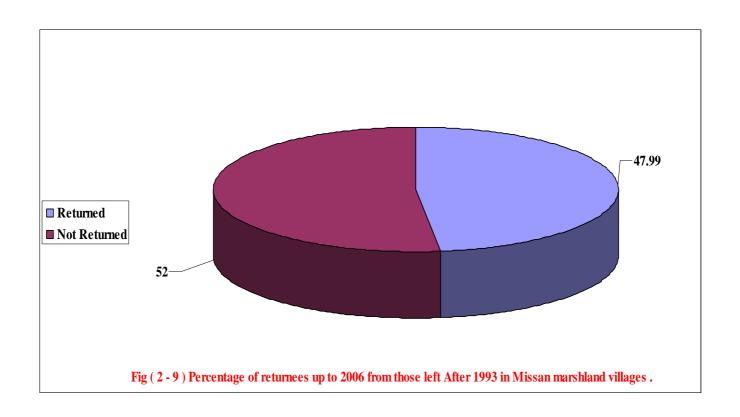


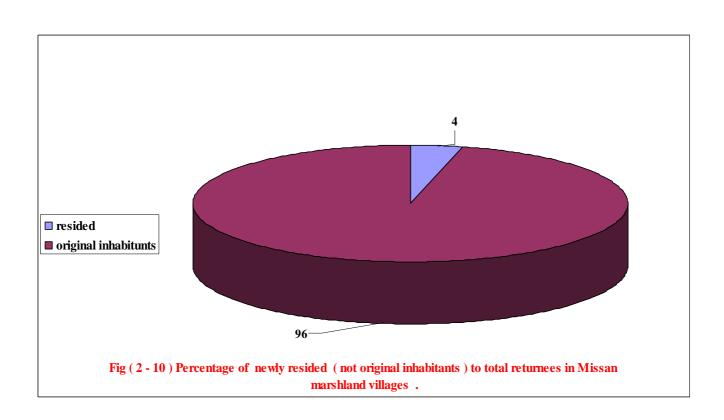


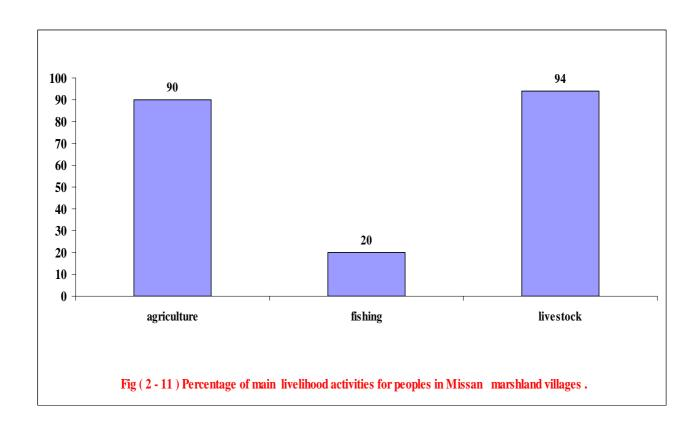


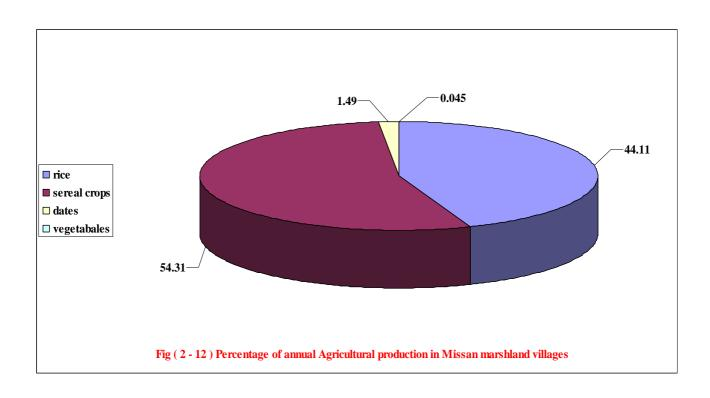


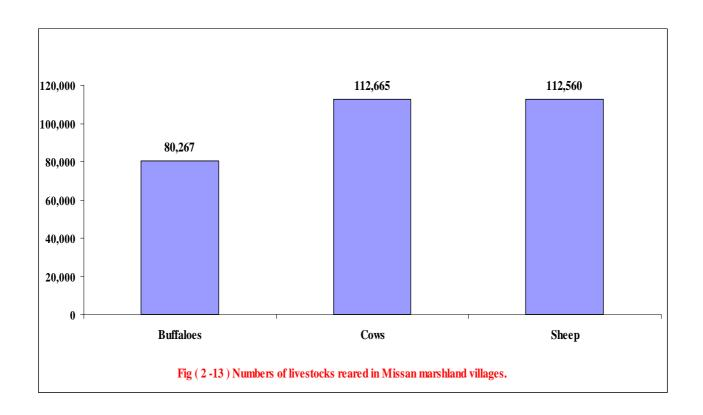


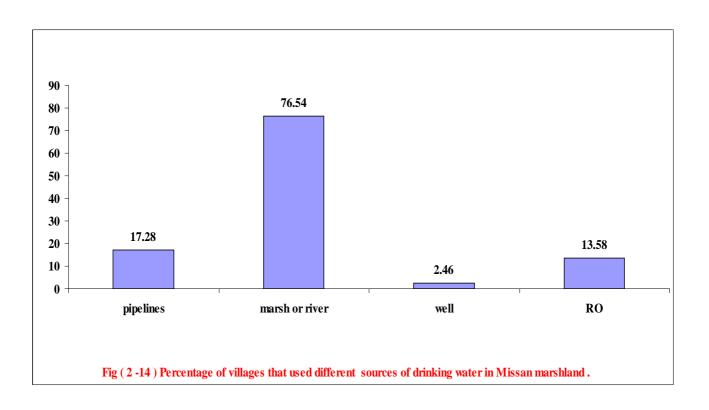


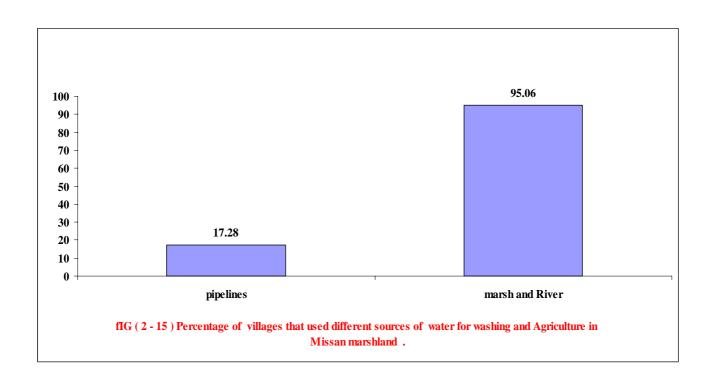


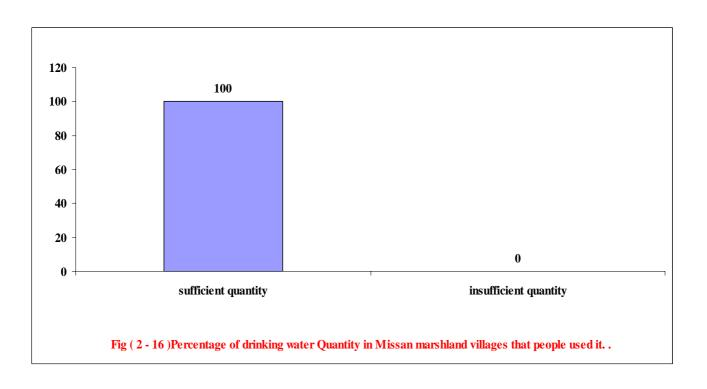


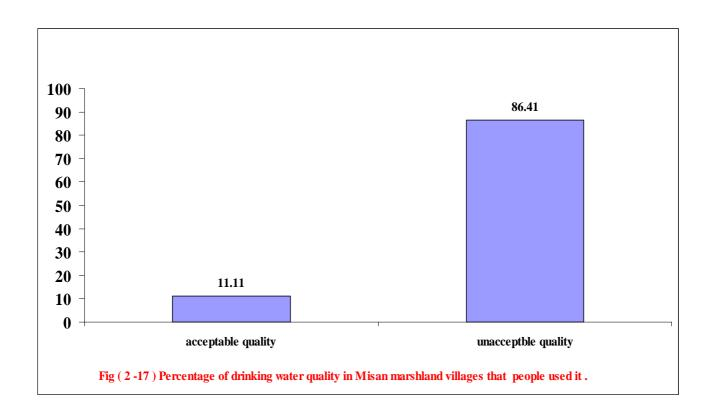


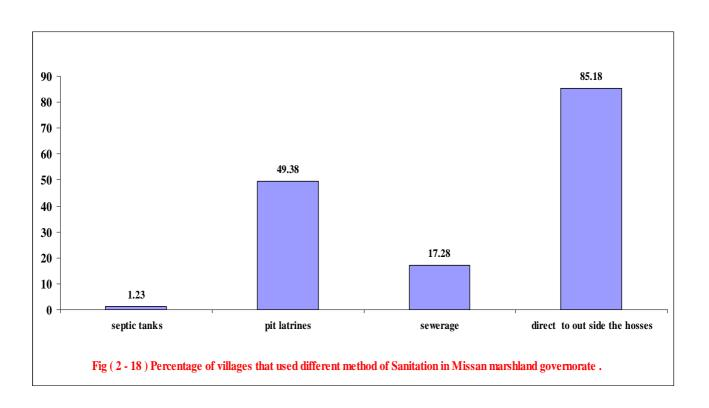


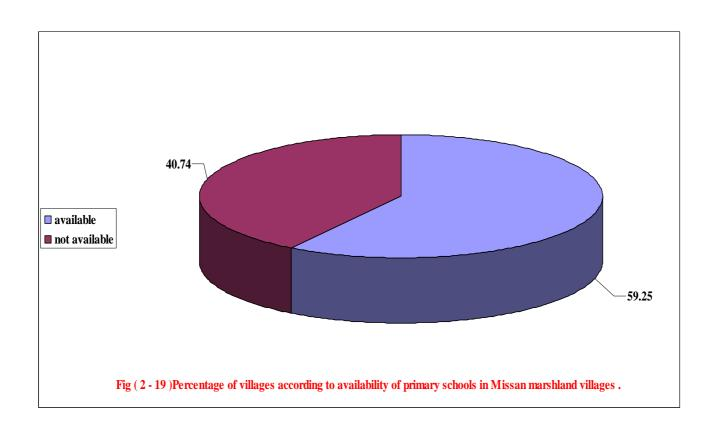


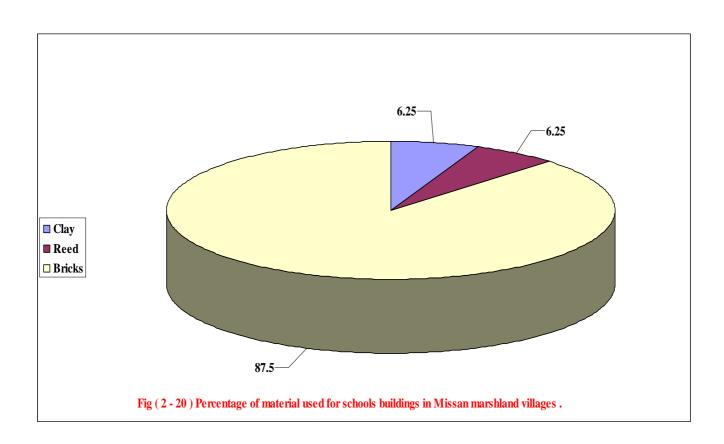


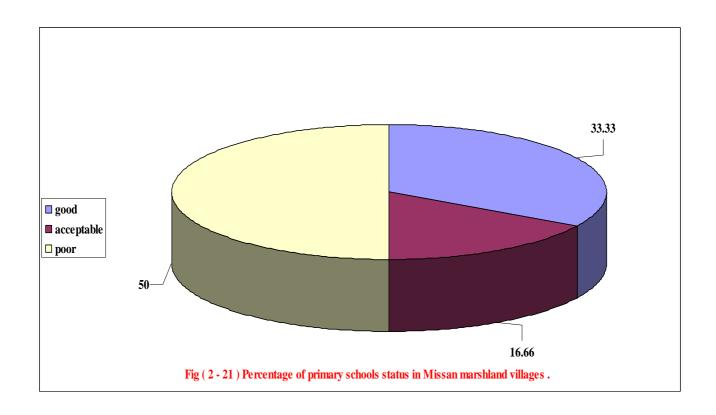


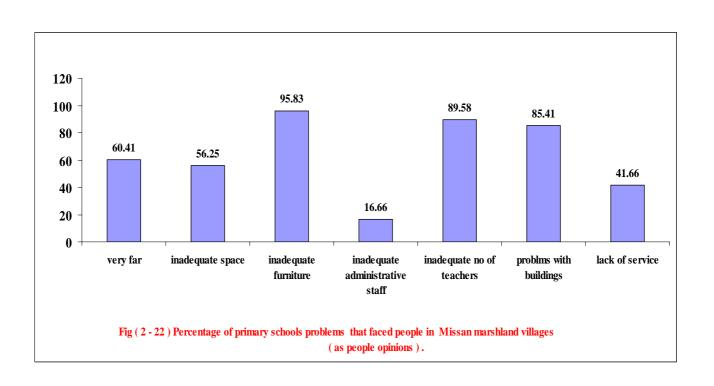


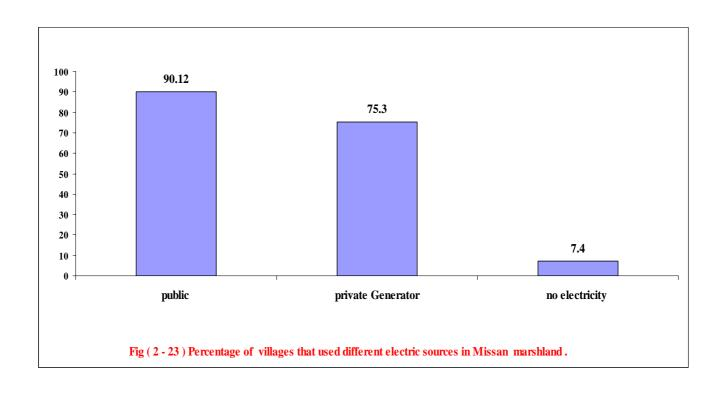


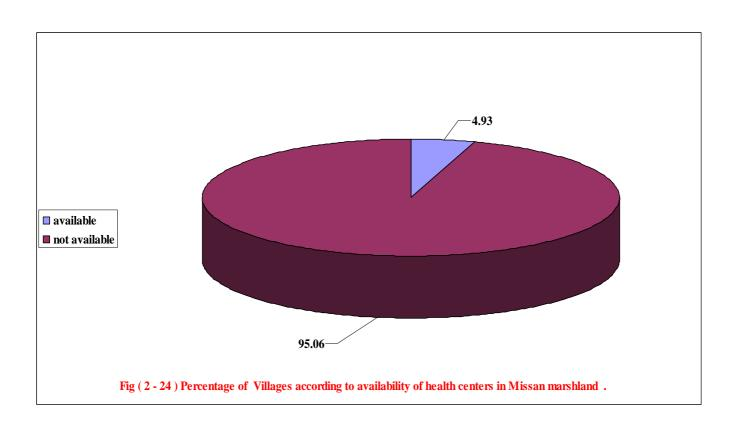


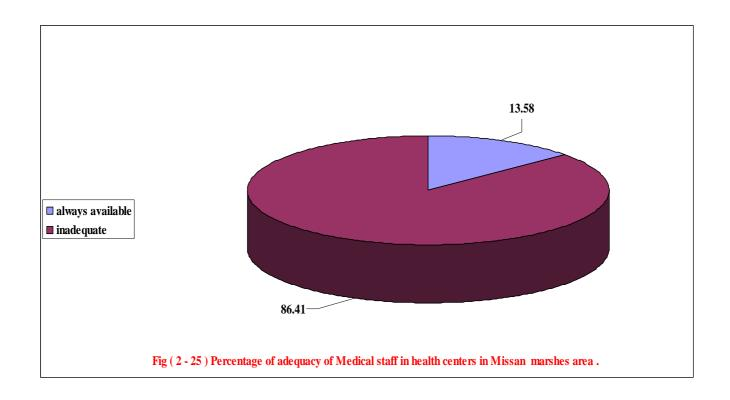


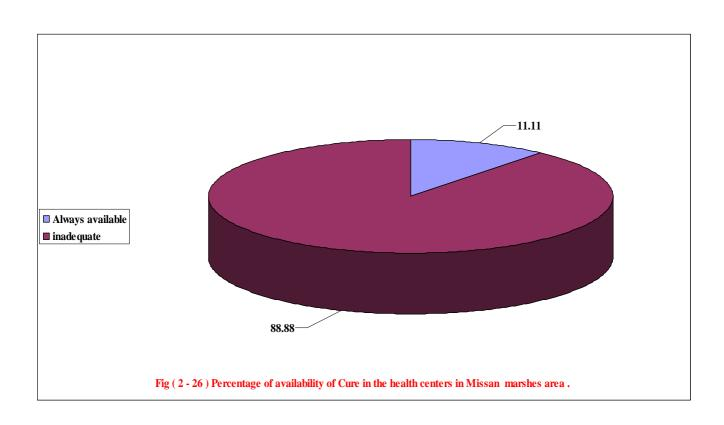


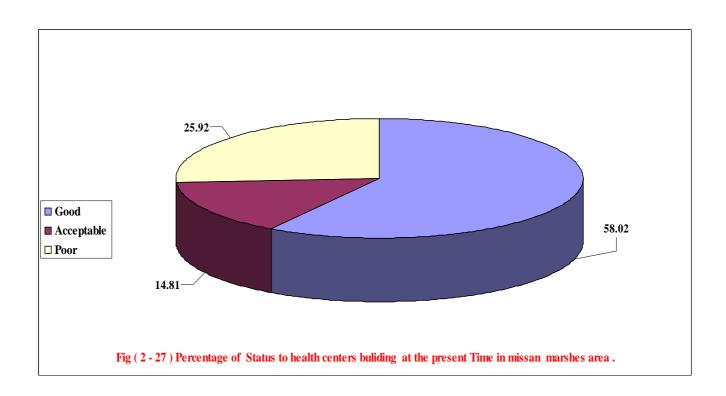


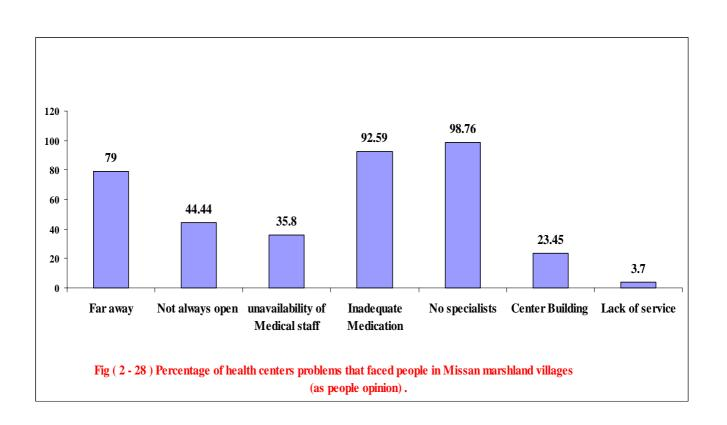












## 3 – Basrah Governorate

## **3. A** – <u>Tables</u>

| Table | Content   |
|-------|---|
| No.   |   |
| 3 -1  | Names of Marshland Villages in Basrah Governorate According to the Administrative Distribution (district-sub-district)  |
| 3 -2  | Villages Location (deep, border, outskirt) from marshes in Basrah governorate & their Situation with Floods.  |
| 3 -3  | Villages' existence before Drying year (1993) in Basrah marshland & their present Main Landmarks.   |
| 3 -4  | Kind of effects on Basrah Marshland Villages Due to the policies of the previous Regime.  |
| 3 -5  | Population including: - Total No. of houses, Houses Units of Reeds (a Cage or Surifa) and total No. of Families in these Houses in Basrah marshland villages. |
| 3 -6  | Population in Basrah Governorate that Left their villages after 1993, returned up to 2006, newly resided (not original inhabitant) in villages.               |
| 3 -7  | Percentage of livelihood Activities for people in Basrah marshland villages.  |
| 3 -8  | Annul Agricultural production (ton/year ) of Marshland villages in Basrah Governorate   |
| 3 -9  | Livestock Reared in Marshes & Marsh Outskirts in Basrah governorate.  |
| 3 -10 | Drinking Water Sources in Basrah marshland villages.  |
| 3 -11 | Water Sources For Washing & Agriclture in Marshes of Basrah Govenorate  |
| 3-12  | Drinking Water Quantity &Quallity in Marshes of Basrah Governorate.   |
| 3 -13 | Methods of Sanitation used in the marshes of Basrah Governorate.  |
| 3 -14 | No. of Primary School & No. of Pupils & Teachers in Marshland Villages in Basrah Governorate.   |
| 3 -15 | Materials Used for Schools Building & the Status of the schools now in Basrah marshland villages.   |
| 3 -16 | Drawbacks of Primary Schools in Basrah Govenorate.  |
| 3 -17 | Electricity Sources in Basrah Governorate Marshland & its Frequency of Availability.  |
| 3 -18 | Availability of Health Centers in villages & Distance to the nearest Health Center (KM) in Basrah governorate.  |
| 3 -19 | Health Centers Status (Curing & Medical Staff) in Basrah governorate.   |
| 3 -20 | Health Centers (Building Material &Condition ) in Basrah governorate – 2007 (survey))   |
| 3 -21 | Main Problems with the Health Centers in Basra Governorate Marshlands.  |

Table~(3~-1)~Names~of~Marshland~Villages~in~Basrah~Govenorate~According~to~the~Administrative~distribution~(district-sub-district)~&~Gps~reading~.

| Form | Governorate | District   | Sub-     |       | Village           | G       | PS      |
|------|-------------|------------|----------|-------|-------------------|---------|---------|
| No.  |             |            | district | No.   | Name              | North   | East    |
| 1    | Basrah      | Qurna      | Thegear  | 59    | AI-Shaganba       | 31.0840 | 47.3870 |
| 2    | Basrah      | Qurna      | Thegear  | 51    | AL-Harah          | 31.2090 | 47.3956 |
| 3    | Basrah      | Qurna      | Thegear  | 51    | AL- Sekhrecha     | 31.1561 | 47.4313 |
| 4    | Basrah      | Qurna      | Thegear  | 51    | Alhemean&suraifea | 31.2181 | 47.4334 |
| 5    | Basrah      | Qurna      | Thegear  | 59    | Beat Eueth        | 31.2242 | 47.3653 |
| 6    | Basrah      | Qurna      | Thegear  | 59    | Kubebeah          | 31.1288 | 47.4073 |
| 7    | Basrah      | Qurna      | Thegear  | 59    | Rufea             | 31.1458 | 47.3797 |
| 8    | Basrah      | Qurna      | Thegear  | 59    | AL-Hedamea        | 31.2551 | 47.3874 |
| 9    | Basrah      | Qurna      | Thegear  | 51    | Gehenem           | 31.1675 | 47.4000 |
|      | Basrah      | Qurna      | Thegear  |       | AL-Seeb /Abu-     | 04.0500 | 47 4004 |
| 10   |             |            | TEN .    | 51    | Musaad            | 31.2588 | 47.4284 |
| 11   | Basrah      | Qurna      | Thegear  | 51    | Ebad&Selman       | 31.1915 | 47.4257 |
| 12   | Basrah      | Qurna      | Thegear  | 51    | AL-Nekhelat       | 31.1354 | 47.4340 |
| 13   | Basrah      | Qurna      | Thegear  | 51    | Abo-Auaren        | 31.1095 | 47.4240 |
| 14   | Basrah      | Qurna      | Thegear  | 51    | AL-alweah         | 31.0736 | 47.4263 |
| 15   | Basrah      | Qurna      | Center   | 51    | Muzah             | 31.0605 | 47.4292 |
| 16   | Basrah      | Qurna      | Center   | 55    | Shelhat Kebashi   | 31.0073 | 47.4187 |
| 17   | Basrah      | Qurna      | Theger   | 51    | Khesat            | 31.2836 | 47.3918 |
| 18   | Basrah      | Qurna      | Center   | 51    | Kheat             | 31.0410 | 47.4309 |
| 19   | Basrah      | Qurna      | Center   | 54    | Nehr Basha        | 31.0172 | 47.4120 |
| 20   | Basrah      | Qurna      | Center   | 55    | Shelhat Ugab      | 31.0308 | 47.4150 |
| 21   | Basrah      | AL-Medeana | Center   | 10    | Albo-helwea       | 30.9266 | 47.3128 |
| 22   | Basrah      | AL-Medeana | Center   | 10    | Albo-Gezlan       | 30.9140 | 47.3257 |
| 23   | Basrah      | AL-Medeana | Center   | 7     | AL-Nusaery        | 30.9150 | 47.2754 |
| 24   | Basrah      | AL-Medeana | Center   | 6     | AL-Sudan          | 30.9410 | 47.2603 |
| 25   | Basrah      | AL-Medeana | Center   | 4     | AL-Ebareh         | 30.9531 | 47.2546 |
| 26   | Basrah      | AL-Medeana | Center   | 5     | Chenaneh          | 30.9560 | 47.2415 |
| 27   | Basrah      | AL-Medeana | Center   | 6     | Gelal             | 30.9207 | 47.2540 |
| 28   | Basrah      | AL-Medeana | Center   | 55    | AlBO-Sulem        | 30.9474 | 47.1805 |
| 29   | Basrah      | AL-Medeana | Center   | 19    | Nahr Saleh        | 30.9437 | 47.2001 |
| 30   | Basrah      | AL-Medeana | Center   | 55    | Shuteat           | 30.9454 | 47.1637 |
| 31   | Basrah      | AL-Medeana | Center   | 11    | AL-Eli            | 30.9250 | 47.3490 |
| 32   | Basrah      | AL-Medeana | Center   | 8     | Hag saad          | 30.9400 | 47.2880 |
| 33   | Basrah      | AL-Medeana | Center   | 11    | Weheed            | 30.9460 | 47.3603 |
| 34   | Basrah      | AL-Medeana | Center   | 10    | Shahein           | 30.9250 | 47.2950 |
| 35   | Basrah      | AL-Medeana | Heweer   | 59    | Geabneh           | 30.9630 | 47.3153 |
| 36   | Basrah      | AL-Medeana | Heweer   | 30&29 | Um-Sheweach       | 30.9720 | 47.2991 |
| 37   | Basrah      | AL-Medeana | Heweer   | 31    | Turabeh           | 31.0049 | 47.3046 |
| 38   | Basrah      | AL-Medeana | Heweer   | 51    | Gelaa             | 30.9692 | 47.2179 |
| 39   | Basrah      | AL-Medeana | Heweer   | 18    | Surah             | 30.9700 | 47.2500 |
| 40   | Basrah      | AL-Medeana | Heweer   | 29    | Tewanes           | 30.9727 | 47.2613 |

| 41  | Basrah  | AL-Medeana | Heweer              | 59  | Subeat&Helwa  | 30.9700 | 47.2300 |
|-----|---------|------------|---------------------|-----|---------------|---------|---------|
| 42  | Basrah  | AL-Medeana | Heweer              | 51  | Khenzery      | 30.9660 | 47.1770 |
|     | Basrah  | AL-Medeana | Heweer              |     |               | 30.9669 | 47.1770 |
| 43  | Basrah  | AL-Medeana | Heweer              | 51  | Bedreah       | 31.0065 | 47.2023 |
| 44  | Basrah  | AL-Medeana | Heweer              | 59  | AL-Derweza    | 30.9960 |         |
| 45  | Basrah  | AL-Medeana |                     | 59  | AL-Rumealah   |         | 47.3323 |
| 46  |         |            | Telha               | 2   | AL-Abrah      | 31.0103 | 47.3850 |
| 47  | Basrah  | AL-Medeana | Telha               | 3   | AL-Salem      | 30.9610 | 47.3840 |
| 48  | Basrah  | AL-Medeana | Telha               | 3   | AL-Buktayeb   | 30.9687 | 47.3707 |
| 49  | Basrah  | AL-Medeana | Telha               | 2   | Bahlah        | 30.9689 | 47.3596 |
| 50  | Basrah  | AL-Medeana | Telha               | 3   | AL-Chenzi     | 30.9580 | 47.3515 |
| 51  | Basrah  | AL-Medeana | Telha               | 3   | AL-Tmar       | 30.9416 | 47.3890 |
| 52  | Basrah  | Qurna      | Al-Deer             | 109 | AL-Nsar       | 30.7726 | 47.6297 |
| 53  | Basrah  | Qurna      | Al-Deer             | 63  | AL-Greeg      | 30.7391 | 47.6758 |
| 54  | Basrah  | Qurna      | Al-Deer             | 63  | AL-Wseta      | 30.7470 | 47.6629 |
| 55  | Basrah  | Qurna      | Al-Deer             | 63  | AL-Shreaba    | 30.7314 | 47.7009 |
| 56  | Basrah  | Qurna      | Al-Deer             | 23  | AL-Salam      | 30.8160 | 47.5780 |
| 57  | Basrah  | Qurna      | Al-Deer             | 109 | AL-Mhyat      | 30.8240 | 47.5680 |
| 58  | Basrah  | Qurna      | Al-Deer             | 29  | AL-kramsha    | 30.7617 | 47.6429 |
|     | Basrah  | Qurna      | Al-Deer             |     |               | 00.0400 | 47 5070 |
| 59  |         |            | /ALshafi            |     | AL-Athbah     | 30.9120 | 47.5078 |
| 60  | Basrah  | Qurna      | Al-Deer<br>/ALshafi |     | AL-Shnana     | 30.9170 | 47.5023 |
| 00  | Basrah  | Qurna      | Al-Deer             |     | AL-Siliana    | 30.3170 | 77.3023 |
| 61  | Dustun  | Quina      | /ALshafi            |     | Bet-Wafi      | 30.9250 | 47.4950 |
|     | Basrah  | Qurna      | Al-Deer             |     |               |         | 4       |
| 62  |         |            | /ALshafi            |     | Abu-shloog    | 30.9006 | 47.5104 |
| 63  | Basrah  | Qurna      | Al-Deer<br>/ALshafi |     | AL-Gmeag      | 30.9393 | 47.4811 |
| 0.5 | Basrah  | Qurna      | Al-Deer             |     | AL-Gilleag    | 30.3333 | 77.7011 |
| 64  | Dustuii | Quina      | /ALshafi            |     | Abu-Wawi      | 30.8650 | 47.5420 |
|     | Basrah  | Qurna      | Al-Deer             |     |               |         |         |
| 65  |         |            | /ALshafi            |     | AL-Zrgan      | 30.8760 | 47.5280 |
| 66  | Basrah  | Basrah     | AL-Hartha           | 17  | AL-Greab      | 30.6930 | 47.6709 |
| 67  | Basrah  | Basrah     | AL-Hartha           | 17  | AL-Kheet      | 30.6791 | 47.6542 |
| 68  | Basrah  | Basrah     | AL-Hartha           | 15  | AL-Mashab     | 30.7500 | 47.5910 |
| 69  | Basrah  | Basrah     | AL-Hartha           | 15  | AL-Athemeah   | 30.6990 | 47.6420 |
| 70  | Basrah  | Basrah     | AL-Hartha           | 15  | ALNasranyah   | 30.7030 | 47.6700 |
| 71  | Basrah  | Basrah     | AL-Hartha           | 15  | AL-Mesrah     | 30.7380 | 47.5960 |
| 72  | Basrah  | Basrah     | AL-Hartha           | 15  | Hmeyat        | 30.7697 | 47.5970 |
| 73  | Basrah  | Basrah     | AL-Hartha           | 16  | Abu-Mahamar   | 30.7000 | 47.5980 |
| 74  | Basrah  | Basrah     | AL-Hartha           | 110 | AL-Gttrah     | 30.7650 | 47.4660 |
| 75  | Basrah  | Basrah     | AL-Hartha           | 16  | AL-Lessan     | 30.6710 | 47.6509 |
| 76  | Basrah  | Basrah     | AL-Hartha           | 16  | ABO-Meleeh    | 30.7188 | 47.6390 |
| 77  | Basrah  | Basrah     | AL-Hartha           | 49  | Menasfea      | 30.6940 | 47.5400 |
| 78  | Basrah  | Basrah     | AL-Hartha           | 26  | Al-khewrea 1  | 30.7030 | 47.5190 |
| 79  | Basrah  | Basrah     | AL-Hartha           | 34  | AL-Khewrea(2) | 30.7160 | 47.4969 |
| 80  | Basrah  | Basrah     | AL-Hartha           | 21s | Hereer        | 30.6930 | 47.6500 |
|     |         |            |                     |     |               |         |         |
|     |         |            |                     |     |               |         |         |

 $\begin{tabular}{ll} Table~(3\mbox{ - 2})~Villages~Location~(deep,~border,~outskirt)~from~marshes~in~Basrah~governorate~\&~their~Situation~with~Floods. \end{tabular}$ 

|                         | <b>Location from Marshes</b> |        |          | Floods Occurrence |          |           |       |
|-------------------------|------------------------------|--------|----------|-------------------|----------|-----------|-------|
| Name of village         | Deep                         | Border | Outskirt | Permanently       | Seasonal | Sometimes | Never |
| AI-Shaganba             |                              | ×      |          |                   | ×        |           |       |
| AL-Harah                |                              | ×      |          |                   | ×        |           |       |
| AL- Sekhrecha           |                              |        | ×        |                   |          | ×         |       |
| Alhemean&suraifea       |                              |        | ×        |                   |          | ×         |       |
| Beat Eueth              |                              | X      |          |                   | ×        |           |       |
| Kubebeah                |                              | ×      |          |                   |          | ×         |       |
| Rufea                   |                              | ×      |          |                   | ×        |           |       |
| AL-Hedamea              |                              |        | ×        |                   |          | ×         |       |
| Gehenem                 |                              | ×      |          |                   | ×        |           |       |
| AL-Seeb /Abu-<br>Musaad |                              |        | ×        |                   |          | ×         |       |
| Ebad&Selman             |                              |        | ×        |                   |          | ×         |       |
| AL-Nekhelat             |                              |        | ×        |                   |          | ×         |       |
| Abo-Auaren              |                              |        | ×        |                   |          | ×         |       |
| AL-alweah               |                              | ×      |          |                   |          | ×         |       |
| Muzah                   |                              | ×      |          |                   |          | ×         |       |
| Shelhat Kebashi         |                              | ×      |          |                   |          | ×         |       |
| Khesat                  |                              |        | ×        |                   |          | ×         |       |
| Kheat                   |                              | ×      |          |                   |          | ×         |       |
| Nehr Basha              |                              | ×      |          |                   |          | ×         |       |
| Shelhat Ugab            |                              | ×      |          |                   |          | ×         |       |
| Albo-helwea             |                              |        | ×        |                   |          |           | ×     |
| Albo-Gezlan             |                              |        | ×        |                   |          |           | ×     |
| AL-Nusaery              |                              |        | ×        |                   |          |           | ×     |
| AL-Sudan                |                              |        | ×        |                   |          |           | ×     |
| AL-Ebareh               |                              |        | ×        |                   |          |           | ×     |
| Chenaneh                |                              |        | ×        |                   |          |           | ×     |
| Gelal                   |                              |        | ×        |                   |          |           | ×     |
| AlBO-Sulem              |                              | X      |          |                   |          | ×         |       |
| Nahr Saleh              |                              | ×      |          |                   |          | ×         |       |
| Shuteat                 |                              | ×      |          |                   |          | ×         |       |
| AL-Eli                  |                              |        | ×        |                   |          |           | ×     |
| Hag saad                |                              |        | ×        |                   |          |           | ×     |
| Weheed                  |                              |        | ×        |                   |          |           | ×     |
| Shahein                 |                              |        | ×        |                   |          |           | ×     |
| Geabneh                 |                              | ×      |          |                   | ×        |           |       |
| Um-Sheweach             |                              | X      |          |                   |          | ×         |       |
| Turabeh                 |                              |        | ×        |                   |          | ×         |       |
| Gelaa                   |                              | ×      |          |                   |          | ×         |       |
| Surah                   |                              | X      |          |                   |          | ×         |       |
| Tewanes                 |                              | ×      |          |                   | ×        |           |       |
| Subeat&Helwa            |                              | ×      |          |                   |          | ×         |       |

| Khenzery      |   | ×  |    |            | ×  |       |
|---------------|---|----|----|------------|----|-------|
| Bedreah       | Ì | ×  |    |            | ×  |       |
| AL-Derweza    |   |    | ×  |            |    | ×     |
| AL-Rumealah   | Ì | ×  |    |            |    | ×     |
| AL-Abrah      | Ì |    | ×  |            |    | ×     |
| AL-Salem      |   |    | ×  |            |    | ×     |
| AL-Buktayeb   |   |    | ×  |            | ×  |       |
| Bahlah        |   |    | ×  |            | ×  |       |
| AL-Chenzi     |   |    | ×  |            | ×  |       |
| AL-Tmar       |   |    | ×  |            | ×  |       |
| AL-Nsar       |   |    | ×  |            | ×  |       |
| AL-Greeg      |   | ×  |    |            | ×  |       |
| AL-Wseta      |   | ., | ×  |            |    | ×     |
| AL-Shreaba    |   |    | ×  |            | ×  | · · · |
| AL-Salam      | Ì |    | ×  |            |    | ×     |
| AL-Mhyat      |   |    | ×  |            |    | ×     |
| AL-kramsha    |   |    | ×  |            |    | ×     |
| AL-Athbah     | Ì |    | ×  |            | ×  |       |
| AL-Shnana     |   |    | ×  |            |    | ×     |
| Bet-Wafi      |   |    | ×  |            | ×  |       |
| Abu-shloog    |   | ×  |    |            |    | ×     |
| AL-Gmeag      |   | ×  |    | ×          |    |       |
| Abu-Wawi      |   | ×  |    |            | ×  |       |
| AL-Zrgan      |   | ×  |    | ×          |    |       |
| AL-Greab      |   | ×  |    |            | ×  |       |
| AL-Kheet      |   |    | ×  |            | ×  |       |
| AL-Mashab     |   | ×  |    |            | ×  |       |
| AL-Athemeah   |   | ×  |    |            | ×  |       |
| ALNasranyah   |   | ×  |    |            | ×  |       |
| AL-Mesrah     |   | ×  |    |            | ×  |       |
| Hmeyat        |   |    | ×  |            | ×  |       |
| Abu-Mahamar   |   | ×  |    |            | ×  |       |
| AL-Gttrah     | × |    |    | ×          |    |       |
| AL-Lessan     |   | ×  |    |            | ×  |       |
| ABO-Meleeh    |   | ×  |    |            | ×  |       |
| Menasfea      | × |    |    | ×          |    |       |
| Al-khewrea 1  |   | ×  |    |            | ×  |       |
| AL-Khewrea(2) | × |    |    | ×          |    |       |
| Hereer        |   | ×  |    |            | ×  |       |
|               | 3 | 39 | 38 | 12         | 47 | 21    |
|               |   |    |    | _ <b>_</b> |    |       |

Table (3 - 3) Villages existence before Drying year (1993) in Basrah marshland & their present Main Landmarks.

|                        | Exist Bef | ore 1993 |           | Mai        | in Landmar | ks                        |
|------------------------|-----------|----------|-----------|------------|------------|---------------------------|
| Name of village        | Yes       | NO       | Religious | Historical | Mutheef    | Others                    |
| AI-Shaganba            | ×         |          |           | ×          | ×          |                           |
| AL-Harah               | ×         |          |           | ×          |            |                           |
| AL- Sekhrecha          | ×         |          |           | ×          |            |                           |
| Alhemean&suraifea      | ×         |          |           | ×          |            |                           |
| Beat Eueth             | ×         |          |           | ×          |            |                           |
| Kubebeah               | ×         |          |           | ×          |            |                           |
| Rufea                  |           | ×        |           | ×          |            |                           |
| AL-Hedamea             | ×         |          |           |            | ×          |                           |
| Gehenem                | ×         |          |           | ×          |            |                           |
| AL-Seeb /Abu-Musaad    | ×         |          | ×         |            |            |                           |
| Ebad&Selman            | ×         |          | ×         | ×          |            |                           |
| AL-Nekhelat            | ×         |          | ×         |            | ×          |                           |
| Abo-Auaren             | ×         |          | ×         |            |            |                           |
| AL-alweah              | ×         |          |           | ×          |            |                           |
| Muzah                  | ×         |          | ×         | ×          |            |                           |
| Shelhat Kebashi        | ×         |          | ×         |            |            |                           |
| Khesat                 | ×         |          |           | ×          |            |                           |
| Kheat                  | ×         |          | ×         | ^          |            | Large &Small River        |
| Nehr Basha             | ×         |          | ^         |            | ×          | Large &Sman River         |
| Shelhat Ugab           | ×         |          | ×         | ×          | ^          |                           |
| Albo-helwea            | ×         |          | ^         | ^          | ×          |                           |
| Albo-Gezlan            |           |          |           |            |            |                           |
| AL-Nusaery             | ×         |          | X         |            | ×          |                           |
| AL-Nusaery<br>AL-Sudan | ×         |          | X         |            | ×          |                           |
| AL-Sudan<br>AL-Ebareh  | ×         |          | ×         |            | ×          |                           |
| Chenaneh               | X         |          | ×         |            | ×          |                           |
|                        | X         |          |           |            | ×          |                           |
| Gelal                  | X         | 1        |           |            | ×          |                           |
| AlBO-Sulem             | ×         | 1        |           |            | ×          |                           |
| Nahr Saleh             | X         | 1        |           |            |            | Naher saleh water station |
| Shuteat                | X         | 1        | X         |            |            |                           |
| AL-Eli                 | X         |          |           |            | ×          |                           |
| Hag saad               | X         | 1        |           |            | ×          |                           |
| Weheed                 | ×         |          | ×         |            |            |                           |
| Shahein                | ×         | 1        |           |            | ×          |                           |
| Geabneh                | ×         |          |           | ×          |            |                           |
| Um-Sheweach            | ×         |          |           |            | ×          |                           |
| Turabeh                | ×         |          |           |            | ×          |                           |
| Gelaa                  | ×         |          |           |            | ×          | Gelaa castle              |
| Surah                  | ×         |          |           |            | ×          |                           |
| Tewanes                | ×         |          |           |            | ×          |                           |
| Subeat&Helwa           | ×         |          |           |            | ×          |                           |
| Khenzery               | ×         |          |           |            | ×          |                           |

| Bedreah       |    | × |    |    | ×  |                         |
|---------------|----|---|----|----|----|-------------------------|
| AL-Derweza    | ×  |   |    |    |    | AL- Derweza cheak point |
| AL-Rumealah   | ×  |   |    |    |    | AL-Rumealah River       |
| AL-Abrah      | ×  |   |    |    |    |                         |
| AL-Salem      | ×  |   | ×  |    |    |                         |
| AL-Buktayeb   | ×  |   |    |    |    | Anter River             |
| Bahlah        | ×  |   | ×  |    | ×  |                         |
| AL-Chenzi     | ×  |   |    |    |    | Anter& alchenzi river   |
| AL-Tmar       | ×  |   | ×  |    |    |                         |
| AL-Nsar       | ×  |   | ×  |    |    |                         |
| AL-Greeg      | ×  |   | ×  |    | ×  |                         |
| AL-Wseta      | ×  |   |    |    | ×  | Ali River               |
| AL-Shreaba    | ×  |   |    |    | ×  |                         |
| AL-Salam      | ×  |   |    |    | ×  |                         |
| AL-Mhyat      | ×  |   |    |    | ×  |                         |
| AL-kramsha    | ×  |   | ×  |    |    |                         |
| AL-Athbah     | ×  |   |    | ×  |    |                         |
| AL-Shnana     | ×  |   |    |    | ×  |                         |
| Bet-Wafi      | ×  |   |    |    | ×  |                         |
| Abu-shloog    | ×  |   |    |    | ×  |                         |
| AL-Gmeag      | ×  |   |    |    |    | AL- Gmeag Bridge        |
| Abu-Wawi      | ×  |   |    | ×  | ×  |                         |
| AL-Zrgan      | ×  |   |    |    | ×  |                         |
| AL-Greab      | ×  |   |    |    | ×  |                         |
| AL-Kheet      | ×  |   |    |    | ×  |                         |
| AL-Mashab     | ×  |   |    |    |    | AL-Mashab Bridge        |
| AL-Athemeah   | ×  |   | ×  |    |    |                         |
| ALNasranyah   | ×  |   |    |    | ×  |                         |
| AL-Mesrah     | ×  |   |    |    |    | AL-Mesrah river         |
| Hmeyat        | ×  |   |    |    |    | Hmeyat Bridge           |
| Abu-Mahamar   | ×  |   | ×  |    |    |                         |
| AL-Gttrah     |    | × |    | ×  |    |                         |
| AL-Lessan     | ×  |   |    |    |    |                         |
| ABO-Meleeh    | ×  |   |    |    | ×  |                         |
| Menasfea      | ×  |   |    | ×  |    |                         |
| Al-khewrea 1  | ×  |   |    |    |    |                         |
| AL-Khewrea(2) |    | × |    |    | ×  |                         |
| Hereer        | ×  |   |    | ×  |    |                         |
|               | 76 | 4 | 22 | 19 | 39 |                         |

|                       | Kindes of Effectes |         |  |  |  |
|-----------------------|--------------------|---------|--|--|--|
| Name of village       | Destruction        | Bombing | Others   |  |  |
| AI-Shaganba           | ×                  |         | Troubling&displacement                         |  |  |
| AL-Harah              | ×                  |         | <u>-</u>                                       |  |  |
| AL- Sekhrecha         | ×                  |         | Troubling&displacement                         |  |  |
| Alhemean&suraifea     | ×                  |         | Troubling&displacement                         |  |  |
| Beat Eueth            | ×                  |         |  |  |  |
| Kubebeah              | ×                  |         |  |  |  |
| Rufea                 | ×                  |         |  |  |  |
| AL-Hedamea            | ×                  |         | Troubling&displacement                         |  |  |
| Gehenem               | ×                  |         |  |  |  |
| AL-Seeb /Abu-Musaad   | ×                  | ×       | Troubling&displacement                         |  |  |
| Ebad&Selman           | ×                  |         | Troubling&displacement                         |  |  |
| AL-Nekhelat           | ×                  |         | Troubling&displacement                         |  |  |
| Abo-Auaren            | ×                  | ×       | Troubling&displacement                         |  |  |
| AL-alweah             | ×                  |         |  |  |  |
| Muzah                 | ×                  |         | Troubling&displacement                         |  |  |
| Shelhat Kebashi       |                    |         |  |  |  |
| Khesat                | ×                  | ×       | Troubling&displacement                         |  |  |
| Kheat                 | ×                  |         | Troubling&displacement                         |  |  |
| Nehr Basha            |                    |         | Damage of army processes                       |  |  |
| Shelhat Ugab          | ×                  |         | 75 11' 01' 1 4                                 |  |  |
| Albo-helwea           |                    |         | Troubling&displacement                         |  |  |
| Albo-Gezlan           |                    |         | Troubling&displacement                         |  |  |
| AL-Nusaery            |                    |         | Troubling&displacement                         |  |  |
| AL-Sudan              |                    |         | Troubling&displacement                         |  |  |
| AL-Ebareh<br>Chenaneh |                    |         | Troubling&displacement Troubling&displacement  |  |  |
| Gelal                 |                    |         | Troubling&displacement Troubling&displacement  |  |  |
| AlBO-Sulem            |                    |         | Troubling&displacement Troubling&displacement  |  |  |
| Nahr Saleh            |                    |         | Troubling&displacement Troubling&displacement  |  |  |
| Shuteat               | ×                  | ×       | Troubing&displacement                          |  |  |
| AL-Eli                | ^                  | ^       | Troubling&displacement                         |  |  |
| Hag saad              |                    |         | Troubling&displacement                         |  |  |
| Weheed                |                    |         | Troubling&displacement Troubling&displacement  |  |  |
| Shahein               |                    |         | Troubling&displacement  Troubling&displacement |  |  |
| Geabneh               |                    |         | Troubling&displacement                         |  |  |
| Um-Sheweach           |                    |         | 110umigwuspiacement                            |  |  |
| Turabeh               |                    |         |  |  |  |
| Gelaa                 | ×                  |         | Troubling&displacement                         |  |  |
| Surah                 | ×                  |         |  |  |  |
| Tewanes               | ×                  |         |  |  |  |
| Subeat&Helwa          | ×                  |         | Troubling&displacement                         |  |  |
| Khenzery              | ×                  |         | Troubling&displacement                         |  |  |
| Bedreah               |                    |         | Troubling&displacement                         |  |  |
| AL-Derweza            |                    |         |  |  |  |

| AL-Rumealah   |    |   |                        |
|---------------|----|---|------------------------|
| AL-Abrah      | ×  |   | Troubling&displacement |
| AL-Salem      |    |   | Troubling&displacement |
| AL-Buktayeb   |    |   | Troubling&displacement |
| Bahlah        |    |   | Troubling&displacement |
| AL-Chenzi     | ×  |   | Troubling&displacement |
| AL-Tmar       | ×  |   | Troubling&displacement |
| AL-Nsar       |    |   |                        |
| AL-Greeg      |    |   | Troubling&displacement |
| AL-Wseta      |    |   | Troubling&displacement |
| AL-Shreaba    |    |   | Troubling&displacement |
| AL-Salam      |    |   | Troubling&displacement |
| AL-Mhyat      |    |   | Troubling&displacement |
| AL-kramsha    | ×  |   | Burning                |
| AL-Athbah     |    |   | Troubling&displacement |
| AL-Shnana     |    |   | Troubling&displacement |
| Bet-Wafi      |    |   | Troubling&displacement |
| Abu-shloog    |    |   | Troubling&displacement |
| AL-Gmeag      |    |   | Troubling&displacement |
| Abu-Wawi      |    |   | Troubling&displacement |
| AL-Zrgan      |    |   | Troubling&displacement |
| AL-Greab      |    |   | Troubling&displacement |
| AL-Kheet      |    |   | Troubling&displacement |
| AL-Mashab     |    |   | Troubling&displacement |
| AL-Athemeah   |    |   | Troubling&displacement |
| ALNasranyah   |    |   | Troubling&displacement |
| AL-Mesrah     |    |   | Troubling&displacement |
| Hmeyat        |    |   | Troubling&displacement |
| Abu-Mahamar   |    |   | Troubling&displacement |
| AL-Gttrah     |    |   |                        |
| AL-Lessan     |    |   | Troubling&displacement |
| ABO-Meleeh    |    |   | Troubling&displacement |
| Menasfea      | ×  |   | Troubling&displacement |
| Al-khewrea 1  |    |   |                        |
| AL-Khewrea(2) | ×  |   | Troubling&displacement |
| Hereer        |    |   | Troubling              |
|               | 30 | 4 |                        |

Table (3 - 5) Population including: - Total No. of houses, Houses Units of Reeds (a Cage or Surifa) and total No. of Families in these Houses in Basrah marshland villages.

|                     |               | Poj                | Population      |                  |  |
|---------------------|---------------|--------------------|-----------------|------------------|--|
| Name of village     | No. of Houses | No. of reed houses | No. of Families | Total population |  |
| AI-Shaganba         | 700           | 2850               | 2150            | 6450             |  |
| AL-Harah            | 50            | 120                | 70              | 450              |  |
| AL- Sekhrecha       | 286           | 115                | 540             | 2200             |  |
| Alhemean&suraifea   | 120           | 70                 | 375             | 2500             |  |
| Beat Eueth          | 350           | 1200               | 700             | 3500             |  |
| Kubebeah            | 120           | 60                 | 350             | 1750             |  |
| Rufea               | 45            | 60                 | 120             | 600              |  |
| AL-Hedamea          | 100           | 100                | 150             | 950              |  |
| Gehenem             | 40            | 40                 | 85              | 640              |  |
| AL-Seeb /Abu-Musaad | 45            | 3                  | 60              | 750              |  |
| Ebad&Selman         | 140           | 140                | 400             | 4000             |  |
| AL-Nekhelat         | 90            | 25                 | 275             | 1150             |  |
| Abo-Auaren          | 75            | 15                 | 225             | 1500             |  |
| AL-alweah           | 300           | 120                | 600             | 5000             |  |
| Muzah               | 400           | 100                | 1200            | 3600             |  |
| Shelhat Kebashi     | 250           | 25                 | 750             | 2000             |  |
| Khesat              | 120           | 120                | 270             | 1350             |  |
| Kheat               | 50            | 15                 | 150             | 600              |  |
| Nehr Basha          | 600           | 50                 | 1800            | 4000             |  |
| Shelhat Ugab        | 250           | 75                 | 750             | 3250             |  |
| Albo-helwea         | 40            |                    | 85              | 375              |  |
| Albo-Gezlan         | 70            |                    | 120             | 720              |  |
| AL-Nusaery          | 450           | 160                | 665             | 4655             |  |
| AL-Sudan            | 170           |                    | 320             | 2240             |  |
| AL-Ebareh           | 200           |                    | 336             | 1680             |  |
| Chenaneh            | 330           |                    | 400             | 2800             |  |
| Gelal               | 1200          | 350                | 2000            | 15000            |  |
| AlBO-Sulem          | 100           | 100                | 250             | 1250             |  |
| Nahr Saleh          | 120           | 120                | 300             | 1500             |  |
| Shuteat             | 100           | 100                | 300             | 1200             |  |
| AL-Eli              | 100           |                    | 280             | 1820             |  |
| Hag saad            | 47            |                    | 190             | 760              |  |
| Weheed              | 65            |                    | 170             | 850              |  |
| Shahein             | 65            |                    | 115             | 575              |  |
| Geabneh             | 250           | 150                | 450             | 3500             |  |
| Um-Sheweach         | 1250          | 300                | 2500            | 12500            |  |
| Turabeh             | 150           | 80                 | 400             | 2400             |  |
| Gelaa               | 25            | 140                | 65              | 450              |  |
| Surah               | 95            | 95                 | 350             | 1300             |  |
| Tewanes             | 65            | 65                 | 225             | 1100             |  |
| Subeat&Helwa        | 100           | 100                | 350             | 1550             |  |
| Khenzery            | 120           | 120                | 200             | 1500             |  |

| Bedreah       | 90     | 90    | 260    | 1100    |
|---------------|--------|-------|--------|---------|
| AL-Derweza    | 26     | 10    | 45     | 350     |
| AL-Rumealah   | 22     |       | 36     | 200     |
| AL-Abrah      | 150    | 30    | 450    | 1250    |
| AL-Salem      | 150    |       | 300    | 850     |
| AL-Buktayeb   | 200    |       | 270    | 2250    |
| Bahlah        | 1900   |       | 2900   | 9000    |
| AL-Chenzi     | 220    |       | 250    | 1950    |
| AL-Tmar       | 400    |       | 450    | 4000    |
| AL-Nsar       | 600    | 200   | 950    | 7500    |
| AL-Greeg      | 80     |       | 120    | 840     |
| AL-Wseta      | 25     | 10    | 33     | 125     |
| AL-Shreaba    | 70     | 25    | 100    | 850     |
| AL-Salam      | 100    | 15    | 180    | 1260    |
| AL-Mhyat      | 115    | 70    | 163    | 1145    |
| AL-kramsha    | 150    |       | 350    | 1500    |
| AL-Athbah     | 500    |       | 1200   | 5000    |
| AL-Shnana     | 400    | 100   | 750    | 3750    |
| Bet-Wafi      | 350    | 100   | 500    | 3000    |
| Abu-shloog    | 250    |       | 360    | 2860    |
| AL-Gmeag      | 350    | 300   | 500    | 2500    |
| Abu-Wawi      | 250    | 60    | 350    | 2400    |
| AL-Zrgan      | 45     | 45    | 60     | 300     |
| AL-Greab      | 25     | 5     | 61     | 366     |
| AL-Kheet      | 85     | 20    | 180    | 1360    |
| AL-Mashab     | 70     | 15    | 120    | 720     |
| AL-Athemeah   | 32     | 4     | 63     | 378     |
| ALNasranyah   | 23     | 7     | 37     | 252     |
| AL-Mesrah     | 40     | 8     | 78     | 420     |
| Hmeyat        | 45     | 10    | 87     | 525     |
| Abu-Mahamar   | 45     | 20    | 93     | 468     |
| AL-Gttrah     | 20     | 20    | 20     | 100     |
| AL-Lessan     | 25     |       | 32     | 224     |
| ABO-Meleeh    | 115    | 80    | 130    | 700     |
| Menasfea      | 35     | 35    | 45     | 315     |
| Al-khewrea 1  | 325    | 100   | 850    | 4750    |
| AL-Khewrea(2) | 77     | 120   | 200    | 1900    |
| Hereer        | 75     |       | 120    | 600     |
| Total         | 16,723 | 8,682 | 33,784 | 173,023 |

Table (3 - 6)Population in Basrah Governorate that Left their villages after 1993, returned up to 2006, newly resided (not original inhabitant) in villages.

| Name of village     | Population left after 1993 | Population returned to 2006 | New residents (not   |
|---------------------|----------------------------|-----------------------------|----------------------|
|                     | _                          | _                           | original inhabitant) |
| AI-Shaganba         | 5800                       | 6450                        |                      |
| AL-Harah            | 280                        | 450                         |                      |
| AL- Sekhrecha       |                            |                             | 40                   |
| Alhemean&suraifea   |                            |                             |                      |
| Beat Eueth          | 5000                       | 3000                        |                      |
| Kubebeah            | 1200                       | 1750                        |                      |
| Rufea               | 400                        | 600                         |                      |
| AL-Hedamea          |                            |                             |                      |
| Gehenem             | 350                        | 640                         |                      |
| AL-Seeb /Abu-Musaad |                            |                             |                      |
| Ebad&Selman         |                            |                             |                      |
| AL-Nekhelat         |                            |                             |                      |
| Abo-Auaren          | 800                        | 1500                        |                      |
| AL-alweah           | 7000                       | 5000                        |                      |
| Muzah               |                            |                             |                      |
| Shelhat Kebashi     |                            |                             | 100                  |
| Khesat              |                            |                             | 100                  |
| Kheat               |                            |                             |                      |
| Nehr Basha          |                            |                             | 400                  |
| Shelhat Ugab        |                            |                             |                      |
| Albo-helwea         |                            |                             |                      |
| Albo-Gezlan         |                            |                             |                      |
| AL-Nusaery          |                            |                             |                      |
| AL-Sudan            |                            |                             |                      |
| AL-Ebareh           |                            |                             |                      |
| Chenaneh            |                            |                             | 50                   |
| Gelal               |                            |                             |                      |
| AlBO-Sulem          |                            |                             |                      |
| Nahr Saleh          |                            |                             |                      |
| Shuteat             | 500                        | 750                         | 450                  |
| AL-Eli              |                            |                             |                      |
| Hag saad            |                            |                             |                      |
| Weheed              |                            |                             |                      |
| Shahein             |                            |                             |                      |
| Geabneh             | 2200                       | 3500                        |                      |
| Um-Sheweach         | 1000                       | 1650                        |                      |
| Turabeh             | 500                        | 1250                        |                      |
| Gelaa               | 1000                       | 450                         |                      |
| Surah               |                            |                             |                      |
| Tewanes             |                            |                             |                      |
| Subeat&Helwa        |                            |                             |                      |
| Khenzery            |                            |                             |                      |
| Bedreah             |                            |                             |                      |
| AL-Derweza          |                            |                             |                      |

| AL-Rumealah   |        |        |       |
|---------------|--------|--------|-------|
| AL-Abrah      | 2500   | 1250   |       |
| AL-Salem      | 160    | 350    |       |
| AL-Buktayeb   | 1500   |        |       |
| Bahlah        | 2000   | 3000   |       |
| AL-Chenzi     | 800    | 1950   |       |
| AL-Tmar       | 2500   | 4000   |       |
| AL-Nsar       |        |        |       |
| AL-Greeg      |        |        |       |
| AL-Wseta      | 500    |        |       |
| AL-Shreaba    |        |        |       |
| AL-Salam      |        |        |       |
| AL-Mhyat      |        |        |       |
| AL-kramsha    |        |        |       |
| AL-Athbah     |        |        |       |
| AL-Shnana     |        |        |       |
| Bet-Wafi      |        |        |       |
| Abu-shloog    |        |        |       |
| AL-Gmeag      |        |        |       |
| Abu-Wawi      |        |        |       |
| AL-Zrgan      |        |        |       |
| AL-Greab      |        |        |       |
| AL-Kheet      |        |        | 600   |
| AL-Mashab     |        |        |       |
| AL-Athemeah   |        |        |       |
| ALNasranyah   |        |        | 50    |
| AL-Mesrah     |        |        |       |
| Hmeyat        |        |        |       |
| Abu-Mahamar   |        |        |       |
| AL-Gttrah     |        |        | 100   |
| AL-Lessan     |        |        |       |
| ABO-Meleeh    |        |        |       |
| Menasfea      | 850    |        | 315   |
| Al-khewrea 1  |        |        | 1500  |
| AL-Khewrea(2) |        |        | 1900  |
| Hereer        |        |        |       |
| Total         | 36,840 | 37,540 | 5,605 |

Table (3 - 7) Percentage of livelihood Activities for people in Basrah marshland villages.

|                     |             |         | livelil   | nood Activition          | es       |              |
|---------------------|-------------|---------|-----------|--------------------------|----------|--------------|
| Name of village     | Agriculture | Fishing | Livestock | Crafts &Local industries | Commerce | Others       |
| AI-Shaganba         | 10          | 100     | 100       |                          |          | 10 employers |
| AL-Harah            | 100         | 100     | 100       |                          |          | 10 employers |
| AL- Sekhrecha       | 25          |         | 10        |                          |          | 10 employers |
| Alhemean&suraifea   | 100         | 30      | 100       |                          |          | 10 employers |
| Beat Eueth          | 40          | 100     | 100       |                          |          | 10 employers |
| Kubebeah            | 100         | 50      | 100       |                          |          |              |
| Rufea               | 100         | 10      | 100       |                          |          | 5 employers  |
| AL-Hedamea          | 100         | 25      | 80        |                          |          |              |
| Gehenem             | 100         | 10      | 100       |                          |          | 10 employers |
| AL-Seeb /Abu-Musaad | 30          |         | 100       |                          |          | 10 employers |
| Ebad&Selman         | 100         | 60      | 100       |                          |          | 25           |
| AL-Nekhelat         | 100         |         | 100       |                          |          | 25           |
| Abo-Auaren          | 100         |         | 50        |                          |          | 10 employers |
| AL-alweah           | 100         | 50      | 100       |                          |          | 5 employers  |
| Muzah               | 100         | 25      | 50        | 10                       |          | 10 employers |
| Shelhat Kebashi     | 100         | 50      | 100       |                          |          | 5 employers  |
| Khesat              | 50          |         | 100       |                          |          | 10           |
| Kheat               | 100         |         | 100       |                          |          | 15 employers |
| Nehr Basha          | 15          | 5       | 10        | 2                        |          | 5 employers  |
| Shelhat Ugab        | 75          | 15      | 100       | 3                        |          | 5 employers  |
| Albo-helwea         | 50          | 15      | 80        | 30                       |          | 10 employers |
| Albo-Gezlan         | 80          | 25      | 90        | 20                       |          | 10 employers |
| AL-Nusaery          |             | 10      | 50        | 30                       | 10       | 50           |
| AL-Sudan            | 10          | 5       | 2         | 70                       |          | 5 employers  |
| AL-Ebareh           | 25          | 10      | 90        | 5                        |          | 7 employers  |
| Chenaneh            | 25          |         | 15        |                          |          | 5 employers  |
| Gelal               | 10          | 5       | 50        | 70                       |          |              |
| AlBO-Sulem          | 100         | 50      | 100       |                          |          | 5 employers  |
| Nahr Saleh          | 100         | 30      | 90        |                          |          |              |
| Shuteat             | 100         | 50      | 100       |                          |          | 8 employers  |
| AL-Eli              | 10          | 20      | 70        | 75                       |          | 9 employers  |
| Hag saad            | 25          |         | 90        | 20                       |          | 2 employers  |
| Weheed              | 100         | 15      | 75        | 25                       |          | 2 employers  |
| Shahein             | 80          | 50      | 80        | 90                       |          | 5 employers  |
| Geabneh             | 100         | 100     | 100       |                          |          | 4 employers  |
| Um-Sheweach         | 20          | 5       | 10        | 25                       |          | 5 employers  |
| Turabeh             | 100         |         | 100       |                          | 4-       | 6 employers  |
| Gelaa               | 100         | 20      | 100       | 400                      | 45       |              |
| Surah               | 2-          | 20      | 75        | 100                      |          | 2 employers  |
| Tewanes             | 25          | 10      | 75        | 400                      |          |              |
| Subeat&Helwa        |             | 25      | 100       | 100                      |          |              |
| Khenzery            | 25          | 15      | 100       | 100                      |          | 2 employers  |
| Bedreah             |             | 100     | 100       | 100                      |          | 5 employers  |
| AL-Derweza          | 100         |         | 100       |                          |          | 5 employers  |
| AL-Rumealah         | 100         |         | 100       |                          |          |              |

| AL-Abrah      |       | 5     | 100   |      |      | 5 employers  |
|---------------|-------|-------|-------|------|------|--------------|
| AL-Salem      | 100   |       | 70    |      |      | 7 employers  |
| AL-Buktayeb   | 100   |       | 80    |      |      | 5 employers  |
| Bahlah        | 100   |       | 50    | 20   |      | 5 employers  |
| AL-Chenzi     | 80    | 15    | 80    |      |      | 10 employers |
| AL-Tmar       | 40    | 20    | 30    |      | 5    | 5 employers  |
| AL-Nsar       | 20    | 80    | 100   |      |      |              |
| AL-Greeg      | 100   |       | 20    |      |      |              |
| AL-Wseta      | 100   | 30    | 100   |      |      | 5 employers  |
| AL-Shreaba    |       | 40    | 100   |      |      | 20           |
| AL-Salam      |       | 20    | 100   | 5    | 10   |              |
| AL-Mhyat      |       | 50    | 100   | 70   |      |              |
| AL-kramsha    |       | 20    | 100   | 50   | 25   | 5            |
| AL-Athbah     |       | 50    | 95    | 25   |      | 7 employers  |
| AL-Shnana     | 50    | 50    | 100   | 40   |      | 5 employers  |
| Bet-Wafi      | 10    | 50    | 80    | 50   |      | 10           |
| Abu-shloog    |       | 50    | 80    | 10   |      |              |
| AL-Gmeag      |       | 70    | 90    |      |      | 5 employers  |
| Abu-Wawi      |       | 90    | 100   | 5    | 5    | 5            |
| AL-Zrgan      | 50    | 25    | 80    | 10   |      | 10 employers |
| AL-Greab      | 100   | 70    | 100   | 20   |      | 10           |
| AL-Kheet      | 60    | 30    | 90    | 40   |      | 5 employers  |
| AL-Mashab     | 100   | 70    | 100   | 20   |      | 3            |
| AL-Athemeah   | 100   | 50    | 100   | 10   |      | 5 employers  |
| ALNasranyah   | 100   | 50    | 100   | 10   |      |              |
| AL-Mesrah     | 100   | 50    | 100   | 20   |      | 2            |
| Hmeyat        | 100   | 50    | 100   | 20   |      |              |
| Abu-Mahamar   | 100   | 70    | 100   | 20   |      |              |
| AL-Gttrah     |       |       | 100   |      | 100  |              |
| AL-Lessan     | 100   | 50    | 100   |      |      |              |
| ABO-Meleeh    | 100   | 50    | 100   | 40   |      |              |
| Menasfea      |       | 40    | 100   | 80   | 100  | 10           |
| Al-khewrea 1  | 30    | 20    | 100   |      |      |              |
| AL-Khewrea(2) |       | 30    | 100   |      |      | 5            |
| Hereer        | 20    | 50    | 70    | 40   |      | 10 employers |
| Rate          | 57.37 | 31.68 | 84.46 | 18.5 | 3.75 | 6.07         |

Table (3 - 8) Annul Agricultural production (ton/year) of Marshland villages in Basrah Governorate

|                          |          |       | Whe          | at           | Date     | oc .  | Pear (Na     | ahk)  | Leaves Pr       | oducts     |
|--------------------------|----------|-------|--------------|--------------|----------|-------|--------------|-------|-----------------|------------|
| Name of village          | Rice     | )     | VV IIC       | aı           | Date     | 23    | Tear (Pasis) |       | neuves 11 oudes |            |
|                          | Cropped  | Prod. | Cropped      | Prod.        | Cropped  | Prod. | Cropped      | Prod. | Cropped         | Prod.      |
|                          | area     | (ton) | area         | (ton)        | area     | (ton) | area         | (ton) | area            | (ton)      |
|                          | (donums) |       | (donums)     |              | (donums) |       | (donums)     |       | (donums)        |            |
| AI-Shaganba              | 100      | 50    |              |              |          |       |              |       |                 |            |
| AL-Harah                 |          |       | 2500         | 1250         |          |       |              |       |                 |            |
| AL- Sekhrecha            |          |       | 40           | 12           |          |       |              |       |                 |            |
| Alhemean&sura            |          |       |              |              |          |       |              |       |                 |            |
| ifea                     |          |       | 3000         | 900          |          |       |              |       |                 |            |
| Beat Eueth               |          |       | 2000         | 1000         |          |       |              |       |                 |            |
| Kubebeah                 | 250      | 125   | 2000         | 1000         |          |       |              |       |                 |            |
| Rufea                    |          |       | 1500         | 750          |          |       |              |       |                 |            |
| AL-Hedamea               |          |       | 600          | 180          |          |       |              |       |                 |            |
| Gehenem                  |          |       | 600          | 300          |          |       |              |       |                 |            |
| AL-Seeb /Abu-            |          |       |              |              |          |       |              |       |                 |            |
| Musaad                   |          |       |              |              | 20       | 10    |              |       | 50              | 50         |
| Ebad&Selman              |          |       | 4000         | 2000         |          |       |              |       |                 |            |
| AL-Nekhelat              |          |       | 500          | 150          |          |       |              |       |                 |            |
| Abo-Auaren               |          |       | 400          | 120          | 1        | 0.5   |              |       | <b>600</b>      | 600        |
| AL-alweah                |          |       | 2000         | 1000         |          |       |              |       | 600             | 600        |
| Muzah                    |          |       | 1500         | 500          |          |       |              |       | 500             | 500        |
| Shelhat Kebashi          |          |       | 1500         | 750          | 15       | 7.5   |              |       |                 |            |
| Khesat                   |          |       | 1600         | 480          |          |       |              |       |                 |            |
| Kheat                    |          |       | 550          | 275          | 10       | 5     |              |       |                 |            |
| Nehr Basha               |          |       | 1500         | 750          | 15       | 7.5   |              |       | 200             | 100        |
| Shelhat Ugab             |          |       | 200          | 100          | 50       | 25    |              |       | 200             | 100        |
| Albo-helwea              |          |       |              |              | 50       | 25    |              |       | 50              | 75<br>525  |
| Albo-Gezlan              |          |       |              |              | 1500     | 1125  |              |       | 350             | 525        |
| AL-Nusaery               |          |       |              |              |          |       |              |       | 20              | 4.5        |
| AL-Sudan                 |          |       | 450          |              |          |       |              |       | 30              | 45         |
| AL-Ebareh                |          |       | 150          | 75           |          | -     |              |       | _               |            |
| Chenaneh                 |          |       |              |              | 4        | 2     |              |       | 5               | 7.5        |
| Gelal                    |          |       | 2000         | 1500         |          |       |              |       | 50              | 75         |
| AlBO-Sulem<br>Nahr Saleh |          |       | 3000<br>1800 | 1500<br>1000 |          |       |              |       | 200<br>200      | 300<br>300 |
|                          |          |       |              | 300          |          |       |              |       | 1000            | 1500       |
| Shuteat<br>AL-Eli        |          |       | 600          | 300          |          |       |              |       | 4.0             | 1500       |
|                          |          |       | 30           | 15           |          |       |              |       | 10              |            |
| Hag saad<br>Weheed       |          |       | 1000         | 500          |          |       |              |       | 10              | 10         |
| Shahein                  |          |       | 15           | 200          | 50       | 25    |              |       |                 | 22.5       |
| Geabneh                  | 500      | 250   | 700          | 350          | 50       | 45    |              |       |                 | 44.5       |
| Um-Sheweach              | 500      | 450   | 800          | 400          | 100      | 50    |              |       |                 |            |
| Turabeh                  |          |       | 10000        | 5000         | 50       | 25    |              |       |                 |            |
| Gelaa                    |          |       | 10000        | 2000         | 10       | 5     |              |       | 300             | 450        |
| Surah                    |          |       |              |              | 10       | 3     |              |       | 300             | 730        |
|                          |          |       |              |              | 120      | 60    |              |       | 20              | 20         |
| Tewanes Subeat&Helwa     |          |       |              |              | 120      | UU    |              |       | 20              | 20         |
|                          |          |       |              |              |          |       |              |       |                 |            |
| Khenzery                 |          |       |              |              |          |       |              |       |                 |            |
| Bedreah                  |          |       |              |              | 70       | 25    |              |       | 40              | 20         |
| AL-Derweza               |          |       |              |              | 70       | 35    |              |       | 40              | 20         |

| AL-Rumealah   |     |     |      |        | 50   | 25     |     |      | 30  | 30   |
|---------------|-----|-----|------|--------|------|--------|-----|------|-----|------|
| AL-Abrah      |     |     |      |        |      |        |     |      |     |      |
| AL-Salem      |     |     |      |        | 95   | 65     |     |      | 30  | 30   |
| AL-Buktayeb   |     |     |      |        | 50   | 75     | 50  | 75   | 50  | 75   |
| Bahlah        |     |     | 100  | 50     | 500  | 250    |     |      | 100 | 50   |
| AL-Chenzi     |     |     |      |        | 150  | 75     |     |      | 500 | 375  |
| AL-Tmar       |     |     |      |        | 250  | 125    |     |      | 100 | 50   |
| AL-Nsar       |     |     | 200  | 100    |      |        |     |      | 200 | 100  |
| AL-Greeg      |     |     | 600  | 300    |      |        |     |      | 600 | 300  |
| AL-Wseta      |     |     |      |        |      |        |     |      | 100 | 50   |
| AL-Shreaba    |     |     |      |        |      |        |     |      |     |      |
| AL-Salam      |     |     |      |        |      |        |     |      |     |      |
| AL-Mhyat      |     |     |      |        |      |        |     |      |     |      |
| AL-kramsha    |     |     |      |        |      |        |     |      |     |      |
| AL-Athbah     |     |     |      |        |      |        |     |      |     |      |
| AL-Shnana     |     |     | 1200 | 600    | 400  | 100    |     |      |     |      |
| Bet-Wafi      |     |     | 1000 | 500    |      |        |     |      |     |      |
| Abu-shloog    |     |     |      |        |      |        |     |      |     |      |
| AL-Gmeag      |     |     |      |        |      |        |     |      |     |      |
| Abu-Wawi      |     |     |      |        |      |        |     |      |     |      |
| AL-Zrgan      |     |     | 300  | 150    |      |        |     |      | 50  | 75   |
| AL-Greab      |     |     |      |        | 50   | 25     | 50  | 100  | 50  | 75   |
| AL-Kheet      |     |     |      |        | 100  | 50     | 100 | 300  | 100 | 150  |
| AL-Mashab     |     |     |      |        | 100  | 50     | 100 | 200  | 100 | 150  |
| AL-Athemeah   |     |     |      |        | 35   | 17     | 30  | 60   | 40  | 80   |
| ALNasranyah   |     |     |      |        | 40   | 30     | 40  | 80   | 40  | 60   |
| AL-Mesrah     |     |     |      |        | 120  | 90     | 120 | 240  | 120 | 180  |
| Hmeyat        |     |     |      |        | 100  | 50     | 100 | 200  | 150 | 225  |
| Abu-Mahamar   |     |     |      |        | 100  | 100    | 100 | 200  | 150 | 225  |
| AL-Gttrah     |     |     |      |        |      |        |     |      |     |      |
| AL-Lessan     |     |     |      |        | 40   | 20     | 40  | 30   | 40  | 30   |
| ABO-Meleeh    |     |     |      |        | 30   | 30     | 30  | 30   | 30  | 30   |
| Menasfea      |     |     |      |        |      |        |     |      |     |      |
| Al-khewrea 1  |     |     |      |        | 150  | 150    |     |      | 150 | 225  |
| AL-Khewrea(2) |     |     |      |        |      |        |     |      |     |      |
| Hereer        |     |     |      |        | 30   | 30     | 30  | 30   | 30  | 30   |
| Total         | 850 | 425 |      | 22,342 | 4405 | 2739.5 |     | 1545 |     | 7210 |

Table (3 - 9) Livestock Reared in Marshes & Marsh Outskirt in Basrah marshland villages.

|                     | Quantity & | kKind of Livestock Rea | red   |
|---------------------|------------|------------------------|-------|
| Name of village     | Buffaloes  | cows                   | Sheep |
| AI-Shaganba         | 25000      | 15000                  |       |
| AL-Harah            | 500        | 750                    | 1500  |
| AL- Sekhrecha       |            | 15                     | 500   |
| Alhemean&suraifea   | 60         | 500                    | 1100  |
| Beat Eueth          | 8000       | 15000                  |       |
| Kubebeah            | 3000       | 1000                   | 500   |
| Rufea               | 10000      | 15000                  |       |
| AL-Hedamea          | 60         | 150                    | 850   |
| Gehenem             | 400        | 600                    | 350   |
| AL-Seeb /Abu-Musaad |            | 100                    | 200   |
| Ebad&Selman         |            | 500                    | 1250  |
| AL-Nekhelat         |            | 300                    | 500   |
| Abo-Auaren          |            | 200                    | 675   |
| AL-alweah           |            | 1200                   | 15000 |
| Muzah               |            | 100                    | 300   |
| Shelhat Kebashi     | 500        | 750                    | 10    |
| Khesat              | 250        | 500                    | 1000  |
| Kheat               |            | 150                    | 1350  |
| Nehr Basha          |            | 50                     | 1000  |
| Shelhat Ugab        | 40         | 250                    | 300   |
| Albo-helwea         | 10         | 100                    | 300   |
| Albo-Gezlan         |            | 230                    | 150   |
| AL-Nusaery          |            | 230                    | 350   |
| AL-Sudan            |            | 60                     | 220   |
| AL-Ebareh           |            | 500                    | 130   |
| Chenaneh            |            | 150                    | 50    |
| Gelal               | 20         | 150                    | 50    |
| AlBO-Sulem          | 500        | 400                    | 750   |
| Nahr Saleh          | 150        | 850                    | 1200  |
| Shuteat             | 1500       | 1250                   | 500   |
| AL-Eli              | 1500       | 120                    | 250   |
| Hag saad            |            | 100                    | 30    |
| Weheed              |            | 150                    | 300   |
| Shahein             |            | 150                    | 200   |
| Geabneh             | 1200       | 2500                   | 200   |
| Um-Sheweach         | 750        | 3250                   | 250   |
| Turabeh             | 150        | 2100                   | 650   |
| Gelaa               | 25         | 500                    | 100   |
| Surah               | 1000       | 2000                   | 100   |
| Tewanes             | 1000       | 350                    | 40    |
| Subeat&Helwa        | 500        | 1000                   | 40    |
|                     | 15000      | 1500                   |       |
| Khenzery            |            |                        |       |
| Bedreah             | 10000      | 300                    | 100   |
| AL-Derweza          |            | 180                    | 100   |
| AL-Rumealah         | (#A)       | 150                    |       |
| AL-Abrah            | 650        | 350                    |       |
| AL-Salem            |            | 170                    | 120   |
| AL-Buktayeb         | 15         | 150                    | 400   |

| Bahlah        | 100     | 750    | 2000   |
|---------------|---------|--------|--------|
| AL-Chenzi     |         | 500    | 350    |
| AL-Tmar       |         | 200    | 1500   |
| AL-Nsar       | 1600    | 2450   | 100    |
| AL-Greeg      |         | 50     | 2500   |
| AL-Wseta      | 250     | 75     |        |
| AL-Shreaba    | 350     | 150    |        |
| AL-Salam      | 1500    | 400    | 1750   |
| AL-Mhyat      | 250     | 70     |        |
| AL-kramsha    | 3000    | 500    |        |
| AL-Athbah     | 10000   | 4000   |        |
| AL-Shnana     | 500     | 700    | 500    |
| Bet-Wafi      | 1500    | 350    |        |
| Abu-shloog    | 500     | 300    | 50     |
| AL-Gmeag      | 5250    | 1500   |        |
| Abu-Wawi      | 5000    | 1500   |        |
| AL-Zrgan      | 400     | 80     |        |
| AL-Greab      | 250     | 120    |        |
| AL-Kheet      | 120     | 230    | 150    |
| AL-Mashab     | 75      | 220    |        |
| AL-Athemeah   |         | 150    | 350    |
| ALNasranyah   | 700     | 1200   | 500    |
| AL-Mesrah     | 150     | 650    | 1370   |
| Hmeyat        | 500     | 750    |        |
| Abu-Mahamar   |         | 90     | 3000   |
| AL-Gttrah     | 150     | 25     |        |
| AL-Lessan     |         | 50     |        |
| ABO-Meleeh    | 300     | 650    |        |
| Menasfea      | 500     | 150    |        |
| Al-khewrea 1  | 2500    | 1900   | 350    |
| AL-Khewrea(2) | 750     | 250    | 15     |
| Hereer        | 400     | 600    | 750    |
| Total         | 115,875 | 91,665 | 47,540 |

 $Table\ (3\ \hbox{-}\ 10)\ Drinking\ Water\ Sources\ in\ Basrah\ marshland\ villages.$ 

|                     |               |         | Dr     | inking W    | ater Source     | es     |          |
|---------------------|---------------|---------|--------|-------------|-----------------|--------|----------|
| Name of village     | Pipelin<br>es | H / Day | Tanker | per<br>Week | Marsh/<br>River | Others | Cost     |
| AI-Shaganba         |               |         |        |             | ×               |        |          |
| AL-Harah            |               |         |        |             |                 | RO     | 25       |
| AL- Sekhrecha       |               |         | ×      | Twice       |                 |        | 25       |
| Alhemean&suraifea   | ×             | 5 hours |        |             |                 | RO     | 25       |
| Beat Eueth          |               |         |        |             | ×               |        |          |
| Kubebeah            |               |         |        |             |                 | RO     | 50       |
| Rufea               |               |         |        |             | ×               |        |          |
| AL-Hedamea          |               |         |        |             |                 | RO     | 10       |
| Gehenem             |               |         |        |             | ×               |        |          |
| AL-Seeb /Abu-Musaad | ×             | 5 hours |        |             |                 | RO     | 25       |
| Ebad&Selman         | ×             | 5 hours |        |             |                 | RO     | 25       |
| AL-Nekhelat         | ×             | 5 hours |        |             |                 | RO     | 10       |
| Abo-Auaren          | 1             |         |        |             |                 | RO     | 35       |
| AL-alweah           | ×             | 5 hours |        |             |                 | 110    |          |
| Muzah               |               | - HOULD |        |             |                 | RO     | 10       |
| Shelhat Kebashi     |               |         |        |             |                 | RO     | 25       |
| Khesat              |               |         |        |             |                 | RO     | 25       |
| Kheat               |               |         |        |             |                 | RO     | 15       |
| Nehr Basha          |               |         |        |             |                 | RO     | 10       |
| Shelhat Ugab        |               |         |        |             |                 | RO     | 10       |
| Albo-helwea         |               |         |        |             |                 | RO     | 10       |
| Albo-Gezlan         |               |         |        |             |                 | RO     | 10       |
| AL-Nusaery          |               |         |        |             |                 | RO     | 10       |
| AL-Nusaery AL-Sudan |               |         |        |             |                 | RO     | 10       |
| AL-Ebareh           |               |         |        |             |                 | RO     | 10       |
| Chenaneh            |               |         |        |             |                 | RO     | 10       |
|                     |               |         |        |             |                 |        | 10       |
| Gelal<br>AlBO-Sulem |               |         |        |             |                 | RO     | 25       |
| Nahr Saleh          |               |         |        |             |                 | RO     | 25<br>25 |
|                     |               |         |        |             |                 | RO     |          |
| Shuteat             |               |         |        |             |                 | RO     | 25       |
| AL-Eli              |               |         |        |             |                 | RO     | 10       |
| Hag saad            |               |         |        |             |                 | RO     | 10       |
| Weheed              |               |         |        |             |                 | RO     | 10       |
| Shahein             |               |         |        |             |                 | RO     | 25       |
| Geabneh             |               |         |        | m ·         | ×               |        | •        |
| Um-Sheweach         |               |         | ×      | Twice       |                 |        | 6        |
| Turabeh             |               |         | ×      | Twice       |                 |        | 25       |
| Gelaa               |               |         |        |             |                 | RO     | 25       |
| Surah               |               |         |        |             |                 | RO     | 25       |
| Tewanes             |               |         |        |             |                 | RO     | 25       |
| Subeat&Helwa        |               |         |        |             |                 | RO     | 25       |
| Khenzery            |               |         |        |             |                 | RO     | 25       |
| Bedreah             |               |         |        |             |                 | RO     | 25       |

| AL-Derweza    |   | ×  | 3Times  |   |    | 15 |
|---------------|---|----|---------|---|----|----|
| AL-Rumealah   |   |    |         |   | RO | 15 |
| AL-Abrah      |   | ×  | Twice   |   |    | 10 |
| AL-Salem      |   | ×  | 3 Times |   |    | 10 |
| AL-Buktayeb   |   | ×  | 3 Times |   |    | 25 |
| Bahlah        |   |    |         |   | RO | 10 |
| AL-Chenzi     |   | ×  | Twice   |   |    | 10 |
| AL-Tmar       |   | ×  | 3 Times |   |    | 10 |
| AL-Nsar       |   |    |         |   | RO | 25 |
| AL-Greeg      |   |    |         |   | RO | 10 |
| AL-Wseta      |   |    |         |   | RO | 25 |
| AL-Shreaba    |   | ×  | Twice   |   |    | 10 |
| AL-Salam      |   |    |         |   | RO | 10 |
| AL-Mhyat      |   |    |         |   | RO | 10 |
| AL-kramsha    |   |    |         |   | RO | 20 |
| AL-Athbah     |   |    |         |   | RO | 10 |
| AL-Shnana     |   |    |         |   | RO | 10 |
| Bet-Wafi      |   |    |         |   | RO | 10 |
| Abu-shloog    |   |    |         |   | RO | 10 |
| AL-Gmeag      |   |    |         |   | RO | 10 |
| Abu-Wawi      |   |    |         |   | RO | 10 |
| AL-Zrgan      |   |    |         |   | RO | 10 |
| AL-Greab      |   |    |         |   | RO | 10 |
| AL-Kheet      |   |    |         |   | RO | 10 |
| AL-Mashab     |   |    |         |   | RO | 10 |
| AL-Athemeah   |   |    |         |   | RO | 10 |
| ALNasranyah   |   |    |         |   | RO | 10 |
| AL-Mesrah     |   |    |         |   | RO | 10 |
| Hmeyat        |   |    |         |   | RO | 10 |
| Abu-Mahamar   |   |    |         |   | RO | 10 |
| AL-Gttrah     |   |    |         |   | RO | 50 |
| AL-Lessan     |   |    |         |   | RO | 10 |
| ABO-Meleeh    |   |    |         |   | RO | 10 |
| Menasfea      |   |    |         |   | RO | 50 |
| Al-khewrea 1  |   | ×  | 4 Times |   |    | 10 |
| AL-Khewrea(2) |   | ×  | 4 Times |   |    | 25 |
| Hereer        |   |    |         |   | RO | 10 |
| Total         | 5 | 12 |         | 5 | 62 |    |

 $Table\ (3\ \hbox{-}\ 11)\ Water\ Sources\ For\ Washing\ \&\ Agriculture\ in\ Marshes\ of\ Basrah\ Governorate.$ 

|                     | Washing & AgricIture Water Sources |        |              |         |  |  |  |  |
|---------------------|------------------------------------|--------|--------------|---------|--|--|--|--|
| Name of village     | Pipelines                          | Tanker | Marsh /River | Otherss |  |  |  |  |
| AI-Shaganba         |                                    |        | ×            |         |  |  |  |  |
| AL-Harah            |                                    |        | ×            |         |  |  |  |  |
| AL- Sekhrecha       | ×                                  |        | ×            |         |  |  |  |  |
| Alhemean&suraifea   |                                    |        | ×            |         |  |  |  |  |
| Beat Eueth          |                                    |        | ×            |         |  |  |  |  |
| Kubebeah            |                                    |        | ×            |         |  |  |  |  |
| Rufea               |                                    |        | ×            |         |  |  |  |  |
| AL-Hedamea          |                                    |        | ×            |         |  |  |  |  |
| Gehenem             |                                    |        | ×            |         |  |  |  |  |
| AL-Seeb /Abu-Musaad |                                    |        | ×            |         |  |  |  |  |
| Ebad&Selman         | ×                                  |        | ×            |         |  |  |  |  |
| AL-Nekhelat         | ×                                  |        | ×            |         |  |  |  |  |
| Abo-Auaren          | _                                  |        | ×            |         |  |  |  |  |
| AL-alweah           | ×                                  |        | ×            |         |  |  |  |  |
| Muzah               | ×                                  |        | ×            |         |  |  |  |  |
| Shelhat Kebashi     | ×                                  |        | ×            |         |  |  |  |  |
| Khesat              | ×                                  |        | ×            |         |  |  |  |  |
| Kheat               | ×                                  |        | ×            |         |  |  |  |  |
| Nehr Basha          | ×                                  |        | ×            |         |  |  |  |  |
| Shelhat Ugab        | ×                                  |        | ×            |         |  |  |  |  |
| Albo-helwea         | ×                                  |        | ×            |         |  |  |  |  |
| Albo-Gezlan         | ×                                  |        | ×            |         |  |  |  |  |
| AL-Nusaery          | ×                                  |        | ×            |         |  |  |  |  |
| AL-Sudan            | ×                                  |        | ×            |         |  |  |  |  |
| AL-Ebareh           | ×                                  |        | ×            |         |  |  |  |  |
| Chenaneh            | ×                                  |        | ×            |         |  |  |  |  |
| Gelal               | ×                                  |        | ×            |         |  |  |  |  |
| AlBO-Sulem          | ×                                  |        | ×            |         |  |  |  |  |
| Nahr Saleh          | ×                                  |        | ×            |         |  |  |  |  |
| Shuteat             |                                    |        | ×            |         |  |  |  |  |
| AL-Eli              | ×                                  |        | ×            |         |  |  |  |  |
| Hag saad            | X                                  |        | ×            |         |  |  |  |  |
| Weheed              | ×                                  |        | ×            |         |  |  |  |  |
| Shahein             | ×                                  |        | ×            |         |  |  |  |  |
| Geabneh             |                                    |        | ×            |         |  |  |  |  |
| Um-Sheweach         | ×                                  |        | ×            |         |  |  |  |  |
| Turabeh             | ×                                  |        |              |         |  |  |  |  |
| Gelaa               |                                    |        | ×            |         |  |  |  |  |
| Surah               |                                    |        | ×            |         |  |  |  |  |
| Tewanes             |                                    |        | ×            |         |  |  |  |  |
| Subeat&Helwa        |                                    |        | ×            |         |  |  |  |  |
| Khenzery            |                                    |        | ×            |         |  |  |  |  |
| Bedreah             |                                    |        | ×            |         |  |  |  |  |
| AL-Derweza          | ×                                  |        | ×            |         |  |  |  |  |
| AL-Rumealah         | ×                                  |        | ×            |         |  |  |  |  |
| AL-Abrah            |                                    |        | ×            |         |  |  |  |  |

| AL-Salem      |    |   | ×  |   |
|---------------|----|---|----|---|
| AL-Buktayeb   |    |   | ×  |   |
| Bahlah        |    |   | ×  |   |
| AL-Chenzi     |    |   | ×  |   |
| AL-Tmar       |    |   | ×  |   |
| AL-Nsar       | ×  |   | ×  |   |
| AL-Greeg      |    |   | ×  |   |
| AL-Wseta      |    |   | ×  |   |
| AL-Shreaba    | ×  |   |    |   |
| AL-Salam      | ×  |   | ×  |   |
| AL-Mhyat      |    |   | ×  |   |
| AL-kramsha    |    |   | ×  |   |
| AL-Athbah     |    |   | ×  |   |
| AL-Shnana     | ×  |   | ×  |   |
| Bet-Wafi      |    |   | ×  |   |
| Abu-shloog    | ×  |   | ×  |   |
| AL-Gmeag      |    |   | ×  |   |
| Abu-Wawi      |    |   | ×  |   |
| AL-Zrgan      | ×  |   | ×  |   |
| AL-Greab      | ×  |   | ×  |   |
| AL-Kheet      | ×  |   | ×  |   |
| AL-Mashab     | ×  |   | ×  |   |
| AL-Athemeah   | ×  |   | ×  |   |
| ALNasranyah   | ×  |   | ×  |   |
| AL-Mesrah     | ×  |   | ×  |   |
| Hmeyat        | ×  |   | ×  |   |
| Abu-Mahamar   | ×  |   | ×  |   |
| AL-Gttrah     |    |   | ×  |   |
| AL-Lessan     | ×  |   | ×  |   |
| ABO-Meleeh    | ×  |   | ×  |   |
| Menasfea      |    |   | ×  |   |
| Al-khewrea 1  |    |   | ×  |   |
| AL-Khewrea(2) |    |   | ×  |   |
| Hereer        | ×  |   | ×  |   |
| Total         | 44 | 0 | 78 | 0 |

 $Table\ (3-12)\ Drinking\ Water\ Quantity\ \& Quality\ in\ Marshes\ Basrah\ Governorate.$ 

|                     | Qu       | antity     | Qı         | ıalaty       |
|---------------------|----------|------------|------------|--------------|
| Name of village     | Adequate | Inadequate | Acceptable | Unacceptable |
| AI-Shaganba         | ×        |            |            | ×            |
| AL-Harah            | ×        |            | ×          |              |
| AL- Sekhrecha       | ×        |            | ×          |              |
| Alhemean&suraifea   | ×        |            | ×          |              |
| Beat Eueth          | ×        |            |            | ×            |
| Kubebeah            | ×        |            | ×          |              |
| Rufea               | ×        |            | ×          |              |
| AL-Hedamea          | ×        |            | ×          |              |
| Gehenem             | ×        |            |            | ×            |
| AL-Seeb /Abu-Musaad | ×        |            | ×          |              |
| Ebad&Selman         | ×        |            | ×          |              |
| AL-Nekhelat         | ×        |            | ×          |              |
| Abo-Auaren          | ×        |            | ×          |              |
| AL-alweah           | ×        |            |            | ×            |
| Muzah               | ×        |            | ×          |              |
| Shelhat Kebashi     | ×        |            | ×          |              |
| Khesat              | ×        |            | ×          |              |
| Kheat               | ×        |            | ×          |              |
| Nehr Basha          | ×        |            | ×          |              |
| Shelhat Ugab        | ×        |            | ×          |              |
| Albo-helwea         | ×        |            | ×          |              |
| Albo-Gezlan         | ×        |            | ×          |              |
| AL-Nusaery          | ×        |            | ×          |              |
| AL-Sudan            | ×        |            | ×          |              |
| AL-Ebareh           | ×        |            | ×          |              |
| Chenaneh            | ×        |            | ×          |              |
| Gelal               | ×        |            | ×          |              |
| AlBO-Sulem          | ×        |            | ×          |              |
| Nahr Saleh          | ×        |            | ×          |              |
| Shuteat             | ×        |            | ×          |              |
| AL-Eli              | ×        |            | ×          |              |
| Hag saad            | ×        |            | ×          |              |
| Weheed              | ×        |            | ×          |              |
| Shahein             | ×        |            | ×          |              |
| Geabneh             | ×        |            |            | ×            |
| Um-Sheweach         | ×        |            | ×          |              |
| Turabeh             | ×        |            | ×          |              |
| Gelaa               | ×        |            | ×          |              |
| Surah               | ×        |            | ×          |              |
| Tewanes             | ×        |            | ×          |              |
| Subeat&Helwa        | ×        |            | ×          |              |
| Khenzery            | ×        |            | ×          |              |
| Bedreah             | ×        |            | ×          |              |
| AL-Derweza          | ×        |            | ×          |              |
| AL-Rumealah         | ×        |            | ×          |              |
| AL-Abrah            | ×        |            | ×          |              |
| AL-Salem            | ×        |            | ×          |              |
| AL-Buktayeb         |          |            |            |              |
| AL-DUKtayen         | ×        |            | ×          |              |

| Bahlah        | ×  | ×  |   |
|---------------|----|----|---|
| AL-Chenzi     | ×  | ×  |   |
| AL-Tmar       | ×  | ×  |   |
| AL-Nsar       | ×  | ×  |   |
| AL-Greeg      | ×  | ×  |   |
| AL-Wseta      | ×  | ×  |   |
| AL-Shreaba    | ×  | ×  |   |
| AL-Salam      | ×  | ×  |   |
| AL-Mhyat      | ×  | ×  |   |
| AL-kramsha    | ×  | ×  |   |
| AL-Athbah     | ×  | ×  |   |
| AL-Shnana     | ×  | ×  |   |
| Bet-Wafi      | ×  | ×  |   |
| Abu-shloog    | ×  | ×  |   |
| AL-Gmeag      | ×  | ×  |   |
| Abu-Wawi      | ×  | ×  |   |
| AL-Zrgan      | ×  | ×  |   |
| AL-Greab      | ×  | ×  |   |
| AL-Kheet      | ×  | ×  |   |
| AL-Mashab     | ×  | ×  |   |
| AL-Athemeah   | ×  | ×  |   |
| AL—Nasranyah  | ×  | ×  |   |
| AL-Mesrah     | ×  | ×  |   |
| Hmeyat        | ×  | ×  |   |
| Abu-Mahamar   | ×  | ×  |   |
| AL-Gttrah     | ×  | ×  |   |
| AL-Lessan     | ×  | ×  |   |
| ABO-Meleeh    | ×  | ×  |   |
| Menasfea      | ×  | ×  |   |
| Al-khewrea 1  | ×  | ×  |   |
| AL-Khewrea(2) | ×  | ×  |   |
| Hereer        | ×  | ×  |   |
| Total         | 80 | 75 | 5 |

 $Table\ (3\ \hbox{-}\ 13)\ Methods\ of\ Sanitation\ useing\ in\ the\ marshes\ of\ Basrah\ Governorate.$ 

|                     |                 | Meth          | ods of Sani | itation                  |        |
|---------------------|-----------------|---------------|-------------|--------------------------|--------|
| Name of village     | Septic<br>Tanks | Pit laterines | sewearge    | Dirct outside the houses | Others |
| AI-Shaganba         |                 |               |             | ×                        |        |
| AL-Harah            |                 |               |             | ×                        |        |
| AL- Sekhrecha       |                 |               |             | ×                        |        |
| Alhemean&suraifea   |                 |               |             | ×                        |        |
| Beat Eueth          |                 |               |             | ×                        |        |
| Kubebeah            |                 |               |             | ×                        |        |
| Rufea               |                 | ×             |             |                          |        |
| AL-Hedamea          |                 |               |             | ×                        |        |
| Gehenem             |                 |               |             | ×                        |        |
| AL-Seeb /Abu-Musaad |                 |               |             | ×                        |        |
| Ebad&Selman         |                 |               |             | ×                        |        |
| AL-Nekhelat         |                 |               |             | ×                        |        |
| Abo-Auaren          |                 |               |             | ×                        |        |
| AL-alweah           |                 |               | ×           |                          |        |
| Muzah               |                 |               |             | ×                        |        |
| Shelhat Kebashi     |                 |               |             | ×                        |        |
| Khesat              |                 | ×             |             |                          |        |
| Kheat               |                 |               |             | ×                        |        |
| Nehr Basha          |                 |               |             | ×                        |        |
| Shelhat Ugab        |                 |               |             | ×                        |        |
| Albo-helwea         |                 |               | ×           | ^                        |        |
| Albo-Gezlan         |                 |               | ^           | ×                        |        |
| AL-Nusaery          |                 |               |             | ×                        |        |
| AL-Sudan            |                 |               | ×           | ^                        |        |
| AL-Ebareh           |                 |               | <u> </u>    | ×                        |        |
| Chenaneh            |                 |               |             |                          |        |
| Gelal               |                 |               |             | ×                        |        |
| AlBO-Sulem          |                 |               |             | ×                        |        |
| Nahr Saleh          |                 |               |             |                          |        |
| Shuteat             |                 |               | +           | ×                        | +      |
| AL-Eli              |                 |               | +           | ×                        | 1      |
|                     |                 |               | +           | ×                        | +      |
| Hag saad<br>Weheed  |                 |               | +           | ×                        | +      |
| Shahein             |                 |               |             | ×                        | 1      |
|                     |                 |               | +           | ×                        | 1      |
| Geabneh             |                 | ×             |             |                          | 1      |
| Um-Sheweach         | ×               |               | ×           |                          | 1      |
| Turabeh             |                 |               | ×           |                          | 1      |
| Gelaa               |                 | ×             | ×           |                          | 1      |
| Surah               |                 | ×             |             |                          | 1      |
| Tewanes             |                 | ×             |             |                          | 1      |
| Subeat&Helwa        |                 | ×             |             |                          | 1      |
| Khenzery            |                 | ×             |             |                          | 1      |
| Bedreah             |                 | ×             | 1           |                          | 1      |
| AL-Derweza          | ×               |               | ×           |                          |        |

| AL-Rumealah   | × |    | ×  |    |  |
|---------------|---|----|----|----|--|
| AL-Abrah      |   |    | ×  | ×  |  |
| AL-Salem      | × |    | ×  |    |  |
| AL-Buktayeb   |   | ×  | ×  |    |  |
| Bahlah        |   | ×  | ×  |    |  |
| AL-Chenzi     | × | ×  | ×  |    |  |
| AL-Tmar       | × | ×  | ×  |    |  |
| AL-Nsar       | × |    | ×  |    |  |
| AL-Greeg      |   | ×  |    |    |  |
| AL-Wseta      |   | ×  |    | ×  |  |
| AL-Shreaba    |   | ×  | ×  |    |  |
| AL-Salam      |   |    |    | ×  |  |
| AL-Mhyat      |   | ×  |    |    |  |
| AL-kramsha    |   |    |    | ×  |  |
| AL-Athbah     |   |    |    | ×  |  |
| AL-Shnana     |   |    |    | ×  |  |
| Bet-Wafi      |   |    |    | ×  |  |
| Abu-shloog    |   |    |    | ×  |  |
| AL-Gmeag      |   | ×  |    |    |  |
| Abu-Wawi      |   |    |    | ×  |  |
| AL-Zrgan      |   |    |    | ×  |  |
| AL-Greab      |   | ×  |    |    |  |
| AL-Kheet      |   |    |    | ×  |  |
| AL-Mashab     |   | ×  |    |    |  |
| AL-Athemeah   |   | ×  |    |    |  |
| ALNasranyah   |   | ×  |    |    |  |
| AL-Mesrah     |   | ×  |    |    |  |
| Hmeyat        |   | ×  |    |    |  |
| Abu-Mahamar   |   | ×  |    |    |  |
| AL-Gttrah     |   |    |    | X  |  |
| AL-Lessan     |   | ×  |    |    |  |
| ABO-Meleeh    |   | ×  |    |    |  |
| Menasfea      |   |    |    | ×  |  |
| Al-khewrea 1  | × |    | ×  |    |  |
| AL-Khewrea(2) |   |    |    | ×  |  |
| Hereer        |   |    |    | ×  |  |
| Total         | 8 | 27 | 17 | 44 |  |

 $\begin{tabular}{ll} Table~(3-14)~No.~of~Primary~School~\&~No.~of~Pupils~\&~Teachers~in~Marshland~Villages~in~Basrah\\ Governorate. \end{tabular}$ 

| Name of village     |           |             |        |        |          |         | Distance to |
|---------------------|-----------|-------------|--------|--------|----------|---------|-------------|
| Name of vinage      | Available | Unavailable | No. of | No. of | No. of   | No. of  | the nearest |
|                     | Available | Chavanabic  | School | pupils | Teachers | Classes | school (KM) |
| AI-Shaganba         | ×         |             | 3      | 450    | 21       | 18      |             |
| AL-Harah            |           | ×           |        |        |          |         | 3           |
| AL- Sekhrecha       | ×         |             | 2      | 270    | 12       | 12      |             |
| Alhemean&suraifea   | ×         |             | 1      | 250    | 11       | 8       |             |
| Beat Eueth          | ×         |             | 1      | 110    | 8        | 6       |             |
| Kubebeah            | ×         |             | 1      | 220    | 8        | 6       |             |
| Rufea               |           | ×           |        |        |          |         | 3           |
| AL-Hedamea          | ×         |             | 1      | 150    | 6        | 6       |             |
| Gehenem             |           | ×           |        |        |          |         | 3           |
| AL-Seeb /Abu-Musaad | ×         |             | 1      | 250    | 5        | 9       |             |
| Ebad&Selman         | ×         |             | 1      | 200    | 4        | 6       |             |
| AL-Nekhelat         | ×         |             | 1      | 195    | 13       | 8       |             |
| Abo-Auaren          | ×         |             | 1      | 180    | 13       | 6       |             |
| AL-alweah           | ×         |             | 2      | 530    | 25       | 14      |             |
| Muzah               | ×         |             | 1      | 250    | 13       | 12      |             |
| Shelhat Kebashi     | ×         |             | 1      | 325    | 15       | 7       |             |
| Khesat              |           | ×           |        |        |          |         | 1           |
| Kheat               |           | ×           |        |        |          |         | 2           |
| Nehr Basha          | ×         |             | 1      | 700    | 23       | 10      |             |
| Shelhat Ugab        |           | ×           |        |        |          |         | 1           |
| Albo-helwea         |           | ×           |        |        |          |         | 1           |
| Albo-Gezlan         | ×         |             | 1      | 600    | 40       | 18      |             |
| AL-Nusaery          | ×         |             | 1      | 370    | 17       | 9       |             |
| AL-Sudan            | ×         |             | 2      | 930    | 37       | 12      |             |
| AL-Ebareh           | ×         |             | 1      | 410    | 15       | 9       |             |
| Chenaneh            | ×         |             | 1      | 320    | 15       | 8       |             |
| Gelal               | ×         |             | 1      | 250    | 22       | 8       |             |
| AlBO-Sulem          | ×         |             | 1      | 165    | 8        | 6       |             |
| Nahr Saleh          | ×         |             | 1      | 270    | 8        | 6       |             |
| Shuteat             |           | ×           |        |        |          |         | 2           |
| AL-Eli              | ×         |             | 1      | 340    | 18       | 9       |             |
| Hag saad            |           | ×           |        |        |          |         | 1           |
| Weheed              | ×         |             | 1      | 750    | 36       | 10      |             |
| Shahein             |           | ×           |        |        |          |         | 1           |
| Geabneh             | ×         |             | 1      | 180    | 7        | 6       |             |
| Um-Sheweach         | ×         |             | 3      | 1040   | 46       | 33      |             |
| Turabeh             | ×         |             | 1      | 230    | 12       | 6       |             |
| Gelaa               |           | ×           |        |        |          |         | 10          |
| Surah               | ×         |             | 1      | 450    | 8        | 12      |             |
| Tewanes             |           | ×           |        |        |          |         | 2.5         |
| Subeat&Helwa        | ×         |             | 1      | 250    | 4        | 4       |             |
| Khenzery            |           | ×           |        |        |          |         | 10          |
| Bedreah             |           | ×           |        |        |          |         | 8           |
| AL-Derweza          |           | ×           |        |        |          |         | 1           |
| AL-Rumealah         |           | ×           |        |        |          |         | 2           |

| AL-Abrah      | ×  |    | 1  | 100    | 4   | 6   |     |
|---------------|----|----|----|--------|-----|-----|-----|
| AL-Salem      |    | ×  |    |        |     |     | 2   |
| AL-Buktayeb   | ×  |    | 1  | 250    | 10  | 6   |     |
| Bahlah        | ×  |    | 3  | 2000   | 40  | 32  |     |
| AL-Chenzi     |    | ×  |    |        |     |     | 3.5 |
| AL-Tmar       | ×  |    | 2  | 430    | 30  | 15  |     |
| AL-Nsar       | ×  |    | 2  | 235    | 18  | 18  |     |
| AL-Greeg      | ×  |    | 1  | 40     | 6   | 6   |     |
| AL-Wseta      |    | ×  |    |        |     |     | 3   |
| AL-Shreaba    | ×  |    | 1  | 150    | 6   | 9   |     |
| AL-Salam      | ×  |    | 1  | 320    | 15  | 10  |     |
| AL-Mhyat      | ×  |    | 1  | 100    | 8   | 6   |     |
| AL-kramsha    | ×  |    | 1  | 120    | 9   | 8   |     |
| AL-Athbah     | ×  |    | 1  | 250    | 9   | 6   |     |
| AL-Shnana     | ×  |    | 1  | 250    | 8   | 6   |     |
| Bet-Wafi      | ×  |    | 2  | 600    | 20  | 16  |     |
| Abu-shloog    | ×  |    | 1  | 300    | 8   | 18  |     |
| AL-Gmeag      |    | ×  |    |        |     |     | 4   |
| Abu-Wawi      | ×  |    | 1  | 120    | 7   | 6   |     |
| AL-Zrgan      | ×  |    | 1  | 520    | 17  | 12  |     |
| AL-Greab      |    | ×  |    |        |     |     | 2   |
| AL-Kheet      | ×  |    | 2  | 620    | 17  | 14  |     |
| AL-Mashab     | ×  |    | 1  | 400    | 13  | 7   |     |
| AL-Athemeah   |    | ×  |    |        |     |     | 2   |
| ALNasranyah   | ×  |    | 1  | 175    | 9   | 6   |     |
| AL-Mesrah     | ×  |    | 1  | 190    | 6   | 6   |     |
| Hmeyat        |    | ×  |    |        |     |     | 3   |
| Abu-Mahamar   |    | ×  |    |        |     |     | 2   |
| AL-Gttrah     |    | ×  |    |        |     |     | 25  |
| AL-Lessan     |    | ×  |    |        |     |     | 1.5 |
| ABO-Meleeh    | ×  |    | 1  | 50     | 3   | 6   |     |
| Menasfea      |    | ×  |    |        |     |     | 17  |
| Al-khewrea 1  | ×  |    | 2  | 550    | 18  | 19  |     |
| AL-Khewrea(2) |    | ×  |    |        |     |     | 11  |
| Hereer        | ×  |    | 1  | 250    | 8   | 6   |     |
| Total         | 52 | 28 | 66 | 18,655 | 759 | 528 |     |

| Name of village     | M          | Iain Materia | al of Buildi | ng     | SchooL Status Now |            |      |  |
|---------------------|------------|--------------|--------------|--------|-------------------|------------|------|--|
| gv                  | Clay       | Bricks       | Reeds        | Others | Good              | Acceptable | Poor |  |
| AI-Shaganba         | $2 \times$ | ×            |              |        |                   |            | ×    |  |
| AL-Harah            |            |              |              |        |                   |            |      |  |
| AL- Sekhrecha       |            | 2×           |              |        |                   | ×          |      |  |
| Alhemean&suraifea   |            | ×            |              |        |                   | ×          |      |  |
| Beat Eueth          |            | ×            |              |        |                   | ×          |      |  |
| Kubebeah            |            | ×            |              |        |                   | ×          |      |  |
| Rufea               |            |              |              |        |                   |            |      |  |
| AL-Hedamea          |            | ×            |              |        |                   | ×          |      |  |
| Gehenem             |            |              |              |        |                   |            |      |  |
| AL-Seeb /Abu-Musaad |            | ×            |              |        |                   | ×          |      |  |
| Ebad&Selman         |            | ×            |              |        |                   | ×          |      |  |
| AL-Nekhelat         |            | ×            |              |        |                   | ×          |      |  |
| Abo-Auaren          |            | ×            |              |        |                   | ×          |      |  |
| AL-alweah           |            |              | 2×           |        |                   |            | ×    |  |
| Muzah               |            | ×            |              |        |                   | ×          |      |  |
| Shelhat Kebashi     |            | ×            |              |        |                   | ×          |      |  |
| Khesat              |            |              |              |        |                   |            |      |  |
| Kheat               |            |              |              |        |                   |            |      |  |
| Nehr Basha          |            | ×            |              |        |                   | ×          |      |  |
| Shelhat Ugab        |            |              |              |        |                   |            |      |  |
| Albo-helwea         |            |              |              |        |                   |            |      |  |
| Albo-Gezlan         |            | ×            |              |        | ×                 |            |      |  |
| AL-Nusaery          |            | ×            |              |        |                   | ×          |      |  |
| AL-Sudan            |            | 2×           |              |        |                   | ×          |      |  |
| AL-Ebareh           |            | ×            |              |        |                   | ×          |      |  |
| Chenaneh            |            | ×            |              |        |                   |            | ×    |  |
| Gelal               |            | ×            |              |        |                   |            | ×    |  |
| AlBO-Sulem          |            | ×            |              |        |                   | ×          |      |  |
| Nahr Saleh          |            | ×            |              |        |                   | ×          |      |  |
| Shuteat             |            |              |              |        |                   |            |      |  |
| AL-Eli              |            | ×            |              |        |                   |            | ×    |  |
| Hag saad            |            |              |              |        |                   |            |      |  |
| Weheed              |            | ×            |              |        |                   | ×          |      |  |
| Shahein             |            |              |              |        |                   | , ,        |      |  |
| Geabneh             |            | ×            |              |        |                   |            | ×    |  |
| Um-Sheweach         |            | 3×           |              |        | ×                 |            |      |  |
| Turabeh             |            | ×            |              |        | ×                 |            |      |  |
| Gelaa               |            |              | 1            |        |                   |            |      |  |
| Surah               |            | ×            |              |        | ×                 |            |      |  |
| Tewanes             |            |              | 1            |        |                   |            |      |  |
| Subeat&Helwa        |            |              | ×            |        |                   |            | ×    |  |
| Khenzery            |            |              |              |        |                   |            | ^    |  |
| Bedreah             |            |              |              |        |                   |            |      |  |
| Deul Call           |            |              | 1            |        |                   | I          |      |  |

| AL-Derweza    |   |    |    |        |    |    |    |
|---------------|---|----|----|--------|----|----|----|
| AL-Rumealah   |   |    |    |        |    |    |    |
| AL-Abrah      |   | ×  |    |        |    |    | ×  |
| AL-Salem      |   |    |    |        |    |    |    |
| AL-Buktayeb   |   | ×  |    |        | ×  |    |    |
| Bahlah        |   | 3× |    |        |    | ×  |    |
| AL-Chenzi     |   |    |    |        |    |    |    |
| AL-Tmar       |   | 2× |    |        | ×  |    |    |
| AL-Nsar       |   | 1× | 1× |        | ×1 |    | ×1 |
| AL-Greeg      |   |    | ×  |        |    |    | ×  |
| AL-Wseta      |   |    |    |        |    |    |    |
| AL-Shreaba    |   | ×  |    |        | ×  |    |    |
| AL-Salam      |   | ×  |    |        |    | ×  |    |
| AL-Mhyat      |   | ×  |    |        |    | ×  |    |
| AL-kramsha    |   | ×  |    |        |    | ×  |    |
| AL-Athbah     |   | ×  |    |        |    | ×  |    |
| AL-Shnana     |   | ×  |    |        |    | ×  |    |
| Bet-Wafi      |   | 2× |    |        |    | ×  |    |
| Abu-shloog    |   | ×  |    |        |    | ×  |    |
| AL-Gmeag      |   |    |    |        |    |    |    |
| Abu-Wawi      |   | ×  |    |        |    | ×  |    |
| AL-Zrgan      |   | ×  |    |        |    | ×  |    |
| AL-Greab      |   |    |    |        |    |    |    |
| AL-Kheet      |   | 2× |    |        |    | ×  |    |
| AL-Mashab     |   | ×  |    |        |    |    | ×  |
| AL-Athemeah   |   |    |    |        |    |    |    |
| ALNasranyah   |   | ×  |    |        |    | ×  |    |
| AL-Mesrah     |   | ×  |    |        |    |    | ×  |
| Hmeyat        |   |    |    |        |    |    |    |
| Abu-Mahamar   |   |    |    |        |    |    |    |
| AL-Gttrah     |   |    |    |        |    |    |    |
| AL-Lessan     |   |    |    |        |    |    |    |
| ABO-Meleeh    |   |    |    | Carvan |    |    | ×  |
| Menasfea      |   |    |    |        |    |    |    |
| Al-khewrea 1  |   | 2× |    |        |    | ×  |    |
| AL-Khewrea(2) |   |    |    |        |    |    |    |
| Hereer        |   | ×  |    |        |    | ×  |    |
| Total         | 2 | 58 | 5  | 1      | 11 | 39 | 16 |

Table (3 - 16) Drawbacks of Primary Schools in Basrah Govenorate.

| Name of village           | Very<br>far | Insufficient space                    | Insufficient<br>Furniture | Insufficient<br>Adminstrative<br>Staff | Insufficientno. | Problems<br>with<br>Buildings | Others           |
|---------------------------|-------------|---------------------------------------|---------------------------|--|-----------------|-------------------------------|------------------|
| AI-Shaganba               | 141         | ×                                     | ×                         | Stair                                  | ×               | ×                             | Others           |
| AL-Harah                  | ×           | ×                                     | ×                         |  | ×               | ^<br>×                        | Lack of servises |
| AL-Haran<br>AL- Sekhrecha | ^           | ×                                     | ×                         |  | ×               | ^<br>×                        | Lack of servises |
| Alhemean&suraifea         |             | ×                                     | ×                         |  | ×               | ^<br>×                        | Lack of servises |
| Beat Eueth                |             | ×                                     | ×                         |  | ×               | ^<br>×                        | Lack of servises |
| Kubebeah                  |             | ×                                     | ×                         |  | ×               | ^                             |                  |
| Rufea                     | ×           | ×                                     | ×                         |  | ×               |                               |                  |
| AL-Hedamea                | ^           | ^                                     | ^                         |  | ^               |                               | Lack of servises |
| Gehenem                   | ×           | ×                                     | ×                         |  | ×               | ×                             | Lack of servises |
| AL-Seeb /Abu-<br>Musaad   |             | ×                                     | ^                         |  | ×               | ^                             | Lack of servises |
| Ebad&Selman               |             | ×                                     |                           |  | ×               |                               |                  |
| AL-Nekhelat               |             | ×                                     | ×                         |  |                 |                               |                  |
| Abo-Auaren                |             | · · · · · · · · · · · · · · · · · · · | ×                         |  |                 | ×                             |                  |
| AL-alweah                 |             | ×                                     | ×                         |  | ×               | •                             | Lack of servises |
| Muzah                     |             |                                       |                           |  |                 |                               | Lack of servises |
| Shelhat Kebashi           |             | ×                                     | ×                         |  |                 |                               | Lack of servises |
| Khesat                    |             | ×                                     | ×                         |  | ×               |                               |                  |
| Kheat                     | ×           |                                       |                           |  |                 |                               |                  |
| Nehr Basha                |             | ×                                     | ×                         |  |                 | ×                             | Lack of servises |
| Shelhat Ugab              | ×           | ×                                     | ×                         |  |                 |                               | Lack of servises |
| Albo-helwea               |             |                                       |                           |  |                 |                               |                  |
| Albo-Gezlan               |             |                                       |                           |  |                 |                               | Lack of servises |
| AL-Nusaery                |             | ×                                     | ×                         |  |                 |                               | Lack of servises |
| AL-Sudan                  |             | ×                                     | ×                         |  | ×               |                               |                  |
| AL-Ebareh                 |             | ×                                     | ×                         |  | ×               |                               |                  |
| Chenaneh                  |             | ×                                     | ×                         |  | ×               | ×                             |                  |
| Gelal                     |             | ×                                     | ×                         |  | ×               | ×                             |                  |
| AlBO-Sulem                |             | ×                                     | ×                         |  | ×               |                               | Lack of servises |
| Nahr Saleh                |             | ×                                     | ×                         |  |                 |                               | Lack of servises |
| Shuteat                   | ×           | ×                                     | ×                         |  | ×               |                               |                  |
| AL-Eli                    |             |                                       | ×                         |  |                 |                               | Lack of servises |
| Hag saad                  |             |                                       |                           |  |                 |                               |                  |
| Weheed                    |             | ×                                     | ×                         |  |                 | ×                             |                  |
| Shahein                   |             | ×                                     | ×                         |  | ×               | ×                             |                  |
| Geabneh                   |             | ×                                     | ×                         |  | ×               |                               |                  |
| Um-Sheweach               |             | ×                                     | ×                         |  | ×               |                               |                  |
| Turabeh                   |             | ×                                     |                           |  | ×               |                               |                  |
| Gelaa                     | ×           |                                       |                           |  |                 |                               |                  |
| Surah                     |             | ×                                     | ×                         |  |                 |                               | Lack of servises |
| Tewanes                   | ×           |                                       |                           |  |                 |                               |                  |
| Subeat&Helwa              |             | ×                                     | ×                         |  | ×               | ×                             |                  |
| Khenzery                  | ×           |                                       |                           |  |                 |                               |                  |
| Bedreah                   | ×           |                                       |                           |  |                 |                               |                  |
| AL-Derweza                |             | ×                                     | ×                         |  |                 | ×                             |                  |
| AL-Rumealah               |             | ×                                     | ×                         |  |                 | ×                             |                  |
| AL-Abrah                  |             |                                       |                           |  | ×               | ×                             |                  |

| AL-Salem      |    | X  | ×  |   | ×  | ×  |                  |
|---------------|----|----|----|---|----|----|------------------|
| AL-Buktayeb   |    |    |    |   | ×  |    |                  |
| Bahlah        |    | ×  | ×  |   | ×  |    |                  |
| AL-Chenzi     | ×  | ×  | ×  |   |    |    |                  |
| AL-Tmar       |    | ×  | ×  |   | ×  |    |                  |
| AL-Nsar       |    | ×  | ×  |   | ×  | ×  | Lack of servises |
| AL-Greeg      |    |    | ×  |   | ×  | ×  | Lack of servises |
| AL-Wseta      | ×  |    |    | × |    |    |                  |
| AL-Shreaba    |    |    |    |   | ×  |    |                  |
| AL-Salam      |    |    | ×  |   |    |    |                  |
| AL-Mhyat      |    |    | ×  |   |    |    | Lack of servises |
| AL-kramsha    |    |    | ×  |   | ×  |    | Lack of servises |
| AL-Athbah     |    |    | ×  |   | ×  |    | Lack of servises |
| AL-Shnana     |    | ×  | ×  |   | ×  |    |                  |
| Bet-Wafi      |    | ×  | ×  |   | ×  |    |                  |
| Abu-shloog    |    |    | ×  |   | ×  | ×  | Lack of servises |
| AL-Gmeag      | ×  |    |    |   |    |    |                  |
| Abu-Wawi      |    |    | ×  |   |    |    | Lack of servises |
| AL-Zrgan      |    | ×  | ×  |   |    |    | Lack of servises |
| AL-Greab      |    |    | ×  |   | ×  |    |                  |
| AL-Kheet      |    |    | ×  |   | ×  |    | Lack of servises |
| AL-Mashab     |    | ×  | ×  |   | ×  | ×  |                  |
| AL-Athemeah   |    | ×  | ×  |   | ×  | ×  |                  |
| ALNasranyah   |    |    | ×  |   | ×  | ×  | Lack of servises |
| AL-Mesrah     |    | ×  | ×  |   | ×  | ×  |                  |
| Hmeyat        | ×  |    |    |   |    | ×  |                  |
| Abu-Mahamar   |    |    |    |   |    | ×  |                  |
| AL-Gttrah     | ×  |    |    |   |    |    |                  |
| AL-Lessan     |    |    |    |   |    | ×  |                  |
| ABO-Meleeh    |    |    |    |   |    | ×  |                  |
| Menasfea      | ×  |    |    |   |    |    |                  |
| Al-khewrea 1  |    |    |    |   |    |    |                  |
| AL-Khewrea(2) | ×  |    |    |   |    |    |                  |
| Hereer        |    |    |    |   |    |    |                  |
| Total         | 17 | 44 | 53 | 1 | 42 | 28 | 27               |

 $Table\ (3-17)\ Electricity\ Sources\ in\ Basrah\ Governorate\ Marshland\ \&\ its\ Frequency\ of\ Availabilty.$ 

|                           | National         | Duimata              | Comoral           |                | Eanguages Harring Day      |
|---------------------------|------------------|----------------------|-------------------|----------------|----------------------------|
| Name of village           | National<br>grid | Private<br>Generator | General generator | No Electricity | Ferquency Hours Per<br>Day |
| AT Charache               | Ĭ                |                      | generator         | No Electricity | · ·                        |
| AI-Shaganba               | ×                | ×                    |                   |                | 9                          |
| AL-Harah                  | ×                | ×                    |                   |                | 9                          |
| AL- Sekhrecha             | ×                | ×                    |                   |                | 5                          |
| Alhemean&suraifea         | ×                | ×                    |                   |                | 5                          |
| Beat Eueth                | ×                | ×                    |                   |                | 9                          |
| Kubebeah                  | ×                | ×                    |                   |                | 9                          |
| Rufea                     |                  | ×                    |                   | ×              |                            |
| AL-Hedamea                | ×                | ×                    |                   |                | 3                          |
| Gehenem                   | ×                | ×                    |                   |                | 9                          |
| AL-Seeb /Abu-Musaad       | ×                | ×                    |                   |                | 5                          |
| Ebad&Selman               | ×                | ×                    |                   |                | 5                          |
| AL-Nekhelat               | ×                | ×                    |                   |                | 5                          |
| Abo-Auaren                | ×                | ×                    |                   |                | 5                          |
| AL-alweah                 | ×                | ×                    |                   |                | 6                          |
| Muzah                     | ×                | ×                    |                   |                | 7                          |
| Shelhat Kebashi           | ×                | ×                    |                   |                | 7                          |
| Khesat                    | ×                | ×                    |                   |                | 5                          |
| Kheat                     | ×                | ×                    |                   |                | 10                         |
| Nehr Basha                | ×                | ×                    |                   |                | 12                         |
| Shelhat Ugab              | ×                | ×                    | ×                 |                | 8                          |
| Albo-helwea               | ×                | ×                    |                   |                | 9                          |
| Albo-Gezlan               | ×                | ×                    |                   |                | 9                          |
| AL-Nusaery                | ×                | ×                    |                   |                | 9                          |
| AL-Sudan                  | ×                | ×                    |                   |                | 9                          |
| AL-Ebareh                 | ×                | ×                    |                   |                | 9                          |
| Chenaneh                  | ×                | ×                    |                   |                | 9                          |
| Gelal                     | ×                | ×                    |                   |                | 9                          |
| AlBO-Sulem                | ×                | ×                    |                   |                | 6                          |
| Nahr Saleh                | ×                | ×                    |                   |                | 9                          |
| Shuteat                   | ×                | ×                    |                   |                | 6                          |
| AL-Eli                    | ×                | ×                    |                   |                | 9                          |
| Hag saad                  | ×                | ×                    |                   |                | 9                          |
| Weheed                    | ×                | ×                    |                   |                | 9                          |
| Shahein                   | ×                | ×                    |                   |                | 9                          |
| Geabneh                   | ×                | ×                    |                   |                | 9                          |
| Um-Sheweach               | ×                | ×                    |                   |                | 9                          |
| Turabeh                   | ×                | ×                    |                   |                | 8                          |
| Gelaa                     | X                |                      | 1                 |                | O                          |
| Surah                     | ×                | ×                    |                   | ×              | 8                          |
| Tewanes                   |                  |                      | -                 |                | 6                          |
| Subeat&Helwa              | ×                | ×                    | +                 |                | 8                          |
|                           | ×                | ×                    |                   |                | 0                          |
| Khenzery<br>Bedreah       |                  |                      |                   | ×              |                            |
| AL-Derweza                |                  | ×                    |                   | ×              | 8                          |
| AL-Derweza<br>AL-Rumealah | ×                | ×                    |                   |                | 8                          |
|                           | ×                | ×                    | -                 |                | ð                          |
| AL-Abrah                  |                  | ×                    |                   | ×              |                            |

| AL-Salem      | ×  | ×  |   |   | 8 |
|---------------|----|----|---|---|---|
| AL-Buktayeb   | ×  | ×  |   |   | 8 |
| Bahlah        | ×  |    |   |   | 8 |
| AL-Chenzi     | ×  | ×  |   |   | 8 |
| AL-Tmar       | ×  |    |   |   | 8 |
| AL-Nsar       | ×  | ×  |   |   | 6 |
| AL-Greeg      | ×  | ×  |   |   | 4 |
| AL-Wseta      | ×  | ×  |   |   | 6 |
| AL-Shreaba    | ×  | ×  |   |   | 6 |
| AL-Salam      | ×  | ×  |   |   | 9 |
| AL-Mhyat      | ×  | ×  |   |   | 9 |
| AL-kramsha    | ×  | ×  |   |   | 4 |
| AL-Athbah     | ×  | ×  |   |   | 3 |
| AL-Shnana     | ×  | ×  |   |   | 4 |
| Bet-Wafi      | ×  | ×  |   |   | 4 |
| Abu-shloog    | ×  | ×  |   |   | 3 |
| AL-Gmeag      | ×  | ×  |   |   | 3 |
| Abu-Wawi      | ×  | ×  |   |   | 3 |
| AL-Zrgan      | ×  | ×  |   |   | 3 |
| AL-Greab      | ×  | ×  |   |   | 4 |
| AL-Kheet      | ×  | ×  |   |   | 4 |
| AL-Mashab     | ×  | ×  |   |   | 4 |
| AL-Athemeah   | ×  | ×  |   |   | 4 |
| ALNasranyah   | ×  | ×  |   |   | 4 |
| AL-Mesrah     | ×  | ×  |   |   | 4 |
| Hmeyat        | ×  | ×  |   |   | 9 |
| Abu-Mahamar   | ×  | ×  |   |   | 4 |
| AL-Gttrah     |    | ×  |   | × |   |
| AL-Lessan     | ×  | ×  |   |   | 4 |
| ABO-Meleeh    | ×  | ×  |   |   | 4 |
| Menasfea      |    |    |   | × |   |
| Al-khewrea 1  | ×  |    |   |   | 9 |
| AL-Khewrea(2) |    | ×  |   | × |   |
| Hereer        | ×  |    |   |   | 8 |
| Total         | 72 | 74 | 1 | 8 |   |

Table (3 - 18) Availability of Health Centers in Villages & Distance to the nearest Health Center (KM) in Basrah governorate.

| Name of village     |     |    | Distance to the nearest<br>Health Center (KM) | How     | people acc | ess health centers |
|---------------------|-----|----|---|---------|------------|--------------------|
| D                   | Yes | No |   | Walking | Cars       | Boat ( mashahoof ) |
| AI-Shaganba         |     | ×  | 7   |         | ×          |                    |
| AL-Harah            |     | ×  | 7   |         | ×          |                    |
| AL- Sekhrecha       |     | ×  | 2   |         | ×          |                    |
| Alhemean&suraifea   |     | ×  | 1.5   | ×       | ×          |                    |
| Beat Eueth          |     | ×  | 8   |         | ×          |                    |
| Kubebeah            |     | ×  | 3   |         | ×          |                    |
| Rufea               |     | ×  | 3   |         | ×          |                    |
| AL-Hedamea          |     | ×  | 4   |         | ×          |                    |
| Gehenem             |     | ×  | 8   |         | ×          |                    |
| AL-Seeb /Abu-Musaad |     | ×  | 5   |         | ×          |                    |
| Ebad&Selman         | ×   |    |   | ×       | ×          |                    |
| AL-Nekhelat         |     | ×  | 2   |         | ×          |                    |
| Abo-Auaren          |     | ×  | 5   |         | ×          |                    |
| AL-alweah           | ×   |    |   | ×       |            |                    |
| Muzah               |     | ×  | 5   |         | ×          |                    |
| Shelhat Kebashi     |     | ×  | 4   |         | ×          |                    |
| Khesat              |     | ×  | 7   |         | ×          |                    |
| Kheat               |     | ×  | 3   |         | ×          |                    |
| Nehr Basha          | ×   |    |   | ×       |            |                    |
| Shelhat Ugab        |     | ×  | 1.5   | ×       | ×          |                    |
| Albo-helwea         |     | ×  | 5   |         | ×          |                    |
| Albo-Gezlan         |     | ×  | 2   |         | ×          |                    |
| AL-Nusaery          |     | ×  | 1   | ×       |            |                    |
| AL-Sudan            |     | ×  | 1   | ×       |            |                    |
| AL-Ebareh           |     | ×  | 1   | ×       |            |                    |
| Chenaneh            |     | ×  | 1   | ×       |            |                    |
| Gelal               | ×   |    |   | ×       |            |                    |
| AlBO-Sulem          |     | ×  | 6   | ×       |            |                    |
| Nahr Saleh          | ×   |    |   | ×       |            |                    |
| Shuteat             |     | ×  | 3   | ×       | ×          |                    |
| AL-Eli              |     | ×  | 1   | ×       |            |                    |
| Hag saad            |     | ×  | 1   | ×       | ×          |                    |
| Weheed              |     | ×  | 1   | ×       |            |                    |
| Shahein             |     | ×  | 1   | ×       |            |                    |
| Geabneh             | ×   |    |   | ×       |            |                    |
| Um-Sheweach         | ×   |    |   | ×       |            |                    |
| Turabeh             | ×   |    |   | ×       | ×          |                    |
| Gelaa               |     | ×  | 15  |         | ×          |                    |
| Surah               |     | ×  | 6   |         | ×          |                    |
| Tewanes             |     | ×  | 3.5   |         | ×          |                    |
| Subeat&Helwa        |     | ×  | 10  |         | ×          |                    |
| Khenzery            |     | ×  | 20  |         | ×          |                    |
| Bedreah             |     | ×  | 15  |         | ×          |                    |

| AL-Derweza    |    | ×  | 3   |   | × |   |
|---------------|----|----|-----|---|---|---|
| AL-Rumealah   |    | ×  | 5   |   | × |   |
| AL-Abrah      |    | ×  | 7   |   | × |   |
| AL-Salem      |    | ×  | 2   | × | × |   |
| AL-Buktayeb   |    | ×  | 2.5 |   | × |   |
| Bahlah        | ×  |    |     | × | × |   |
| AL-Chenzi     |    | ×  | 5   |   | × |   |
| AL-Tmar       |    | ×  | 5   |   | × |   |
| AL-Nsar       | ×  |    |     | × |   |   |
| AL-Greeg      |    | ×  | 5   |   | × |   |
| AL-Wseta      |    | ×  | 10  |   | × |   |
| AL-Shreaba    |    | ×  | 10  |   | × |   |
| AL-Salam      |    | ×  | 1   | × |   |   |
| AL-Mhyat      |    | ×  | 5   |   | × |   |
| AL-kramsha    |    | ×  | 6   |   | × |   |
| AL-Athbah     |    | ×  | 12  |   | × |   |
| AL-Shnana     |    | ×  | 2   |   | × |   |
| Bet-Wafi      |    | ×  | 9   |   | × |   |
| Abu-shloog    |    | ×  | 2   | × |   |   |
| AL-Gmeag      |    | ×  | 13  |   | × |   |
| Abu-Wawi      |    | ×  | 2   | × | × | × |
| AL-Zrgan      |    | ×  | 1   | × |   |   |
| AL-Greab      |    | ×  | 5   |   | × |   |
| AL-Kheet      |    | ×  | 7   |   | × |   |
| AL-Mashab     |    | ×  | 10  |   | × |   |
| AL-Athemeah   |    | ×  | 10  |   | × |   |
| ALNasranyah   |    | ×  | 7   |   | × |   |
| AL-Mesrah     |    | ×  | 7   |   | × |   |
| Hmeyat        |    | ×  | 8   |   | × |   |
| Abu-Mahamar   |    | ×  | 12  |   | × |   |
| AL-Gttrah     |    | ×  | 25  |   | × |   |
| AL-Lessan     |    | ×  | 5   |   | × |   |
| ABO-Meleeh    |    | ×  | 3   |   | × |   |
| Menasfea      |    | ×  | 25  |   | × |   |
| Al-khewrea 1  |    | ×  | 8   |   | × |   |
| AL-Khewrea(2) |    | ×  | 20  |   | × |   |
| Hereer        | ×  |    |     | × |   |   |
| Total         | 11 | 69 |     |   |   |   |

Table (3 - 19) Health Centers Status (Curing & Medical Staff) in Basrah governorate.

| Name of village     | C          | Cure         | Medical Staff                           |              |  |
|---------------------|------------|--------------|---|--------------|--|
|                     | Sufficient | Insufficient | Sufficient                              | Insufficient |  |
| AI-Shaganba         |            | ×            |   | ×            |  |
| AL-Harah            |            | ×            |   | ×            |  |
| AL- Sekhrecha       |            | ×            |   | ×            |  |
| Alhemean&suraifea   |            | ×            |   | ×            |  |
| Beat Eueth          |            | ×            |   | ×            |  |
| Kubebeah            |            | ×            |   | ×            |  |
| Rufea               |            | ×            |   | ×            |  |
| AL-Hedamea          |            | ×            |   | ×            |  |
| Gehenem             |            | ×            |   | ×            |  |
| AL-Seeb /Abu-Musaad |            | ×            |   | ×            |  |
| Ebad&Selman         |            | ×            |   | ×            |  |
| AL-Nekhelat         |            | ×            |   | ×            |  |
| Abo-Auaren          |            | ×            |   | ×            |  |
| AL-alweah           |            | ×            |   | ×            |  |
| Muzah               |            | ×            |   | ×            |  |
| Shelhat Kebashi     |            | ×            |   | X            |  |
| Khesat              |            | ×            |   | ×            |  |
| Kheat               |            | ×            |   | X            |  |
| Nehr Basha          |            | ×            |   | ×            |  |
| Shelhat Ugab        |            | ×            |   | ×            |  |
| Albo-helwea         |            | ×            | ×                                       | * *          |  |
| Albo-Gezlan         |            | ×            | ×                                       |              |  |
| AL-Nusaery          |            | ×            | ×                                       |              |  |
| AL-Sudan            |            | ×            |   | ×            |  |
| AL-Ebareh           |            | ×            |   | ×            |  |
| Chenaneh            |            | ×            |   | ×            |  |
| Gelal               |            | ×            |   | ×            |  |
| AlBO-Sulem          |            | ×            |   | ×            |  |
| Nahr Saleh          |            | ×            |   | ×            |  |
| Shuteat             |            | ×            |   | ×            |  |
| AL-Eli              |            | ×            | ×                                       |              |  |
| Hag saad            |            | ×            | ×                                       |              |  |
| Weheed              |            | ×            | ×                                       |              |  |
| Shahein             |            | ×            | ×                                       |              |  |
| Geabneh             |            | ×            |   | ×            |  |
| Um-Sheweach         | ×          | ,            |   | X            |  |
| Turabeh             |            | ×            |   | ×            |  |
| Gelaa               |            | ×            | ×                                       | • •          |  |
| Surah               |            | ×            | ×                                       |              |  |
| Tewanes             |            | ×            | ×                                       |              |  |
| Subeat&Helwa        |            | ×            | ×                                       |              |  |
| Khenzery            |            | ×            | ×                                       |              |  |
| Bedreah             |            | ×            | ×                                       |              |  |
| AL-Derweza          |            | ×            | • | X            |  |

| AL-Rumealah   |   | ×  |    | ×  |
|---------------|---|----|----|----|
| AL-Abrah      |   | ×  |    | ×  |
| AL-Salem      |   | ×  |    | ×  |
| AL-Buktayeb   |   | ×  |    | ×  |
| Bahlah        |   | ×  |    | ×  |
| AL-Chenzi     |   | ×  |    | ×  |
| AL-Tmar       |   | ×  |    | ×  |
| AL-Nsar       |   | ×  |    | ×  |
| AL-Greeg      |   | ×  | ×  |    |
| AL-Wseta      |   | ×  | ×  |    |
| AL-Shreaba    |   | ×  | ×  |    |
| AL-Salam      |   | ×  | ×  |    |
| AL-Mhyat      |   | ×  | ×  |    |
| AL-kramsha    |   | ×  | ×  |    |
| AL-Athbah     |   | ×  |    | ×  |
| AL-Shnana     |   | ×  |    | ×  |
| Bet-Wafi      |   | ×  |    | ×  |
| Abu-shloog    |   | ×  |    | ×  |
| AL-Gmeag      |   | ×  |    | ×  |
| Abu-Wawi      |   | ×  |    | ×  |
| AL-Zrgan      |   | ×  |    | ×  |
| AL-Greab      |   | ×  | ×  |    |
| AL-Kheet      |   | ×  | ×  |    |
| AL-Mashab     |   | ×  | ×  |    |
| AL-Athemeah   |   | ×  | ×  |    |
| ALNasranyah   |   | ×  | ×  |    |
| AL-Mesrah     |   | ×  | ×  |    |
| Hmeyat        |   | ×  | ×  |    |
| Abu-Mahamar   |   | ×  | ×  |    |
| AL-Gttrah     |   | ×  |    | ×  |
| AL-Lessan     |   | ×  |    | ×  |
| ABO-Meleeh    |   | ×  |    | X  |
| Menasfea      |   | ×  |    | X  |
| Al-khewrea 1  |   | ×  |    | X  |
| AL-Khewrea(2) |   | ×  |    | ×  |
| Hereer        |   | ×  |    | X  |
| Total         | 1 | 79 | 27 | 63 |

Table (3 - 20) Health Centers (Building Material & Condition) in Basrah governorate – 2007 (survey).

| Name of village     |                 |        |      | Status     |              |  |  |  |
|---------------------|-----------------|--------|------|------------|--------------|--|--|--|
| Name of vinage      | Material/Bricks | Others | Good | Acceptable | Unacceptable |  |  |  |
| AI-Shaganba         | ×               |        |      | ×          |              |  |  |  |
| AL-Harah            | ×               |        |      | ×          |              |  |  |  |
| AL- Sekhrecha       | ×               |        |      | ×          |              |  |  |  |
| Alhemean&suraifea   | ×               |        |      | ×          |              |  |  |  |
| Beat Eueth          | ×               |        |      | ×          |              |  |  |  |
| Kubebeah            | ×               |        |      | ×          |              |  |  |  |
| Rufea               | ×               |        |      | ×          |              |  |  |  |
| AL-Hedamea          | ×               |        |      | ×          |              |  |  |  |
| Gehenem             | ×               |        |      | ×          |              |  |  |  |
| AL-Seeb /Abu-Musaad | ×               |        |      | ×          |              |  |  |  |
| Ebad&Selman         | ×               |        |      | ×          |              |  |  |  |
| AL-Nekhelat         | ×               |        |      | ×          |              |  |  |  |
| Abo-Auaren          | ×               |        |      | ×          |              |  |  |  |
| AL-alweah           | ×               |        |      | ×          |              |  |  |  |
| Muzah               | ×               |        |      | ×          |              |  |  |  |
| Shelhat Kebashi     | ×               |        |      | ×          |              |  |  |  |
| Khesat              | ×               |        |      | ×          |              |  |  |  |
| Kheat               | ×               |        |      | ×          |              |  |  |  |
| Nehr Basha          | ×               |        |      | ×          |              |  |  |  |
| Shelhat Ugab        | ×               |        |      | ×          |              |  |  |  |
| Albo-helwea         | ×               |        |      | ×          |              |  |  |  |
| Albo-Gezlan         | ×               |        |      | ×          |              |  |  |  |
| AL-Nusaery          | ×               |        |      | ×          |              |  |  |  |
| AL-Sudan            | ×               |        |      | ×          |              |  |  |  |
| AL-Ebareh           | ×               |        |      | ×          |              |  |  |  |
| Chenaneh            | ×               |        |      | ×          |              |  |  |  |
| Gelal               | ×               |        |      | ×          |              |  |  |  |
| AlBO-Sulem          | ×               |        |      | ×          |              |  |  |  |
| Nahr Saleh          | ×               |        |      | ×          |              |  |  |  |
| Shuteat             | ×               |        |      | ×          |              |  |  |  |
| AL-Eli              | ×               |        |      | ×          |              |  |  |  |
| Hag saad            | ×               |        |      | ×          |              |  |  |  |
| Weheed              | ×               |        |      | ×          |              |  |  |  |
| Shahein             | ×               |        |      | ×          |              |  |  |  |
| Geabneh             | ×               |        |      |            |              |  |  |  |
| Um-Sheweach         | ×               |        | ×    |            |              |  |  |  |
| Turabeh             | ×               |        | ×    |            |              |  |  |  |
| Gelaa               | ×               |        |      | ×          |              |  |  |  |
| Surah               | ×               |        |      | ×          |              |  |  |  |
| Tewanes             | ×               |        |      | ×          |              |  |  |  |
| Subeat&Helwa        | ×               |        |      | ×          |              |  |  |  |
| Khenzery            | ×               |        |      | ×          |              |  |  |  |
| Bedreah             | ×               |        |      | ×          |              |  |  |  |

| AL-Derweza    | ×  |        |   | ×  |   |
|---------------|----|--------|---|----|---|
| AL-Rumealah   | ×  |        |   | ×  |   |
| AL-Abrah      | ×  |        |   | ×  |   |
| AL-Salem      | ×  |        |   | ×  |   |
| AL-Buktayeb   | ×  |        |   | ×  |   |
| Bahlah        | ×  |        |   | ×  |   |
| AL-Chenzi     | ×  |        |   | ×  |   |
| AL-Tmar       | ×  |        |   | ×  |   |
| AL-Nsar       | ×  |        |   | ×  |   |
| AL-Greeg      | ×  |        |   | ×  |   |
| AL-Wseta      | ×  |        |   | ×  |   |
| AL-Shreaba    | ×  |        |   | ×  |   |
| AL-Salam      | ×  |        |   | ×  |   |
| AL-Mhyat      | ×  |        |   | ×  |   |
| AL-kramsha    | ×  |        |   | ×  |   |
| AL-Athbah     | ×  |        |   |    | × |
| AL-Shnana     | ×  |        |   |    | × |
| Bet-Wafi      | ×  |        |   |    | × |
| Abu-shloog    | ×  |        |   |    | × |
| AL-Gmeag      | ×  |        |   |    | × |
| Abu-Wawi      | ×  |        |   |    | × |
| AL-Zrgan      | ×  |        |   |    | × |
| AL-Greab      | ×  |        |   | ×  |   |
| AL-Kheet      | ×  |        |   | ×  |   |
| AL-Mashab     | ×  |        |   | ×  |   |
| AL-Athemeah   | ×  |        |   | ×  |   |
| ALNasranyah   | ×  |        |   | ×  |   |
| AL-Mesrah     | ×  |        |   | ×  |   |
| Hmeyat        | ×  |        |   | ×  |   |
| Abu-Mahamar   | ×  |        |   | ×  |   |
| AL-Gttrah     | ×  |        |   | ×  |   |
| AL-Lessan     | ×  |        |   | ×  |   |
| ABO-Meleeh    | ×  |        |   | ×  |   |
| Menasfea      | ×  |        |   | ×  |   |
| Al-khewrea 1  |    | Carvan |   |    | × |
| AL-Khewrea(2) | ×  |        |   | ×  |   |
| Hereer        | ×  |        |   | ×  |   |
| Total         | 79 | 1      | 2 | 70 | 8 |

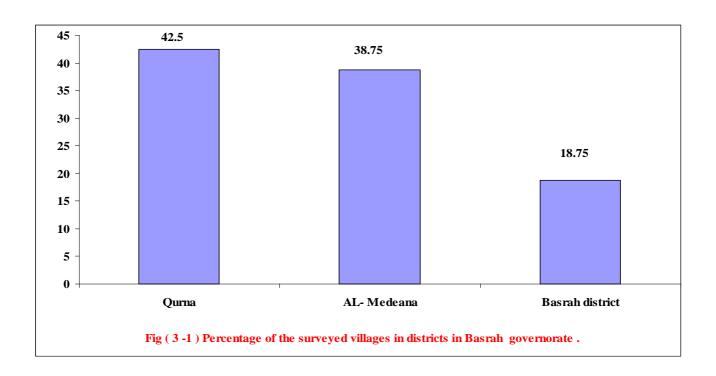
Table (3-21) Main Problems with the Health Centers in Basrah Marshlands.

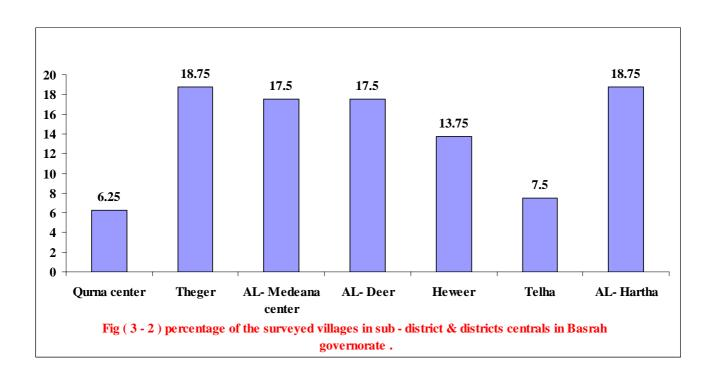
| Name of village     | Far<br>Center | Not always<br>Open | Unavailable of medical staff | Insufficient<br>Medicaton | Lack of<br>Specialists | Center<br>building | Others |
|---------------------|---------------|--------------------|------------------------------|---------------------------|------------------------|--------------------|--------|
| AI-Shaganba         | ×             | ×                  | ×                            | ×                         | ×                      |                    |        |
| AL-Harah            | ×             | ×                  | ×                            | ×                         | ×                      |                    |        |
| AL- Sekhrecha       |               | ×                  | ×                            | ×                         | ×                      |                    |        |
| Alhemean&suraifea   |               | ×                  | ×                            | ×                         | ×                      |                    |        |
| Beat Eueth          | ×             | ×                  | ×                            | ×                         | ×                      |                    |        |
| Kubebeah            | ×             | ×                  | ×                            | ×                         | ×                      |                    |        |
| Rufea               | ×             | ×                  | ×                            | ×                         | ×                      |                    |        |
| AL-Hedamea          |               | ×                  | ×                            | ×                         | ×                      |                    |        |
| Gehenem             | ×             | ×                  | ×                            | ×                         |                        |                    |        |
| AL-Seeb /Abu-Musaad | ×             | ×                  | ×                            | ×                         | ×                      |                    |        |
| Ebad&Selman         |               | ×                  | ×                            | ×                         | ×                      |                    |        |
| AL-Nekhelat         | ×             | ×                  | ×                            | ×                         | ×                      |                    |        |
| Abo-Auaren          | ×             | ×                  | ×                            | ×                         | ×                      |                    |        |
| AL-alweah           |               | ×                  | ×                            | ×                         | ×                      |                    |        |
| Muzah               |               |                    |                              | ×                         | ×                      |                    |        |
| Shelhat Kebashi     |               |                    |                              | ×                         | ×                      |                    |        |
| Khesat              | ×             | ×                  | ×                            | ×                         | ×                      |                    |        |
| Kheat               | ×             |                    |                              | ×                         | ×                      |                    |        |
| Nehr Basha          |               |                    | ×                            | ×                         | ×                      | ×                  |        |
| Shelhat Ugab        |               | ×                  | ×                            | ×                         | ×                      |                    |        |
| Albo-helwea         | ×             |                    | ×                            | ×                         | ×                      | ×                  |        |
| Albo-Gezlan         |               |                    | ×                            | ×                         | ×                      | ×                  |        |
| AL-Nusaery          |               |                    | ×                            | ×                         | ×                      | ×                  |        |
| AL-Sudan            |               | ×                  | ×                            | ×                         | ×                      |                    |        |
| AL-Ebareh           |               | ×                  | ×                            | ×                         | ×                      |                    |        |
| Chenaneh            |               | ×                  | ×                            | ×                         | ×                      |                    |        |
| Gelal               |               | ×                  | ×                            | ×                         | ×                      | ×                  |        |
| AlBO-Sulem          |               | ×                  | ×                            | ×                         | ×                      |                    |        |
| Nahr Saleh          |               | ×                  | ×                            | ×                         | ×                      |                    |        |
| Shuteat             | ×             | ×                  | ×                            | ×                         | ×                      |                    |        |
| AL-Eli              |               |                    |                              | ×                         | ×                      | ×                  |        |
| Hag saad            |               |                    |                              | ×                         | ×                      | ×                  |        |
| Weheed              |               |                    |                              | ×                         | ×                      | ×                  |        |
| Shahein             |               |                    |                              | ×                         | ×                      | ×                  |        |
| Geabneh             |               | ×                  | ×                            | ×                         | ×                      |                    |        |
| Um-Sheweach         |               |                    |                              |                           | ×                      | ×                  |        |
| Turabeh             |               |                    |                              | ×                         | ×                      |                    |        |
| Gelaa               | ×             |                    | ×                            | ×                         | ×                      | ×                  |        |
| Surah               | ×             |                    | .,                           | ×                         | ×                      | ×                  |        |
| Tewanes             | ×             |                    |                              | ×                         | ×                      | ×                  |        |
| Subeat&Helwa        | ×             |                    |                              | ×                         | ×                      | ×                  |        |
| Khenzery            | ×             |                    |                              | ×                         | ×                      | ×                  |        |
| Bedreah             | ×             |                    |                              | ×                         | ×                      | ×                  |        |
| AL-Derweza          |               |                    | ×                            | ×                         | ×                      | -                  |        |
| AL-Rumealah         | ×             |                    | ×                            | ×                         | ×                      |                    |        |
| AL-Abrah            | ×             |                    | ×                            | ×                         | ×                      | ×                  |        |
| AL-Salem            |               |                    |                              | ×                         | ×                      | ×                  |        |
| AL-Buktayeb         | ×             |                    |                              | ×                         | ×                      | ×                  |        |
| Bahlah              |               |                    |                              | ×                         | ×                      | ×                  |        |
| AL-Chenzi           | ×             |                    |                              | ×                         | ×                      | ×                  |        |

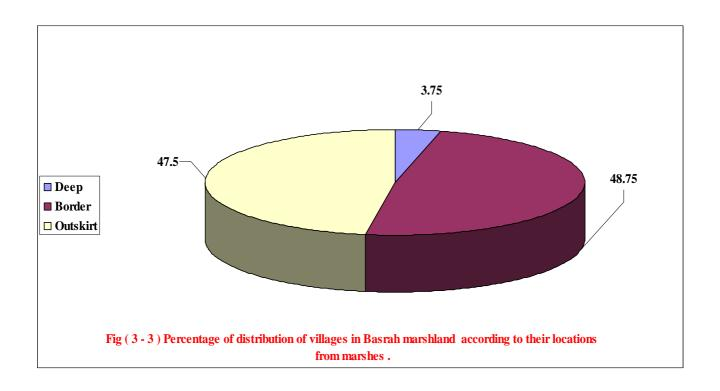
| AL-Tmar       | ×  |    |    | ×  | ×  | ×  |  |
|---------------|----|----|----|----|----|----|--|
| AL-Nsar       |    |    | ×  | ×  | ×  |    |  |
| AL-Greeg      | ×  | ×  | ×  | ×  | ×  | ×  |  |
| AL-Wseta      | ×  | ×  | ×  | ×  | ×  | ×  |  |
| AL-Shreaba    | ×  | ×  | ×  | ×  | ×  | ×  |  |
| AL-Salam      |    | ×  | ×  | ×  | ×  | ×  |  |
| AL-Mhyat      | ×  | ×  | ×  | ×  | ×  | ×  |  |
| AL-kramsha    |    | ×  | ×  | ×  | ×  | ×  |  |
| AL-Athbah     | ×  | ×  | ×  | ×  | ×  | ×  |  |
| AL-Shnana     | ×  | ×  | ×  |    | ×  | ×  |  |
| Bet-Wafi      | ×  | ×  | ×  | ×  | ×  | ×  |  |
| Abu-shloog    |    | ×  | ×  | ×  | ×  | ×  |  |
| AL-Gmeag      | ×  | ×  | ×  | ×  | ×  | ×  |  |
| Abu-Wawi      |    | ×  | ×  | ×  | ×  | ×  |  |
| AL-Zrgan      |    | ×  | ×  | ×  | ×  | ×  |  |
| AL-Greab      | ×  | ×  | ×  | ×  | ×  |    |  |
| AL-Kheet      | ×  | ×  | ×  | ×  | ×  |    |  |
| AL-Mashab     | ×  | ×  | ×  | ×  | ×  |    |  |
| AL-Athemeah   | ×  | ×  | ×  | ×  | ×  |    |  |
| ALNasranyah   | ×  | ×  | ×  | ×  | ×  |    |  |
| AL-Mesrah     | ×  | ×  | ×  | ×  | ×  |    |  |
| Hmeyat        | ×  | ×  | ×  | ×  | ×  |    |  |
| Abu-Mahamar   | ×  | ×  | ×  | ×  | ×  |    |  |
| AL-Gttrah     | ×  | ×  | ×  | ×  | ×  | ×  |  |
| AL-Lessan     | ×  | ×  | ×  | ×  | ×  |    |  |
| ABO-Meleeh    |    | ×  | ×  | ×  | ×  |    |  |
| Menasfea      | ×  | ×  | ×  | ×  | ×  |    |  |
| Al-khewrea 1  | ×  | ×  | ×  | ×  | ×  | ×  |  |
| AL-Khewrea(2) | ×  | ×  | ×  | ×  | ×  |    |  |
| Hereer        |    | ×  | ×  | ×  | ×  |    |  |
| Total         | 45 | 53 | 61 | 78 | 79 | 37 |  |

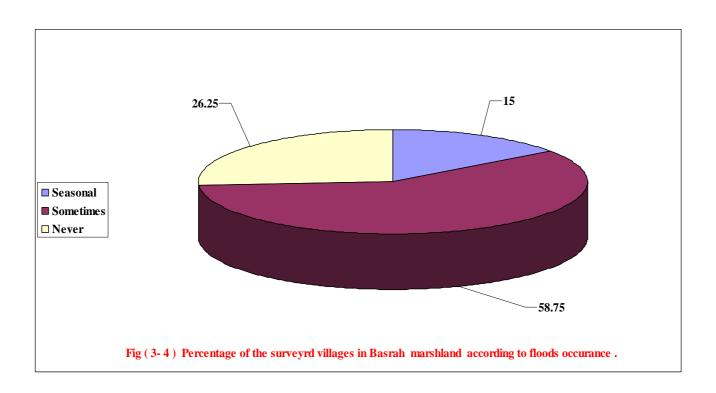
## 3. B - Figures

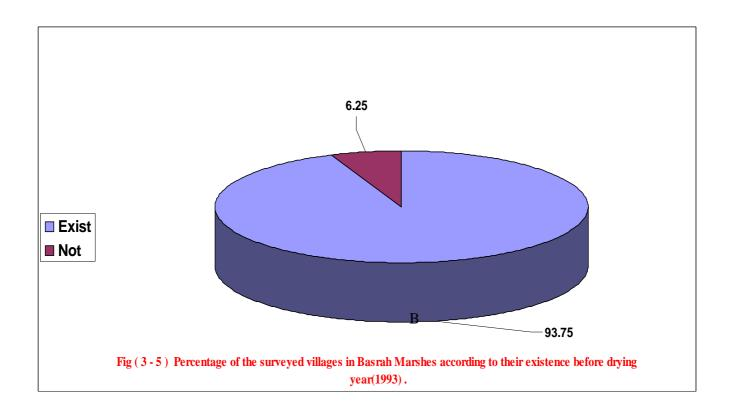
| 3 24  | Percentage of health centers according to their current status in Basrah marshland villages.  |
|-------|---|
| Fig.  | Content   |
| N65.  | Percentage of the surveyed marshland villages in Basrah marshland according to the health centers   |
| 3 -1  | Percentage of the surveyed marshland villages in districts in Basrahgovernorate.  |
| 3 -2  | Percentage of the surveyed villages in districts centerals and sub districts in Basrah governorate.   |
| 3 -3  | Percentage of distribution of villages in Basra governorate according to their locations from marshes.  |
| 3 -4  | Percentage of the surveyed villages in Basrah marshland according to Floods occurrence.   |
| 3 -5  | Percentage of the surveyed villages in Basrah marshland according to their existence before drying year (1993).   |
| 3 -6  | Percentage of main kinds of landmarks in marshland villages in Basrah governorate.  |
| 3 -7  | Percentage of kind of effects on marshland villages in Basrah governorate due to the policies of the previous regime.   |
| 3 -8  | Facts about marshland villages' population in Basrah governorate.   |
| 3 -9  | Percentage of the surveyed villages population according to their livelihood activities in Basra marshland  |
| 3 -10 | Percentage of annual agricultural production in Basrah surveyed marshland villages.   |
| 3 -11 | Numbers of livestock reared in Basrah surveyed marshland villages.  |
| 3 -12 | Percentage of the surveyed villages according to the drinking water sources in Basrah marshland.  |
| 3 -13 | Percentage of the surveyed villages according to washing &Agriculture water sources in Basrah marshland.  |
| 3 -14 | Percentage of the surveyed villages according to drinking water sufficiency in Basrah marshland.  |
| 3 -15 | Percentage of the surveyed villages according to drinking water quality in Basrah marshland.  |
| 3-16  | Percentage of the surveyed villages according to used methods of Sanitation in Basrah marshland.  |
| 3 -17 | Percentage of the surveyed villages according to availability of primary schools in Basrah marshland  |
| 3 -18 | Percentage of primary schools in the surveyed villages in Basrah marshland according to the kinds of materials used in their buildings.   |
| 3-19  | Percentage of primary schools according to their current status in Basrah surveyed marshland villages   |
| 3 -20 | Percentage of the surveyed marshland villages in Basrah governorate according to primary schools problems facing their inhabitants. (As indicated by the inhabitants themselves). |
| 3 -21 | Percentage of the surveyed marshland villages in Basrah marshland according to electricity sources.   |
| 3 -22 | Percentage of the surveyed marshland villages in Basra marshland according to availability of health centers.   |
| 3 -23 | Percentage of health centers in the Basrah marshland according to the kinds of materials used in their building.  |
|       | 200   |

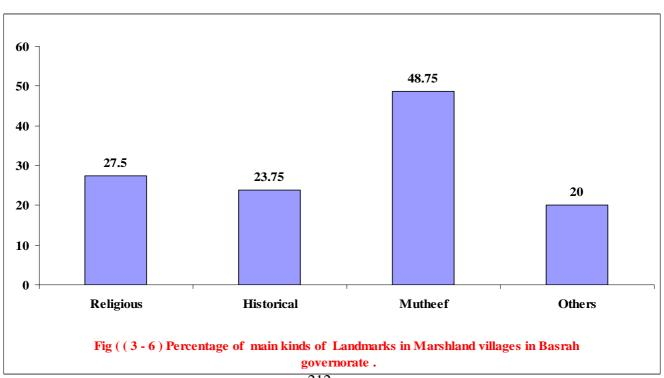


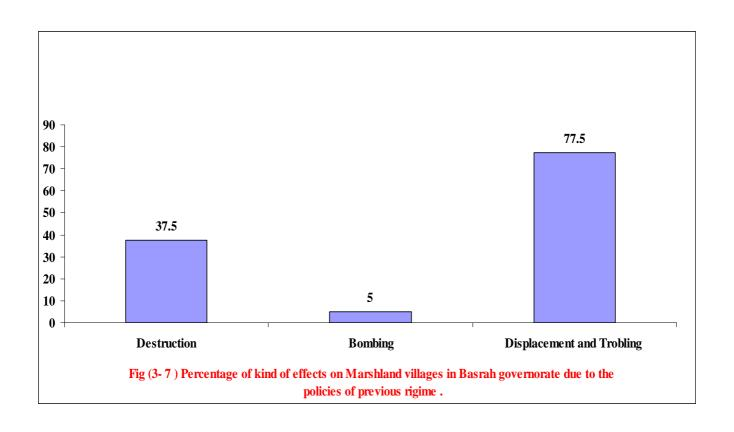


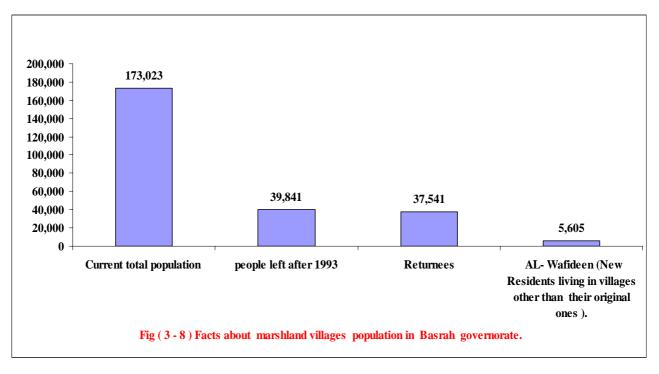


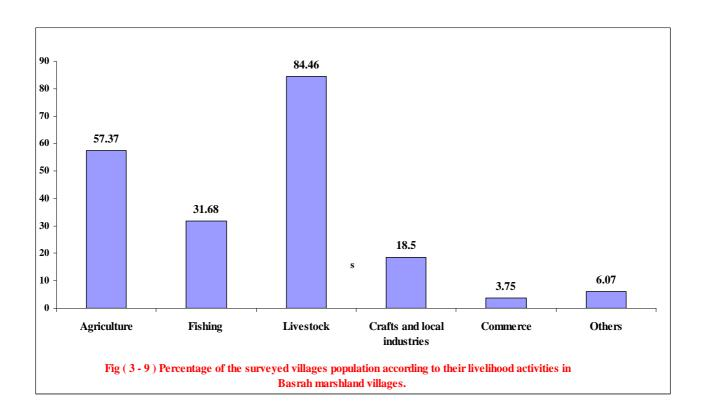


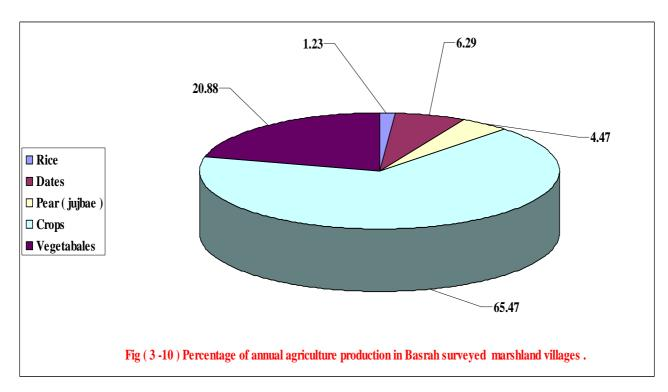


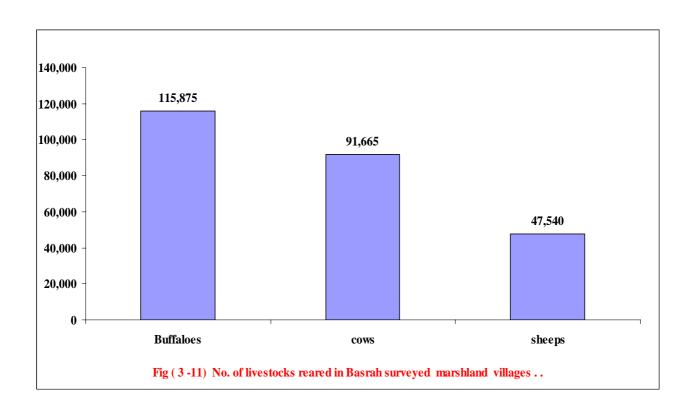


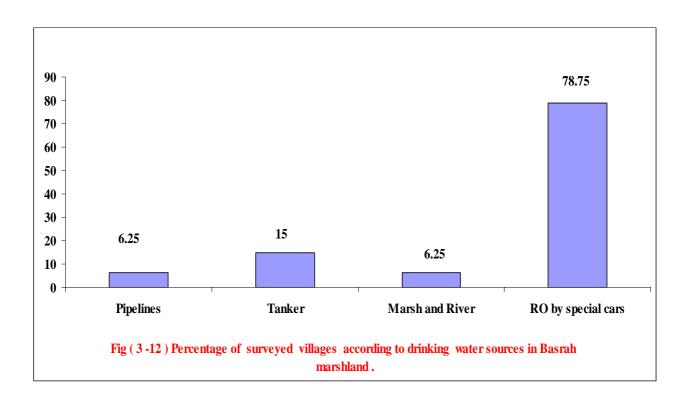


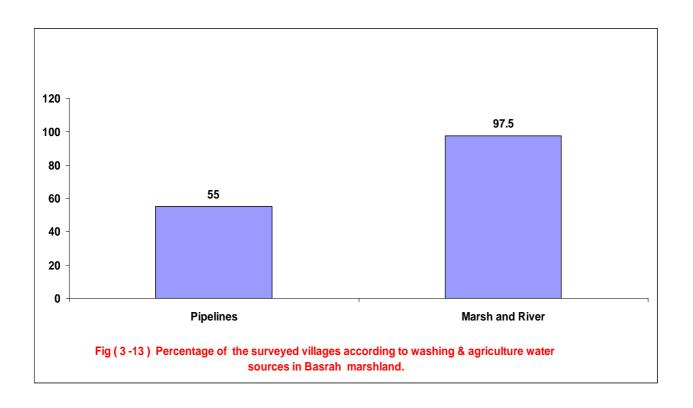


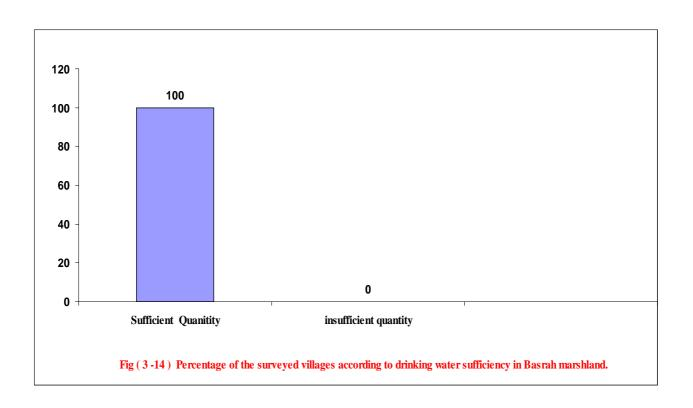


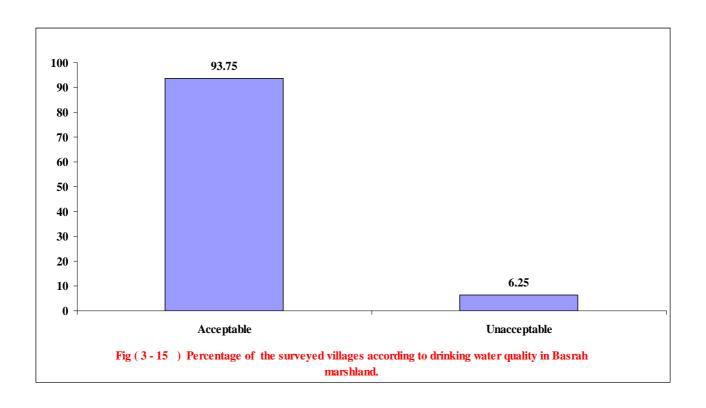


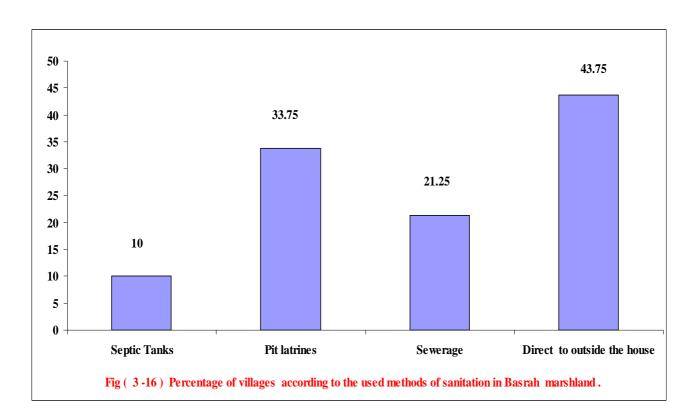


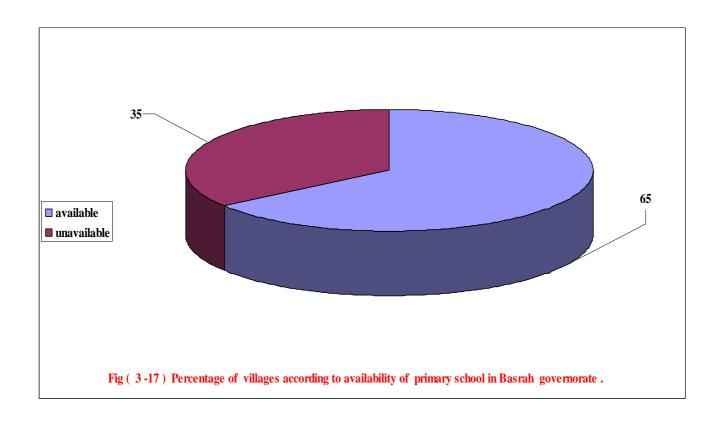


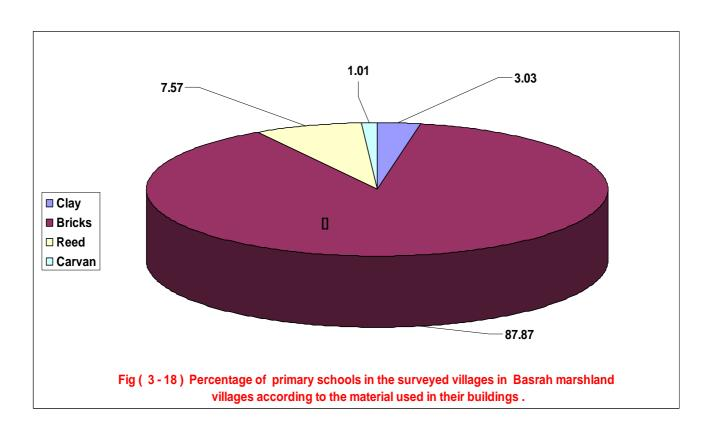


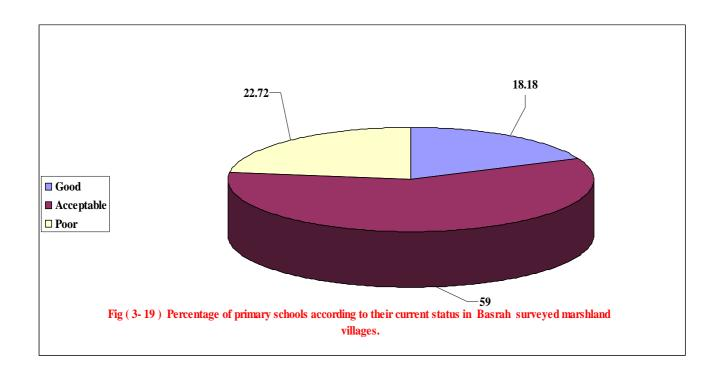


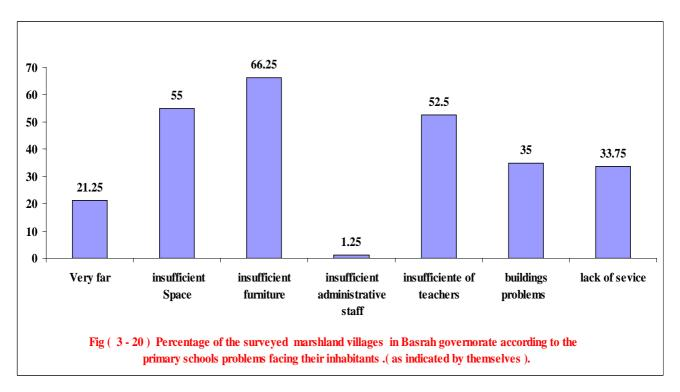


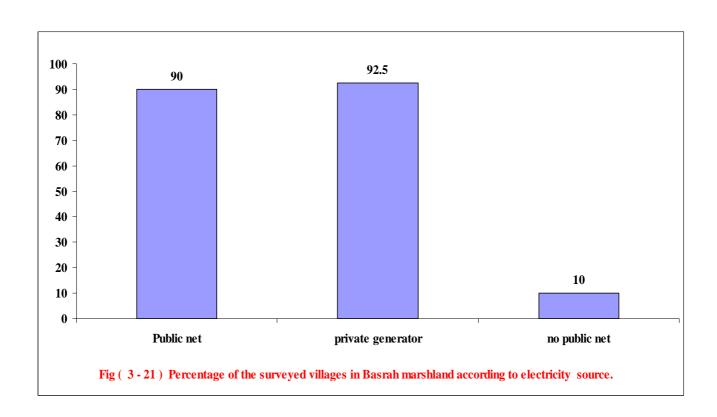


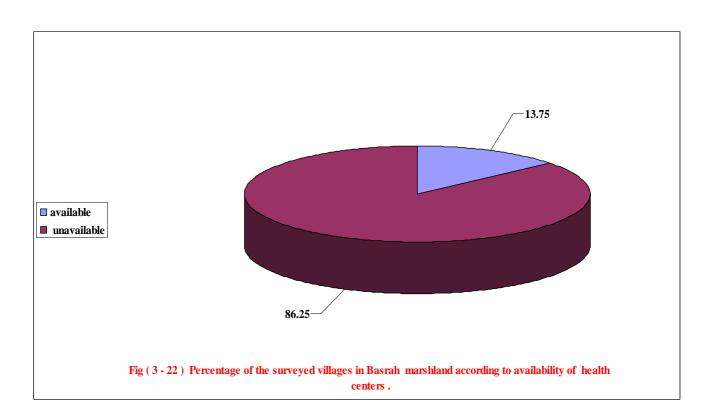


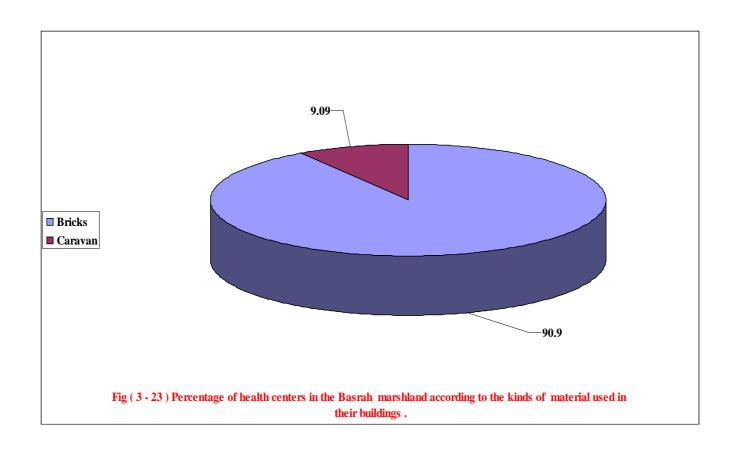


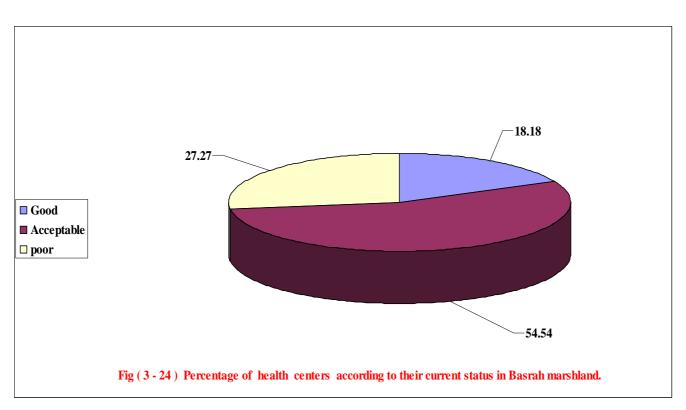


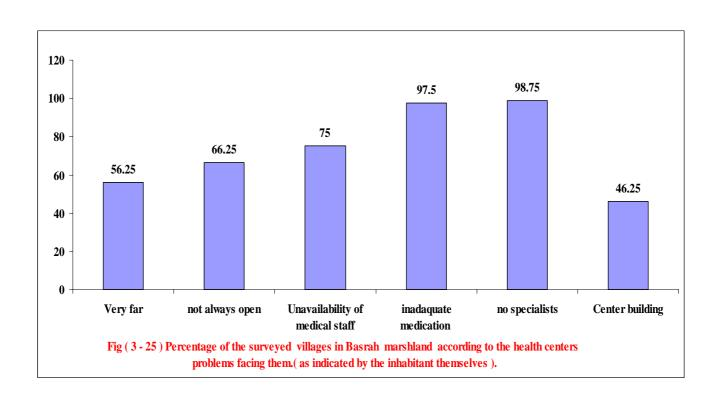




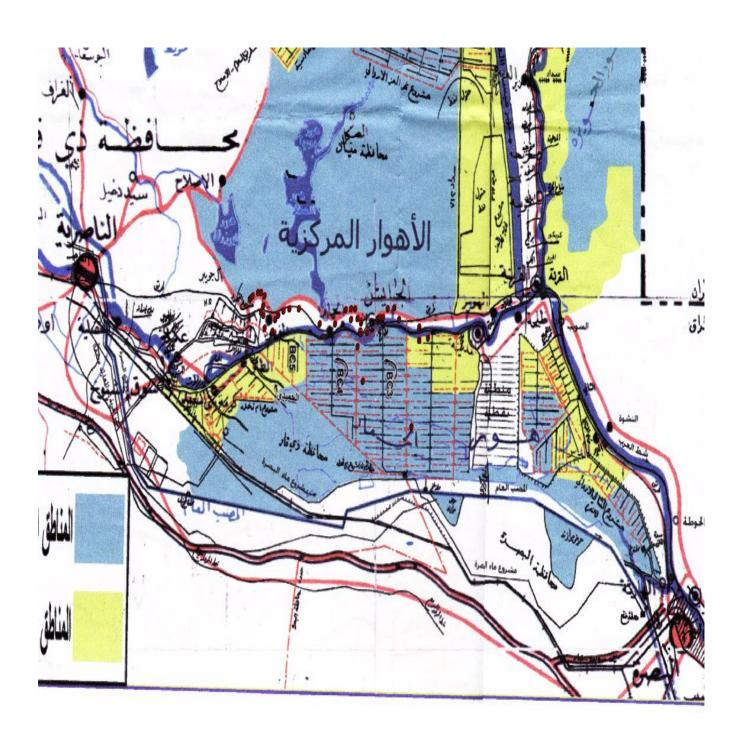






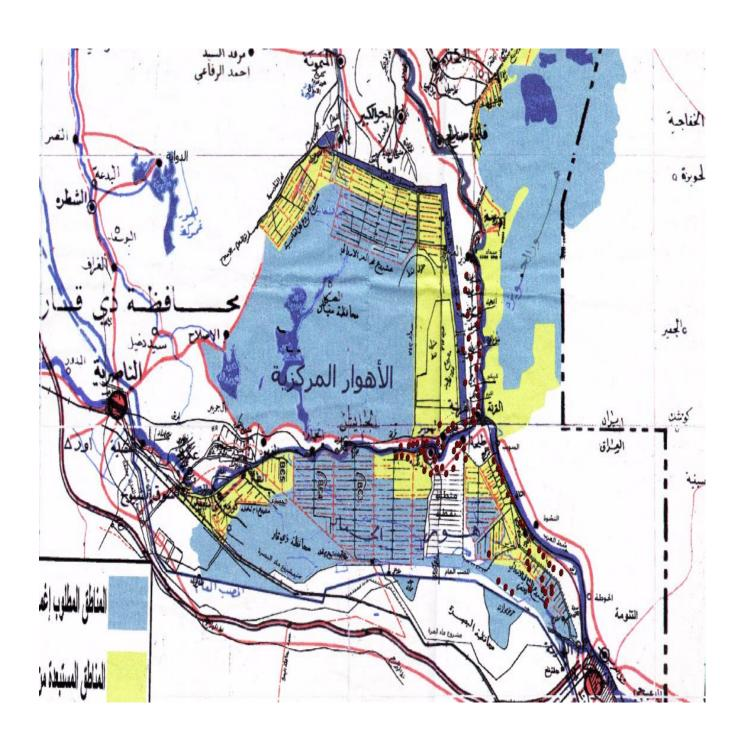


Annex (2)
Pictures of the surveyed marshland villages maps.



Picture of the surveyed marshland villages' map in Thi-Qar governorate.





Picture of the surveyed marshland villages' map in Basra governorate

Annex (3)
Basic Demographic and Socio-economic Survey in the Marshlands
Survey form

| For | m No.   |                 |                |              |           |         |            |
|-----|---|-----------------|----------------|--------------|-----------|---------|------------|
| Loc | ation   |                 |                |              |           |         |            |
| 1.  | Governorate Basra                             |                 | Missan         |              |           | Thi-Qar |            |
| 2.  | District                                      | (In Eng         | ılish)         |              | [In Arabi | (c)     |            |
| Sub | -District                                     |                 |                |              |           |         |            |
| 3.  | Code of village                               |                 |                |              |           |         |            |
| 4.  | Name of village                               |                 | (In En         | ıglish)      |           | (       | In Arabic) |
| 5.  | GPS Coordinates                               |                 | N (north)      |              |           | E (     | East)      |
| 6.  | Category of marshland villa                   | .ge             |                |              |           |         |            |
|     | On water villages                             |                 |                |              |           |         |            |
|     | On shore villages                             |                 |                |              |           |         |            |
|     | On land villages and o                        | utskirt of mar  | rshlands       |              |           |         |            |
| 7.  | Is the village liable to flood<br>Permanently | ing             |                |              |           |         |            |
|     | Seasonally                                    |                 |                |              |           |         |            |
|     | Occasionally                                  |                 |                |              |           |         |            |
|     | Never   |                 |                |              |           |         |            |
| 8.  | Was the village existed prior                 | r to 1993?      | [              | Yes          |           | No      |            |
| 9.  | What are the major landman                    | ks exist in the | e village (ind | licate the 1 | names)    |         |            |
|     | Religious                                     |                 |                |              |           |         |            |
|     | Historical                                    |                 |                |              |           |         |            |
|     | Modheef                                       |                 |                |              |           |         |            |
|     | Other (specify)                               |                 |                |              |           |         |            |
| 10. | What kinds of impacts did t                   | he village fac  | e during the   | previous 1   | regime?   |         |            |
|     | Destroyed                                     |                 |                |              |           |         |            |
|     | Bombed  |                 |                |              |           |         |            |
|     | Others (specify)                              |                 |                |              |           |         |            |
| Рор | ulation                                       |                 |                |              |           |         |            |

| <ul><li>11. Total number of houses (building)</li><li>12. Total number of Sarifas and K</li><li>13. Total number of households (factor)</li></ul> | ooghs                 |                    |                                    |                     |
|---|-----------------------|--------------------|------------------------------------|---------------------|
| 14. Total population  |                       |                    |                                    |                     |
| 15. Total number of people who marsh desiccation)   | had left the villa    | ge after 1993 (    | (the year of                       |                     |
| <ul><li>16. Total number of people who he the year (2006)</li><li>17. Total number of people who covillages.</li></ul>                            |                       |                    |                                    |                     |
| Activities for livelihood  18. Economic activities for the spercentage of population invol  |                       |                    | village (indicate a                | approximate         |
| Agriculture / farming   |                       |                    |                                    |                     |
| Fishing   |                       |                    |                                    |                     |
| Livestock   |                       |                    |                                    |                     |
| Commerce  |                       |                    |                                    |                     |
| Handicraft and local indu   | stries                |                    |                                    |                     |
| Others (specify)  |                       |                    |                                    |                     |
| 19. What are the kind of agricultur   | al/horticultural cr   | ops grown, cro     | pped area and the p                | roduction?          |
|   | ropped area<br>onums) | Annual Produ       | Ction Produc<br>(Ton/d             |                     |
| Rice  |                       |                    |                                    |                     |
| Date Palm   |                       |                    |                                    |                     |
| Others (specify)  |                       |                    |                                    |                     |
| 20. What is the main activity oth live stocks?  | er than farming,      | fishing and re     | aring                              |                     |
| Water sources, supply and sanitation 21. What are the water sources for   | drinking etc.         |                    |                                    |                     |
|   | Piped public supply   | Tanker             | Marsh/river /<br>drainage<br>canal | Others<br>(specify) |
| For drinking/cooking  |                       |                    |                                    |                     |
| For washing/ agriculture/<br>For livestock  |                       |                    |                                    |                     |
| 22. For mined vestor symples and ton  | lzar aupply what      | ic the reliability | (fraguanay) of au                  |                     |

22. For piped water supply and tanker supply, what is the reliability (frequency) of supply? (If not continuous write down the frequency).

|  | Piped public su    | pply             | Tanker     | •          |  |
|--|--------------------|------------------|------------|------------|--|
| Continuous supply  |                    |                  |            |            |  |
| number of times per week   |                    |                  |            |            |  |
| Others (please specify the frequency)  |                    |                  |            |            |  |
| 23. Is the quantity of water for drinking purp (less than 20L/day is not adequate)   | oses adequate?     | Yes              |            | No         |  |
| 24. Is the quality of water for drinking purpo<br>(any presence of color, turbidity, taste, odor   |                    | Yes              |            | No         |  |
| 25. If buying water from tankers etc., how much  | h does it cost to  | buy water?       | 1          | ID/Liters  |  |
| 26. What are the methods being used for sanitat  | tion               |                  |            |            |  |
| Septic tanks Pit 1   | atrines            |                  |            |            |  |
| Sewerage Dire  | ect to outside the | house (open chan | nels etc.) | )          |  |
| Others (specify)   |                    |                  |            |            |  |
| 27. What are the sanitation methods that villag of? Whether it is septic tank, pit latrines, see   |                    |                  |            |            |  |
| 28. Is there any primary schools in the village  1f, primary school is within the village 29. How many primary schools are there? 30. How many students attend the school? 31. How many teachers are there? 32. How many classrooms are there? 33. What is the main building material of the school mud  Bricks  Reeds  Concrete Other (specify) |                    | res              | No         |            |  |
| 34. What is the condition of school building (strange)  Good Acceptable  |                    | Poor             |            | Gifarrat   |  |
| 35. If no primary school is within the villag nearest primary school?  | ge, what is the    | distance to the  |            | kilometers |  |
| 36. How does students reach school (tick all app<br>Walking<br>Bicycles  | propriate)         |                  |            |            |  |

| Cars             |   |                |   |              |             |                   |
|------------------|---|----------------|---|--------------|-------------|-------------------|
|                  | transport                                     |                |   |              |             |                   |
| Boat o           | r Mashhoof                                    |                |   |              |             |                   |
|                  | are the problems/ sh<br>t appropriate boxes a |                |   |              | lucation of | children (check   |
| Schoo            | l is too far away (spe                        | cify)          |   |              |             |                   |
|                  | ough space in the scl                         |                |   |              |             |                   |
|                  | ough furniture (spec                          |                |   |              |             |                   |
|                  | cient number of teach                         |                |   |              |             |                   |
|                  | lified teaching staff a                       |                | tive staff (specify)                    |              |             |                   |
|                  |   |                |   | )            |             |                   |
|                  | m with the school bu                          | naing (specify | /)                                      |              |             |                   |
| Others           | (specify)                                     |                |   |              |             |                   |
| Nation<br>Privat | is the source of electral grid e generator    |                | Public generate  Not available viewply? | tor          |             |                   |
|                  | _   |                |   |              |             |                   |
| Numb             | er of hours per day                           |                | Others (s                               | specify)     |             |                   |
|                  | e any health centers is health center is av   | _              | Yes in the village pr                   | rovide, deta | ails of the | No nearest health |
| Name             | of the nearest heal                           | th center      |   |              |             |                   |
| Name             | of its village                                |                |   |              |             |                   |
| Dista            | nce to that village                           |                |   |              |             |                   |
| Walk             |   | he nearest he  | alth centre (tick                       | all that are | appropria   | te)               |
| Bicyc            | les   |                |   |              |             |                   |
| Cars             |   |                |   |              |             |                   |
| Public           | c transport                                   |                |   |              |             |                   |
| Boat             | or Mashhoof                                   |                |   |              |             |                   |
| 43. Numb         | er of medical staff                           |                |   | •            | perso       | ns                |

| 44. /   | 44. Availability of medicines   |  | Alway                        | ys available                            | There is shortage         |  |  |  |  |
|---------|---|--|------------------------------|---|---------------------------|--|--|--|--|
| 45. /   | 45. Availability of medical staff   |  | aff Alway                    | Always available There is shortage      |                           |  |  |  |  |
| 46. V   | What is   | the main building m  | naterial of the heal         | l of the health center?                 |                           |  |  |  |  |
|         | Mud Reeds Other (specify)   |  |                              | Bricks                                  |                           |  |  |  |  |
|         |   |  |                              | Concrete blocks                         |                           |  |  |  |  |
|         |   |  |                              |   |                           |  |  |  |  |
| 48. \   | Good<br>What ar   |  | cceptable tcomings currently | Poo | services by the villagers |  |  |  |  |
| H       | Health center is far away (specify)  Health center is not open often (specify)  Health staff is not always available (specify)  Shortage of medicines (specify)  Qualified medical staff is not available (specify)  Problems with the health center building (specify)  Others (specify) |  |                              |   |                           |  |  |  |  |
| Perso   | r observa<br>mnel<br>ucted:   | tions <u>Name</u>  |                              | Affiliation                             |                           |  |  |  |  |
| _       |   | <b>IOO! MAI</b><br>May 2007 07:41  |                              |   |                           |  |  |  |  |
| From:   | om: . Ali Al-Lami" <aaza59@yahoo.com></aaza59@yahoo.com>  |  |                              |   |                           |  |  |  |  |
| ubject: | ject: Fwd: Take alook   |  |                              |   |                           |  |  |  |  |
| To:     | hassa   | n" <nouri_ali20< td=""><td>000@yahoo.co</td><td>om&gt;</td><td></td><td></td></nouri_ali20<> | 000@yahoo.co                 | om>                                     |                           |  |  |  |  |
| CC:     | abander" <shabander_arch@yahoo.com>, "Haitham Obaitham_obaid@yahoo.com&gt;, "intidhar_flih@yahoo.com&gt;, "Ku</shabander_arch@yahoo.com>  |  |                              |   |                           |  |  |  |  |

# Many Thanks Dear Sir Mr. Ali

Dear Dr. Talib Greetings

please informed that now you have both the socio-economic and the solid waste forms were approved by MoMPW

regards

ali allami

## *ali hassan <nouri\_ali2000@yahoo.com>* wrote:

. Ali Al-Lami< god bless you.

Greetings

I went through the Form in its final form. It is very well done and accepted. I can give my final approval on that. Thamks, with my best regards.

Ali Nouri

## "Dr. Ali Al-Lami" <aaza59@yahoo.com> wrote:

Dear Mr. Ali

Greetings

kindly revised the attach forms after taking in consideration your comments we need your approving

regards

ali allami

## Annex (4)

### **Task Facilitation**



Ministry of Higher Education and Scientific Research

## University of Thi- Oar

Bureau of University President



حمهورية الغراق وزارة التعليم العالى والبحث العلمي

Ref.

Date: / /

Merc: V/30/1-17/ التاريخ: ١١٣١٧->٦٠

الى / مجلس محافظة البصرة / السيد رنيس المجلس المحترم مجلس محافظة ميسان / السيد رئيس المجلس المحترم مجلس محافظة ذي قار / السيد رئيس المجلس المحترم

#### م/ تسهيل مهمة

تحية طيبة:

يروم مركز ابحاث الاهوار في جامعتنا القيام بتنفيذ دراسة مسح النفايات الصلبة المنزلية والصناعية والتجارية والطبية في عدد من الوحدات الادارية لمحافظات جنوب العراق وكما يلى:

ج. ناحية الدير ١٠٠ قضاء الزبير

 محافظة البصرة: أ. مركز محافظة البصرة. ٢. محافظة ذي قار: أ. الناصرية

ج. ناحية النصر ب. قضاء سوق الشيوخ ج. ناحية الميمونه ب. قضاء قلعة صالح

٣. محافظة ميسان: أ. العمارة

الغرض من هذه الدراسة بناء قاعدة معلومات تعتمد المسح الميداني والدقة العلّمية يمكن الاستفادّة منها من قبل الوزارات ذات العلاقة والجهات الحكومية والمنظمات الدولية والمحلية والجامعات ومراكز البحوث العاملة في مجال البينة ، وكذلك لتعميم النتائج التي يتم التوصل اليها على باقي الوحدات الادارية في المحافظات الثلاث بغية تطوير الخدمات في هذه المحافظات راجين

اولا : تفضلكم بايداء المساعدة وتسهيل مهمة فرق المسح الميداني التي ستقوم بالعمل في المناطق المشمولة بالدراسة من خلال الايعاز الى المجالس البلدية والوحدات الادارية المشمولة بالدراسة التابعة لمحافظتكم بالتعاون مع هذه الفرق بالامور التالية:

١- تقديم اية معلومات يمكن ان تساهم في تكوين صورة عن اسلوب جمع وطرح والتخلص من النفايات الصلبة المتولد من المنازل والمصاتع والانشطة التجارية في الاقضية والنوحي المشمولة بالدراسة .

٢- تعيين اشخاص مرافقين لفرق العمل اثناء المسح الميداني ان تطلب ذلك .

٣. تقديم الحماية الامنية لفرق العمل.

ثانيا : تفضلكم بالايعاز الى الدوائر ذات العلاقة بادارة النفايات الصلبة في محافظتكم وخصوصا دوائر البلدية و مديرية بينة المحافظة ومديرية التخطيط العمراني) بتقديم اية تسهيلات تحتاجها الفرق العاملة في المشروع المشار اليه والمعلومات التي تساهم في اخراج الدراسة على اكبر قدر من الدقة العلمية والموضوعية .

التفضل بالاطلاع . شاكرين تعاوتكم معنا لما فيه خدمة بلدنا . مع فائق الاحترام والتقدير

أ.د على اسماعيل عب رئيس جامعة ذي قار

رئاسة جامعة ذي قار (الصادرة) العدد التاريخ ا ا

العراق - ذي قرار - الناصرية - قرب ما عب الادارة المحلية ... هاتف / ١٤٢٠ ٢٤٣٠٠٠٠

Iraq - Thi -Qar - Nassiriyh Tel:042 243598 Mob:07801091980 E-mail: university of thi gar@yahoo.com

#### Republic of Iraq

Ministry of Higher Education and Scientific Research

# University of Thi- Qar

Bureau of University President



جمهورية العراق وزارة التعليم العالى والبحث العلمى مكتب رئيس الجامعة

Rof

Date: / /

459410514 M ري الناريح: ١٦ / ١٥ لدے

الى / محافظة البصرة / مكتب السيد المحافظ المحترم محافظة ميسان / مكتب السيد المحافظ المحترم محافظة ذى قار / مكتب السيد المحافظ المحترم

م/ تسهيل مهمة

### تحية طيبة

يروم مركز ابحاث الاهوار في جامعتنا القيام بتنفيذ دراسة الاحوال الاجتماعية ، الاقتصادية والديمو غرافية في مناطق الاهوار لمحافظات جنوب العراق ( بصرة ، ذي قار ، ميسان ) الغرض من هذه الدراسة بناء قاعدة معلومات تعتمد الموضوعية والدقة العلمية يمكن الاستفادة منها من قبل الجهات الحكومية والمنظمات الدولية والمحلية والجامعات ومراكز البحوث العاملة في مجال الاهوار ، بغية تطوير البيئتين الاجتماعية والطبيعية في هذه المناطق راجين تفضلكم بابداء المساعدة وتسهيل مهمة فرق المسح الميداني التي ستقوم بالعمل في المناطق المشمولة بالدراسة من خلال: -

اولا / تفضَّكم بالايعار الى المجالس البلدية والوحدات الادارية التي تقع ضمنها مناطق الاهوار التابعة لمحافظتكم بالتعاون مع هذه الفرق بالامور التالية:

١٠ تقديم اية معلومات يمكن ان تساهم في تكوين صورة عن القرى والمستوطنات التي تقع في الاقضية والنواحي.

٢- المساعدة في تحديد قرى اعماق الأهوار وقرى ضفاف الاهوار. ٣ - تعيين اشخاص مرافقين لفرق العمل اثناء تجوالهم الميداني .

ئ - تقديم الحماية الامنية لفرق العمل.

تانياً / تفضلكم بالايعاز الى الدوائر ذات العلاقة بالاهوار في محافظتكم والتي نتوقع انها تشمل ( مديرية البلديات والاشتغال ، مديرية بينة المحافظة ، مديرية زراعة المحافظة ، مركز انعاش الاهوار ، مكتب المهجرين والمهاجرين ، مديرية التخطيط العمراني) بتقديم اية تسهيلات تحتاجها الفرق العاملة في المشروع المشار اليه يمكن ان تساهم في اخراج الدراسة على اكبر قدر من الدقة العلمية والموضوعية

للتفضل بالاطلاع . شاكرين تعاونكم معنا لما فيه خدمة بلدنا . مع فائق الاحترام والتقدير

2 mg أ.د على اسماعيل عبيد رئيس جامعة ذي قار

خة منه الي

كناب السيد رئيس الجامعة المحترم ... للتفضل بالإطلاع مع التقدير . مكتب السيد مساعد رئيس الجامعة للشؤون العلمية المحترم ... للنفضل بالإطلاع مع التقدير . مكتب السيد مساعد رئيس الجامعة للشؤون الادارية المحترم ... للتفضل بالإطلاع مع التقدير . مركز إبحاث الإهوار / كتابكم ذي العدد ٧/٤٥/١٠ في ٢٠٠٧/٢٢٢ للمتابعة مع التقدير .

الدافة الخاصة

الصادرة.

هاتف / ۹۸ ۲٤٣٥٩٨ ۲٤٠ العسراق - ذي قسار - الناصيرية - قرب ملعب الادارة المحلية

Iraq - Thi -Qar - Nassiriyh Tel:042 243598 Mob:07801091980 E-mail: university\_of\_thi\_qar@yahoo.com

Annex (5)
Some photoes for data collection & Documentation in missan and Thi – Qar Governorate.



Reconaisance tour in some villages of AL- Salam sub-district in Missan Governorate with the director of AL-Salam sub- district.




Data collection and documentation with the sheik of and some social faces in mufseel village in AL-Salam sub – district / Missan Governorate.



Data collection and documentation with the same farmers from and a member of the city council of AL-Fehadyea village in AL-Maimuna district / Missan Governorate



Data collection and documentation with the some person from and a member of the city Council of Gendaleh village in AL-Maimuna district / Missan Governorate



Data collection and documentation in ALKahumes in AL-Salam sub district/ missan Governorate.



Data collection and documentation AL- Emayrah in Alfihood sub- district / Thi-Qar Governorate



Data collection and documentation Beet Naser Allah village AL-Kheir sub district/Missan Governorate



Data collection and documentation in Saed Serut village in AL-Majer district / Missan Governorate.



The team arriving Baweah village in Al- hammar sub district / Thi - Qar Governorate.



After data collection in Saed Serut village in AL-Majer district / Missan Governorate



After data collection and documentation in Furegat/Kaabi village in al AL- Majar district/ Missan Governorate.



After data collection and documentation in Abu-Ageil village in al AL- Majar district/ Missan Governorate.



The team arriving Baweah village in AL-Uzeir sub district in Qal" at Salih district / Missan Governorate.



After data collection and documentation in Al- Serhat village in Al- Chibayis district/ Thi-Qar Governorate.